FIG; ROME; 2012

 $\mathcal{H}ISTORY\ WORKSHOP$ $\mathcal{M}AY\ 4^{T\mathcal{H}},\ 2012$


Fondazione dei Geometri Italiani

THE ROMAN WORLD SURVEY BEFORE, AFTER AND ITS LEGACY

- THE FIRST MENTION OF A ROMAN WORLD SURVEY OCCURS SOME 400 YEARS AFTER THE PURPORTED EVENT. A SINGLE TEXT WRITTEN WE THINK BY JULIUS HONORIUS THE ORATOR, DESCRIBES HOW JULIUS CAESAR INSTIGATED SUCH A SURVEY. BUT HERE WE SHOULD BE VERY CLEAR IN OUR TERMINOLOGY. THIS IS A GEOGRAPHICAL SURVEY AND NOT A SURVEY CENSUS, WHICH OCCURRED ALL TOO FREQUENTLY IN THE ROMAN PERIOD IN ORDER TO ASSESS TAX REVENUES.
- BUT THIS GEOGRAPHICAL SURVEY AS DESCRIBED IS HIGHLY CONTENTIOUS. THERE ARE NO CONTEMPORANEOUS TEXTS OR EVEN HINTS BY ROMAN AUTHORS THAT THIS UNDERTAKING WAS CARRIED OUT.
- THUS WE MUST LOOK TO OTHER METHODS OF RESEARCH TO OBTAIN A CLEARER PICTURE OF THE SITUATION IN 50BC.

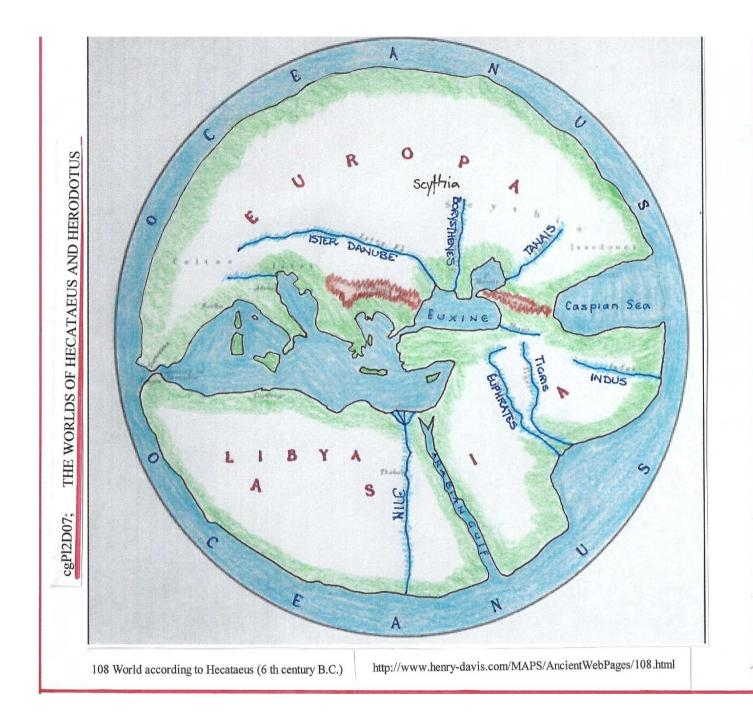
BEFORE; CARTOGRAPHIC AND GEOGRAPHICAL KNOWLEDGE PRE 54BCE

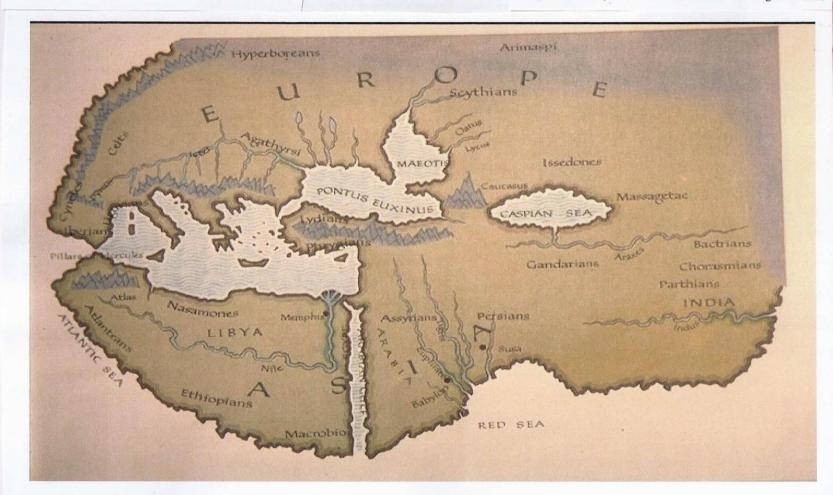
- IF A SURVEY ON THE SCALE INDICATED WITHIN THE TEXT OF JULIUS HONORIUS ACTUALLY TOOK PLACE; THAT IS LASTING SOME 32 YEARS; (AND HERE I SHOULD ADD I AM NOT DISCUSSING THE TEXT, IT IS IN MY ORIGINAL PAPER AND WILL BE DISCUSSED AT LENGTH BY THE FOLLOWING SPEAKER,) THERE IS THE POSSIBILITY THAT BY ANALYSING THE CARTOGRAPHY PRIOR TO, AND FOLLOWING THE EVENT, WE MAY TRACE ITS FINGERPRINT ACROSS LATER MAPS AND SURVEYS. WE SHOULD NOTICE GREATER ACCURACY AND GEOGRAPHICAL KNOWLEDGE IN THE ROMAN WORLD AFTER SUCH AN EVENT.
- TO INDICATE THAT A DIFFERENCE IS NOTICEABLE WE MUST LOOK AT THE MAPS PRIOR TO THE SURVEY THAT ARE AVAILABLE, ALTHOUGH MANY ARE 20TH CENTURY REPRODUCTIONS, AND COMPARE THOSE FOLLOWING IT.
- IT IS ALSO NECESSARY TO LOOK AT MANY PLAIN TEXTS WITH GEOGRAPHICAL DATA THERE-IN, WHICH DID NOT NECESSARILY EVER CONTAIN A MAP OR DIAGRAM. SOME OF THESE ARE SURPRISING IN THEIR ORIGINS.
- FINALLY WE MUST BE PREPARED TO REVUE THE ACCEPTED HISTORICAL SITUATION APROPOS THE PERIOD WHEN ROME WAS DEFEATED IN 410AD.
- THE EVIDENCE IS THERE IN THE LANDSCAPE AWAITING RECOGNITION.



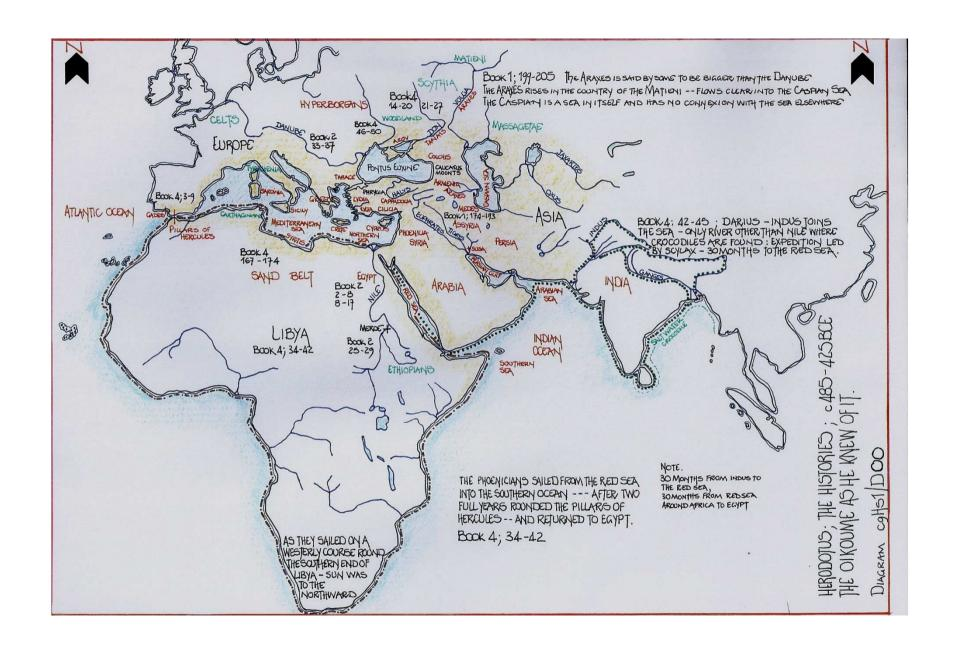
Reconstruction of Homer's view of the world

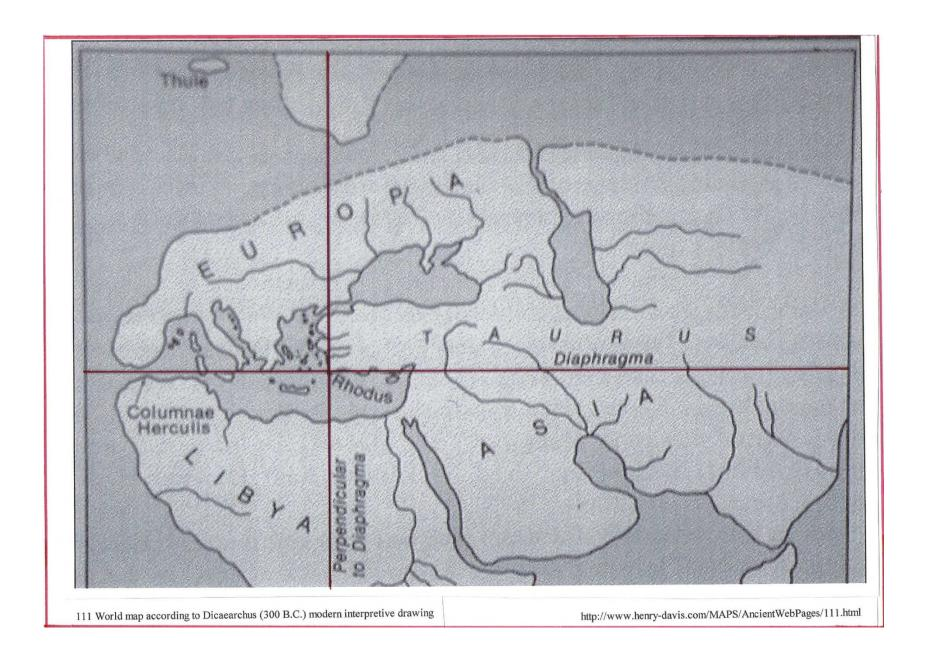
http://www.henry-davis.com/MAPS/AncientWebPages/105.html

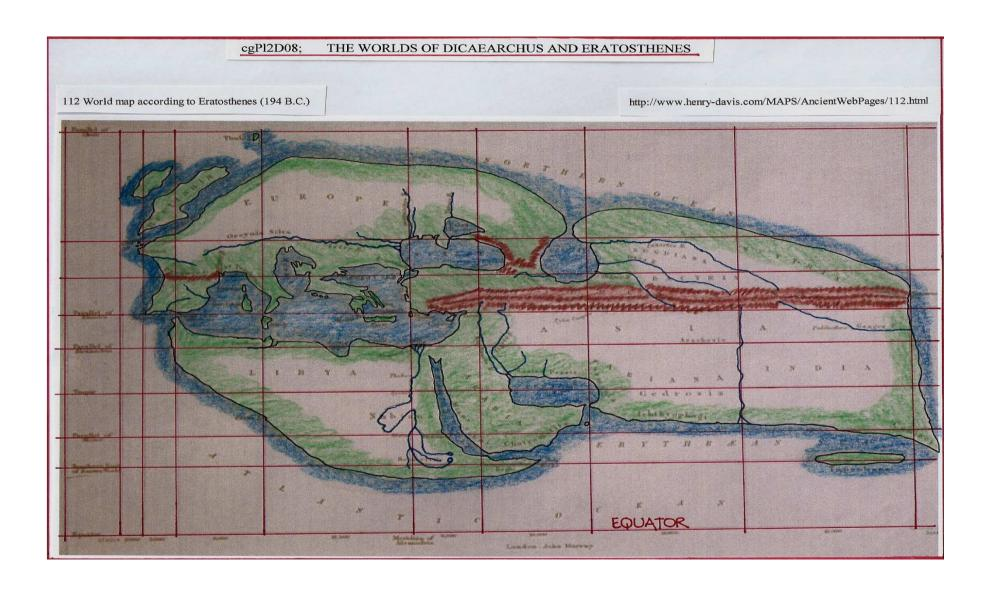


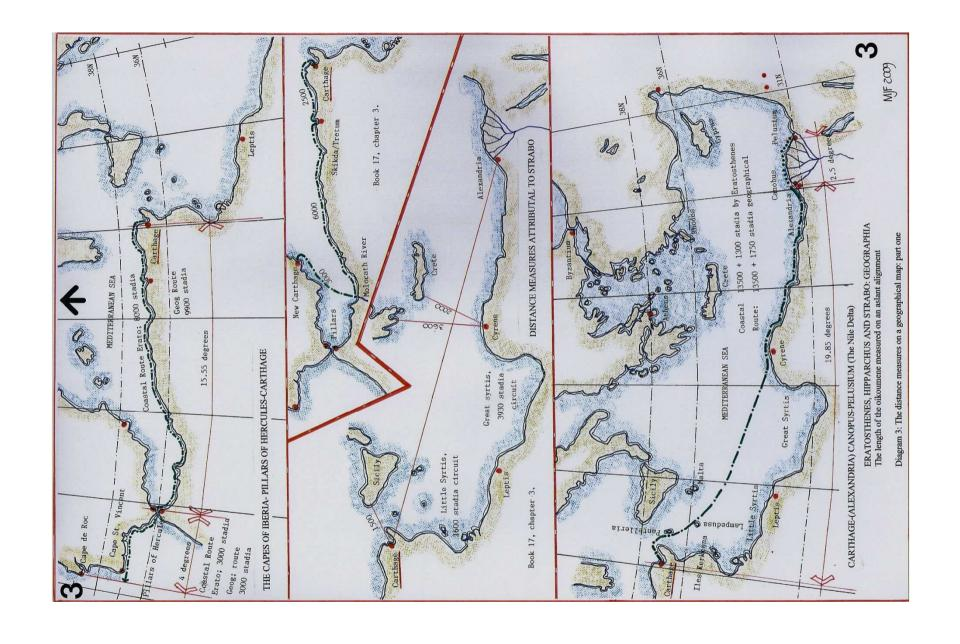


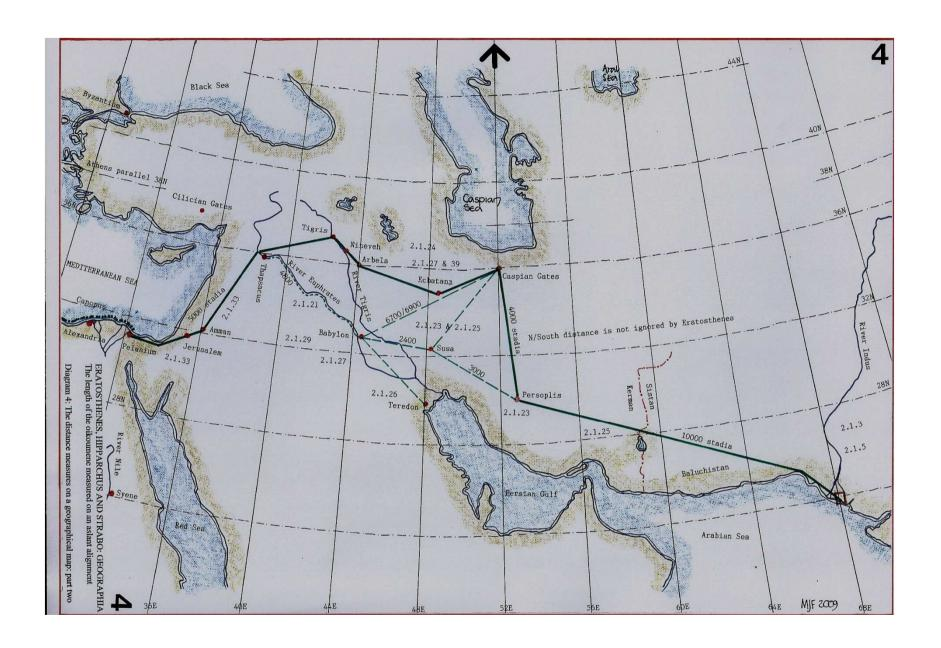
Reconstruction of Herodotus World Map (ca. 450 B.C.)



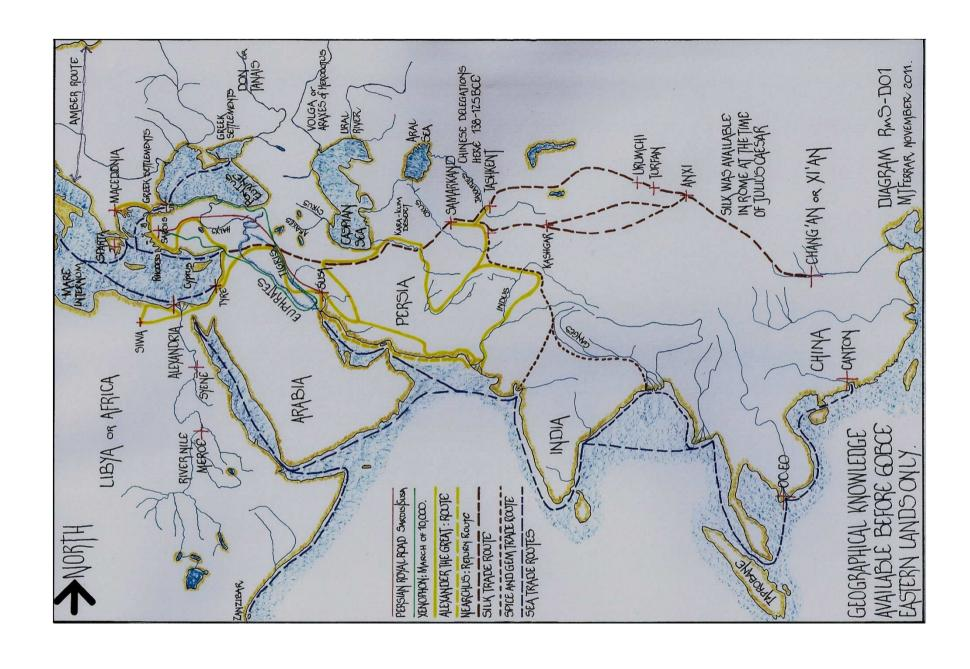


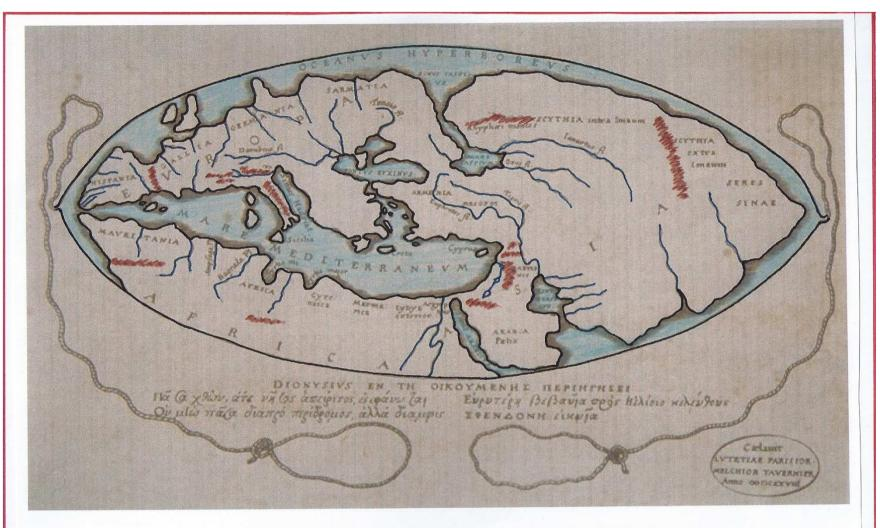












World map according to Posidonius (150-130 B.C.)

114 World map according to Posidonius (150-130 B.C.)

http://www.henry-davis.com/MAPS/AncientWebPages/114.html

cgPl2D09; THE WORLDS OF POSIDONIUS AND STRABO http://www.henry-davis.com/MAPS/AncientWebPages/115.html

PERSONAL GELF

London John Muyer

A

AN

Arashunia.

Gedroska lehthrophagi Personal Ganges &

SE A

95,000

Taprobane

ANTAY SEA

Papallies of

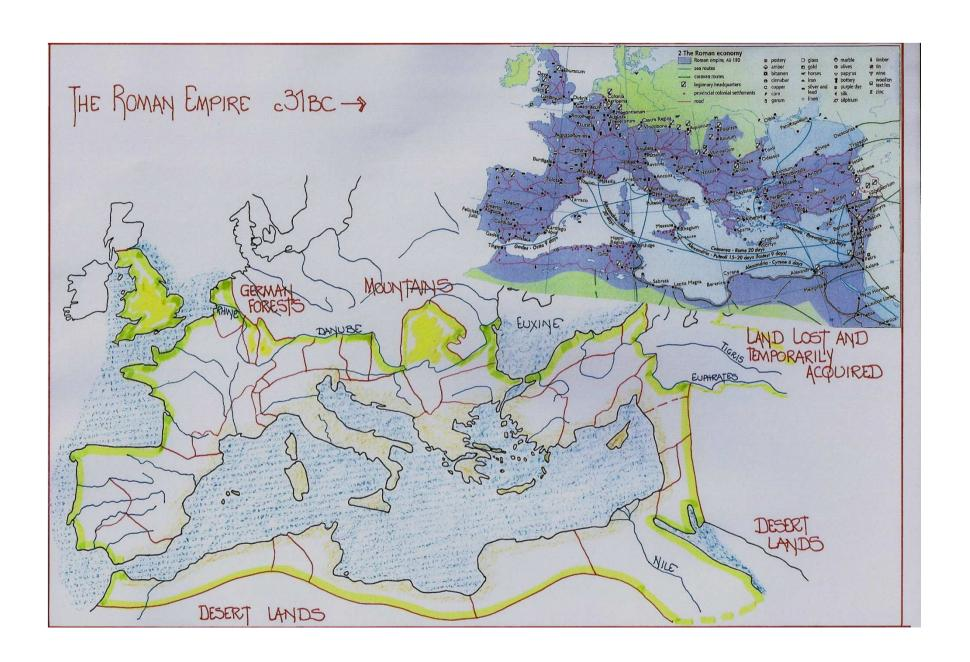
Daysa Made of

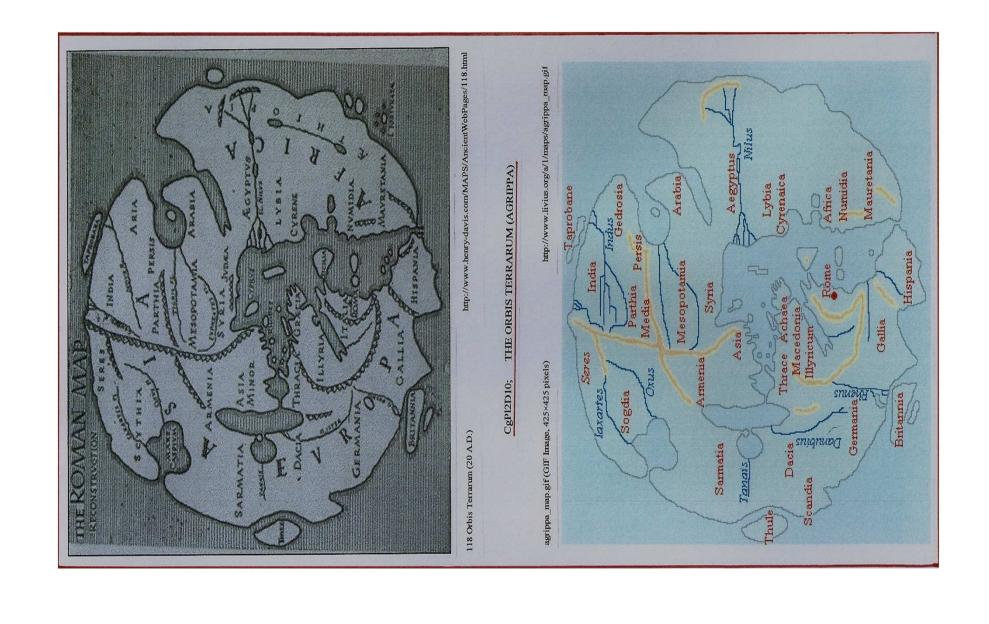
Parallet on

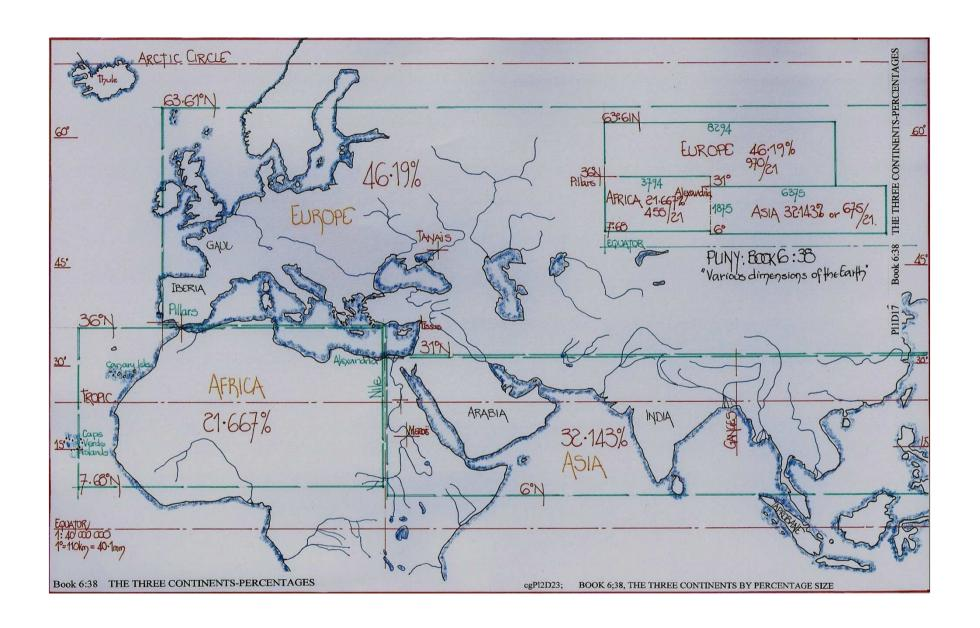
Secretary Services

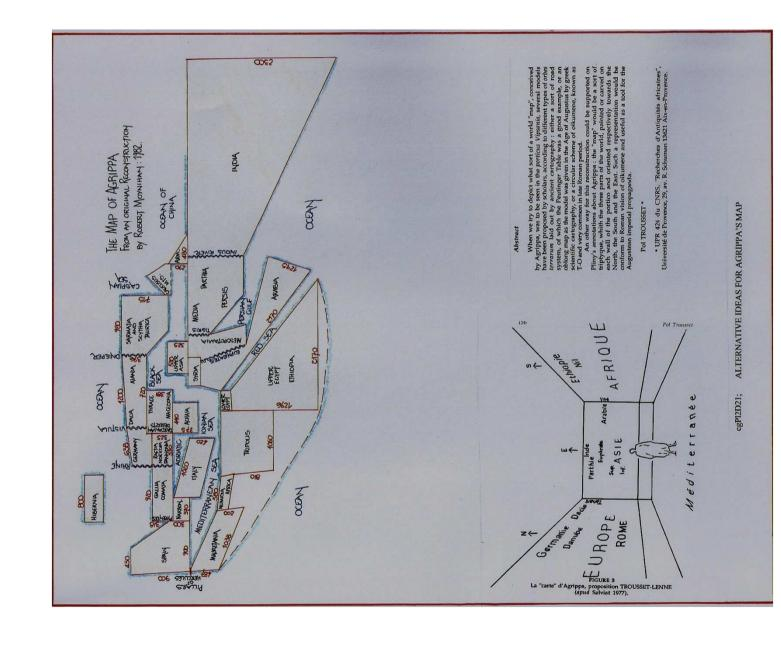
THE ROMAN WORLD OF JULIUS CAESAR

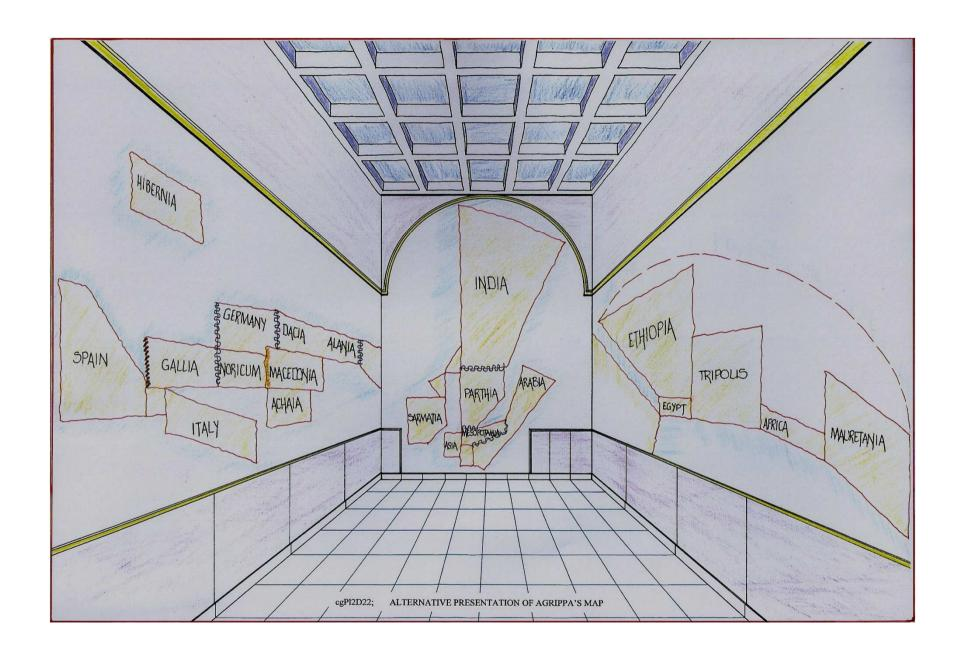
- JULIUS CAESAR WAS BASICALLY THE LEADER WHO TROUNCED ALL PREVIOUS RULERS.
- HE WAS SO RUTHLESS AND CAPABLE THAT THE END RESULT COULD ONLY HAVE BEEN HIS DEMISE, BUT WHAT AN EXIT. "ET TU BRUTE"
- HE HAD SEEN POMPEY ENLARGE THE EMPIRE BY ADDING THE LANDS OF ASIA MINOR
- HE HAD WITNESSED THE COMPLETE DISASTER THAT WAS THE EXPEDITION OF CRASSUS TO PARTHIA
- HE HAD SUBDUED GAUL
- HE HAD A QUICK LOOK AT BRITANNIA
- HE WAS CONSIDERING MANY OTHER CONQUESTS AT THE TIME OF HIS DEMISE
- HE CHOSE A SUCCESSOR, AN ADOPTED SON, OCTAVIAN, WHO WAS TO BECOME ONE OF ROME'S GREATEST LEADERS AS AUGUSTUS CAESAR
- THAT IS PROBABLY HIS GREATEST LEGACY TO ROME AS STABILITY ENSUED WITH HIM
- HE WAS VERY AWARE OF THE POWER OF THE POPULACE OF ROME AND THE NECESSITY TO ENSURE THEIR SUPPORT.
- THAT SUPPORT WAS PURCHASED BY THE DONATION OF FOOD AND OLIVE OIL
- THE LEGIONS OF COURSE REQUIRED SILVER COINS
- THOSE TWO ITEMS WERE A CONSTANT SOURCE OF PROBLEMS WITH AN EVER GROWING POPULACE AND EVER MORE LEGIONS BEING REQUIRED FOR EXPANSION

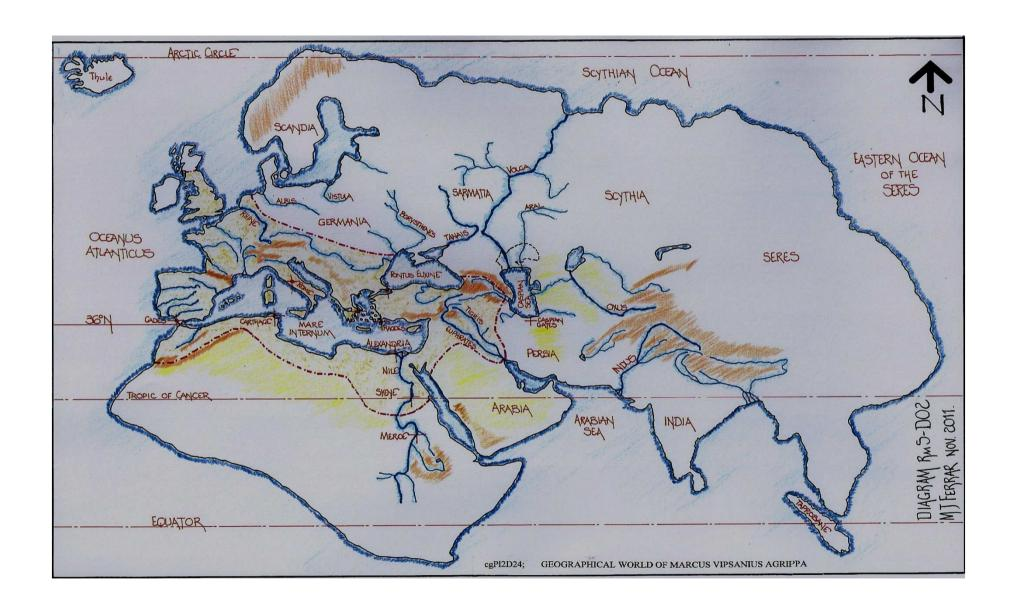






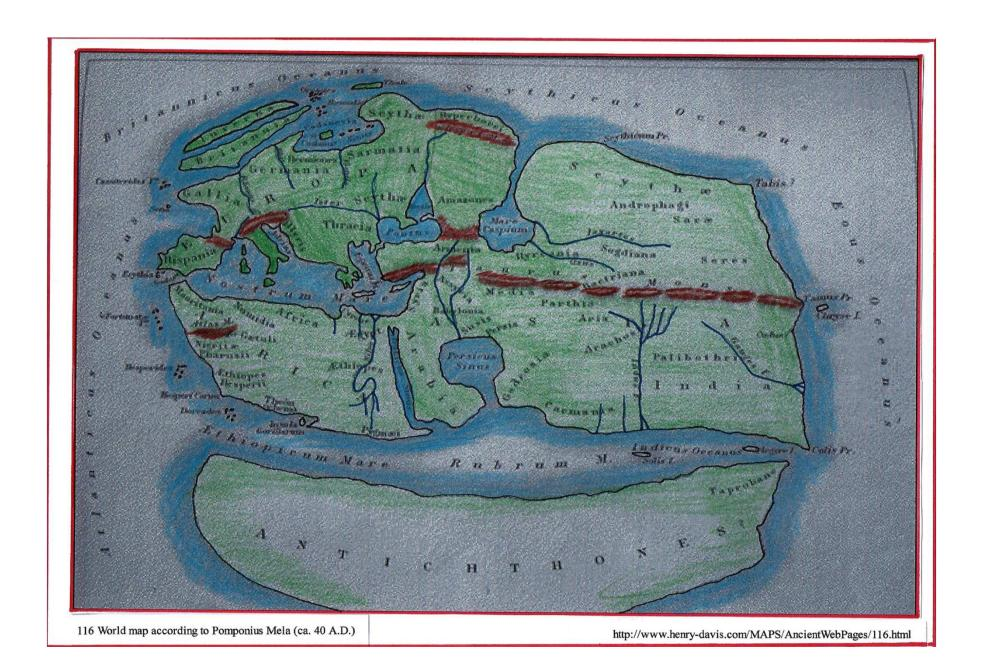






AFTER THE ROMAN SURVEY PERIOD

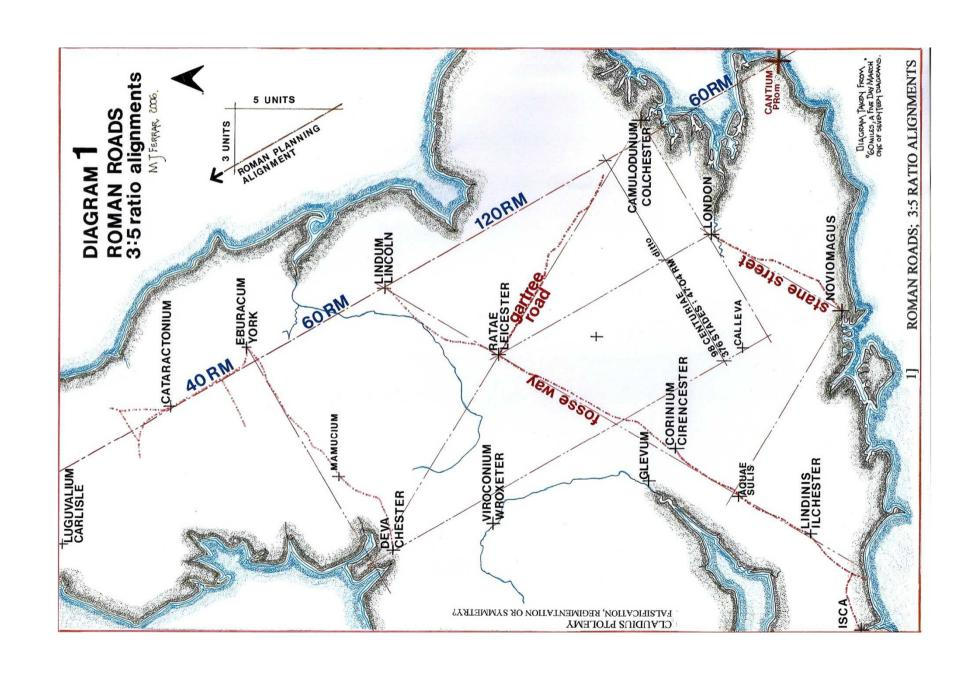
- I HAVE ALREADY MENTIONED THE TWO MAIN TEXTS WHICH ARE OF THIS PERIOD.
- STRABO OF AMASEIA WROTE HIS GEOGRAPHIA BASED UPON THE NOW LOST TEXT OF ERATOSTHENES.
- PLINY THE ELDER WROTE HIS NATURAL HISTORY AND INCLUDED WITHIN IT A LARGE PERCENTAGE OF INFORMATION FROM THE WORK OF MARCUS VIPSANIUS AGRIPPA.
- PLINY UNFORTUNATELY DIED WHILST ATTEMPTING TO RESCUE THE INHABITANTS CAUGHT IN TH ERUPTION OF VESUVIUS 79AD, AND THUS HIS WORK WAS FINITE.
- AROUND THAT PERIOD POMPONIUS MELA C45AD, WROTE A "DESCRIPTION OF THE WORLD", BUT IT REVERTS TO THE GREEK METAPHYSICAL VIEW AND INCLUDES ALL OF THE ERRORS SO DECRIED BY HERODOTUS NEARLY 500 YEARS EARLIER.
- IN C124AD, DIONYSIUS PRODUCED HIS WORLD MAP WHICH COULD HAVE BEEN A COPY OF ANY MAP FROM C600BCE.
- THE GREEK SCHOOL OF CHOROGRAPHY FOUND IT HARD TO COME TO TERMS WITH A SPHERICAL WORLD AND MASSIVE CONTINENTS.
- BUT WAITING IN THE WINGS WERE TWO OF THE GREATEST CARTOGRAPHERS OF THAT AGE, MARINUS THE TYRIAN AND CLAUDIUS PTOLEMY.
- WE CAN READILY SEE THAT THEY WERE THE RECIPIENTS OF ROMAN INFORMATION.

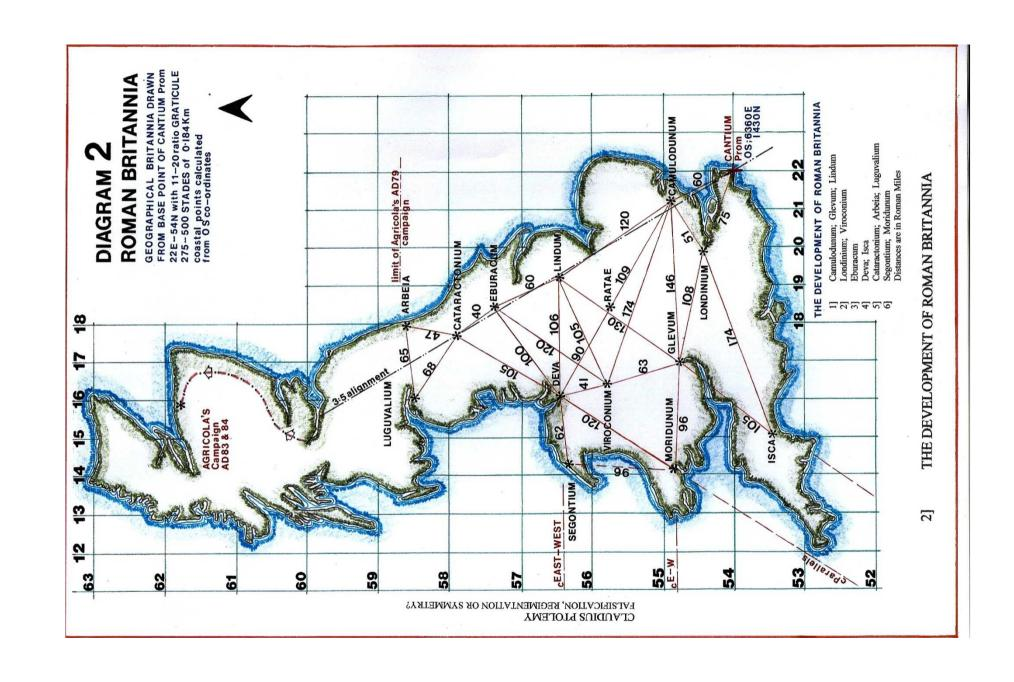


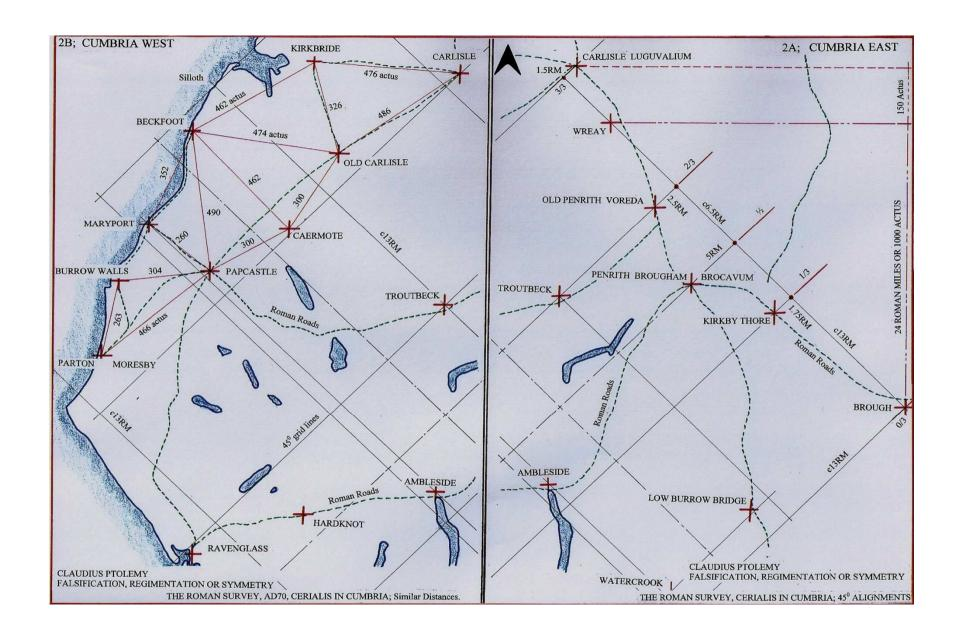
Reconstruction of the world map according to Dionysius (124 A.D.)

http://www.hemy-davis.com/MAPS/AncientWebPages/117.html



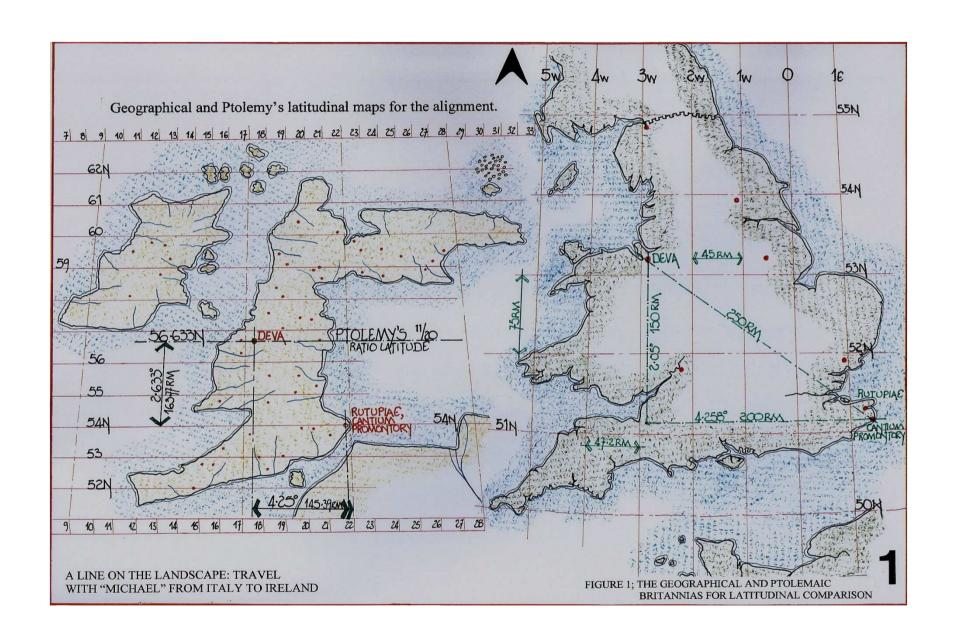


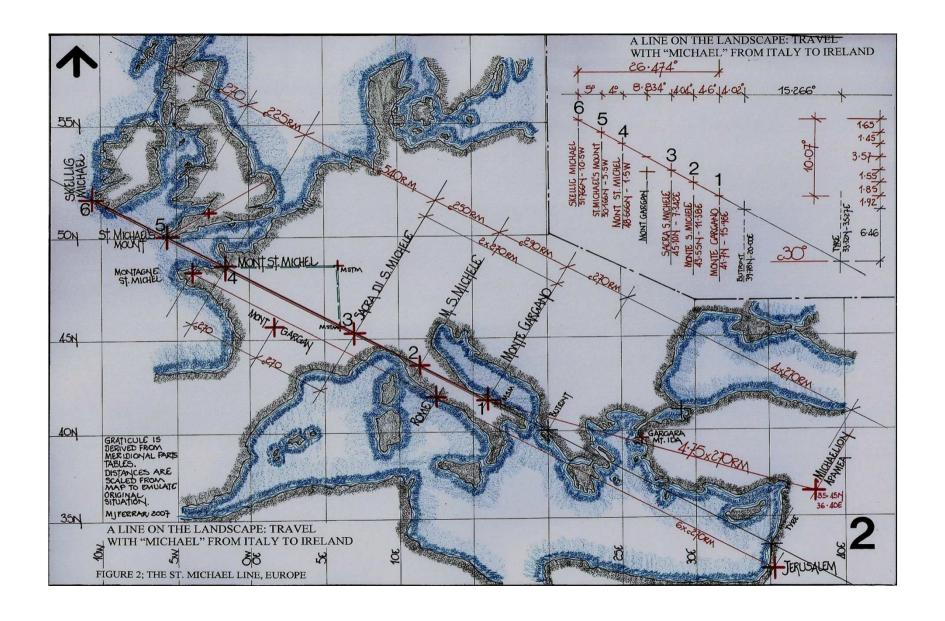


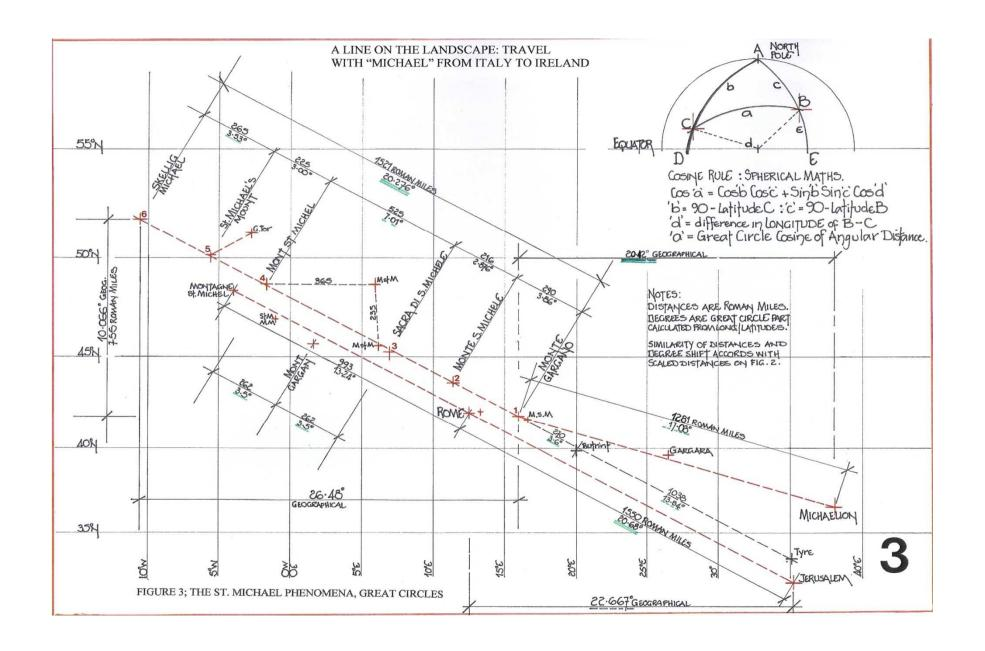


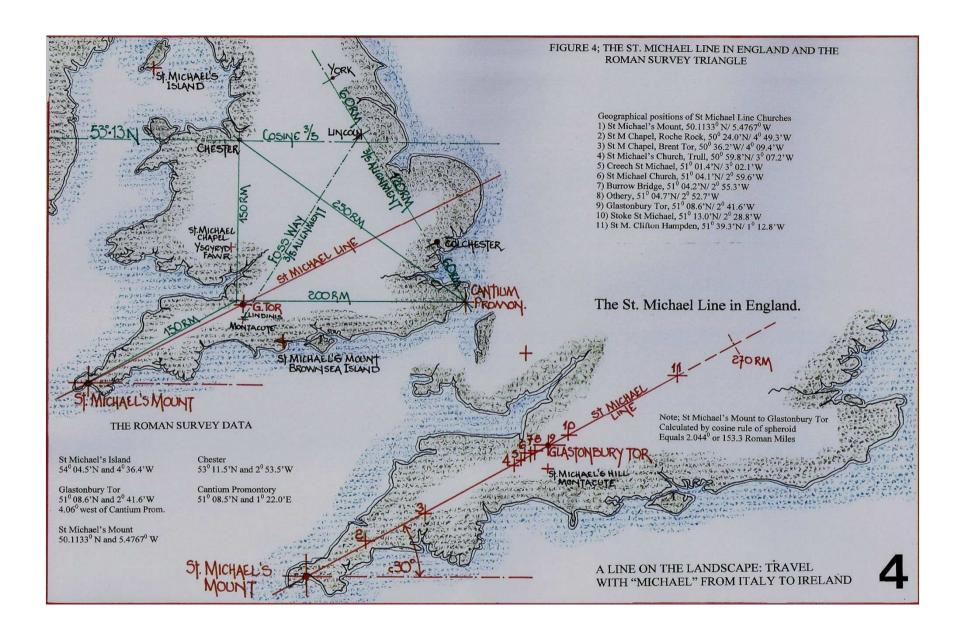
THE LEGACY OF ROMAN SURVEYS

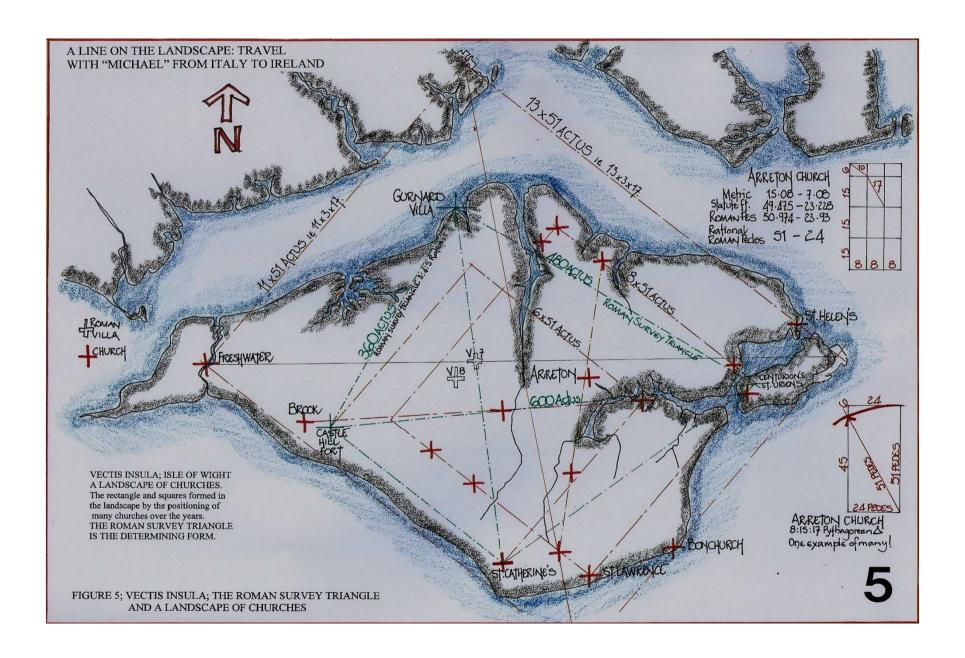
- AS A COMPARISON WE CAN STUDY THE MAP OF BRITANNIA AS DRAWN BY CLAUDIUS PTOLEMY AND THE BASIC SURVEY ATTRIBUTED TO THE ROMAN ARMY.
- CLAUDIUS PTOLEMY USED THE SURVEY DATA TRANSMITTED TO ALEXANDRIA TO DRAW HIS MAP, BUT WAS INHIBITED BY HIS MIS-DIMENSIONING OF THE WORLD SPHERE.
- THUS THE LENGTH OF BRITANNIA WAS DEFORMED TO FIT A REDUCED SPHERE.
- THE ROMAN ARMY HAD NO SUCH MIS-INFORMATION. THEY MEASURED AND KNEW THE DISTANCES AND BEARING BY TANGENT ANGLE OF THEIR CONSTRUCTIONS, THEIR ROADS AND THUS THE COASTLINE.
- BUT THERE WAS A NEW FORCE TO BE RECKONED WITH, ONE WHICH WOULD SUPPLANT THE ROMAN EMPIRE.
- FIRST THERE WAS THE GERMANIC INVASION WHICH SWEPT THE EMPIRE AWAY IN 410AD WHEN ALARIC THE VISIGOTH SACKED ROME WITH THE KINGDOM OF ODOACER.
- SECONDLY THERE WAS CHRISTIANITY WHICH SWEPT THE OLD GODS OF ROME AWAY, HAVING BEEN ACCEPTED BY CONSTANTINE IN 313AD AS THE STATE RELIGION.
- THE EARLY CHRISTIAN CHURCH BY 410AD WAS IN FACT A LARGE ORGANISATION AND WAS NOT STOPPED BUT ENCOURAGED BY THESE GERMANIC INVADERS.
- THUS IN THE LANDSCAPE WE FIND NATURAL FEATURES BEING RENAMED TO ACCORD WITH THE NEW RELIGION AN ITS HIERARCHY.














CONCLUSIONS

- THE ROMAN ARMY WAS ADEPT AT SURVEYING AND PRODUCING MAPS OF EXTRAORDINARY ACCURACY
- THE PROBABILITY OF A WORLD SURVEY IS BORNE OUT BY THE WORK OF MARCUS VIPSANIUS AGRIPPA WHO WAS IN ROME AT PRECISELY THE CORRECT PERIOD TO COORDINATE THE RESULTS. HE WAS A FIRST CLASS HIGHLY EDUCATED PERSON WHO WAS CHARGED WITH THE TASK OF PRODUCING THE MAP BY AUGUSTUS CAESAR .THIS IS WELL RECORDED BY PLINY THE ELDER IN HIS NATURAL HISTORY.
- WHETHER THE TEXT OF JULIUS HONORIUS IS CORRECT OR A FOLK MEMORY GIVEN A MAKE OVER I WILL LEAVE TO OUR NEXT SPEAKER, TO SET OUT THE ARGUMENT.
- REGARDLESS OF ANY CONTROVERSY WE MUST REVISE OUR UNDERSTANDING OF ROMAN TECHNOLOGY. IT WOULD APPEAR THAT THEY WERE ACTUALY FAR SUPERIOR TO THE GREEKS IN THE WORLD OF SURVEYING AND CARTOGRAPHY.
- THE EARLY CHRISTIAN CHURCH BECAME THE INHERITORS OF THE ROMAN STATE IN NAME, THE ROMAN CHURCH, AND IN TECHNICAL ABILITY BY COPYING THEIR SURVEY, MEASUREMENT, BUILDING AND MAPPING TECHNIQUES.
- THIS CONTINUED FOR SEVERAL CENTURIES UNTIL EUROPE STARTED TO CHANGE, BUT, THE ROMAN PES WAS STILL USED FOR MEASUREMENT IN THE 14TH CENTURY.
- THUS WE MAY THANK THE EARLY CHURCH FOR LEAVING SUCH GOOD MARKERS.