Facing the Global Agenda – Focus on Land Governance

Prof. Stig Enemark

President
Aalborg University, Denmark

FIG WORKING WEEK EILAT, ISREAL, 3-8 MAY 2009

Outline of presentation

The global agenda

Facing the Millennium Development Goals

From measurement to management

• The changing role of the surveyors

Land governance

Managing land rights, restrictions, and responsibilities

The role of FIG

• Capacity development to face the challenges



Do Surveyors have a role to play in the global agenda?

Yes!

Simply, no development will take place without having a spatial dimension

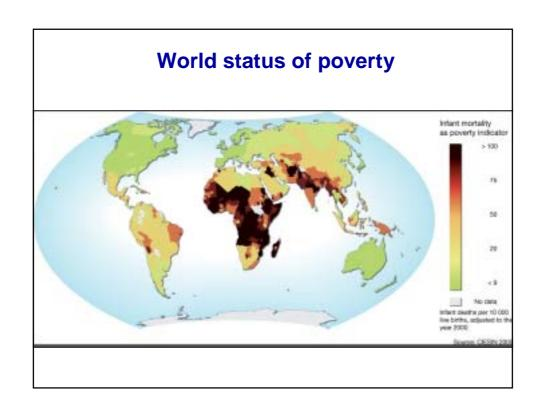
And no development will happen without the footprint of the surveyor

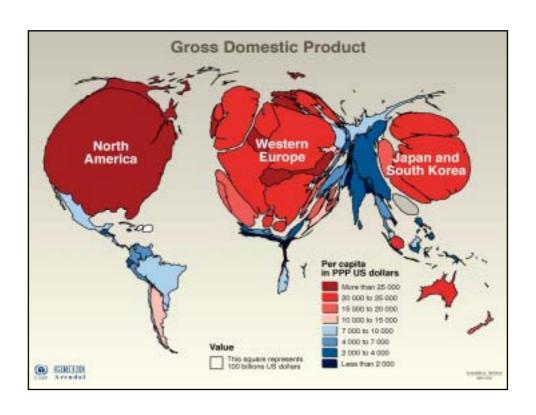
The Millennium Development Goals

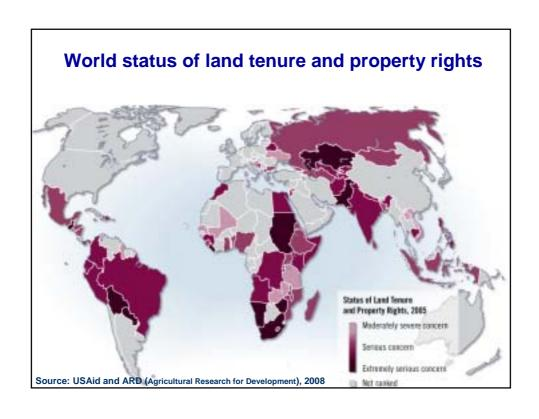
- Goal 1: Eradicate extreme poverty and hunger
- Goal 2: Achieve universal primary education
- Goal 3: Promote gender equality and empower women
- Goal 4: Reduce child mortality
- Goal 5: Improve maternal health
- Goal 6: Combat HIV/AIDS, malaria and other diseases
- Goal 7: Ensure environmental sustainability


Goal 8: Develop a Global Partnership for Development

The framework includes 18 targets and 48 indicators enabling the ongoing monitoring of annual progress











It is all about:

People, human rights, engagement and dignity
Politics, land policies and good governance
Places, shelter, land rights, and natural resources
and Power, decentralisation and empowerment







Outline of presentation

The global agenda

Facing the Millennium Development Goals

From measurement to management

The changing role of the surveyors

Land governance

Managing land rights, restrictions, and responsibilities

The role of FIG

Capacity development to face the challenges

Current FIG policies

Is the role of the surveyors changing?

The role of surveyors is changing

From measurement

Surveyors will still be high level experts within measurement science, but due to technology development the role is changing more into managing the measurements

To management

Surveyors will increasingly contribute to building sustainable societies as experts in managing land and properties

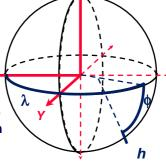
The land professionals

Positioning infrastructures

Versus traditional Geodetic Datum

 Enables description of position as latitude, longitude and height and underpins all geo-spatial data;

- Characteristics:
 - Coverage initially local but has evolved to national and continental;
 - Measurement initially ground based, labor intensive, now more efficient using GNSS;
 - Data management initially very analogue but now a key part and often integrated in Spatial data Infrastructures (SDI)



Positioning infrastructures are the only truly global infrastructure underscoring capture and management of spatial data world wide

Source: Matt Higgins, Washington, 2009



Outline of presentation

The global agenda

Facing the Millennium Development Goals

From measurement to management

• The changing role of the surveyors

Land governance

Managing land rights, restrictions, and responsibilities

The role of FIG

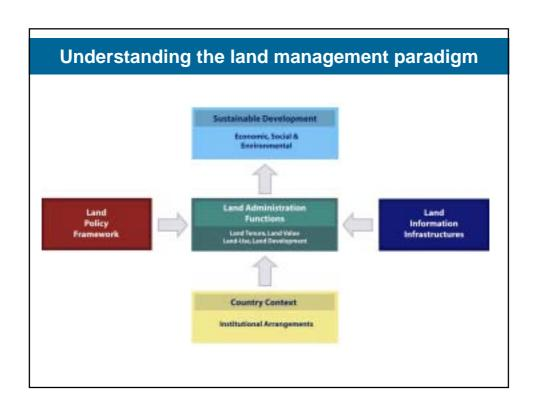
Capacity development to face the challenges

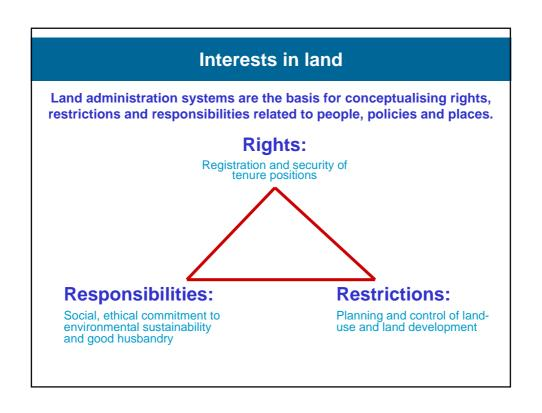
Land governance

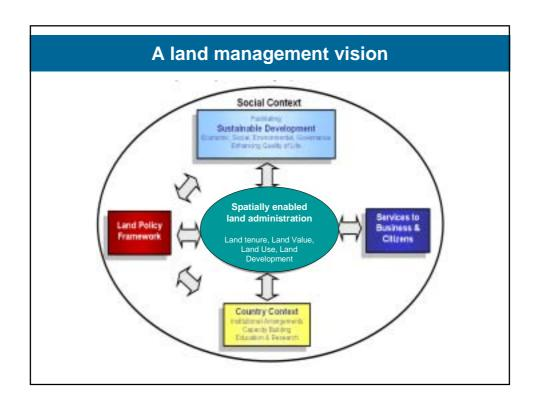
Land governance is about the policies, processes and institutions by which land, property and natural resources are managed.

This includes decisions on access to land; land rights; land use; and land development.

Land governance is about determining and implementing sustainable land policies.







Place matters

Everything happens somewhere

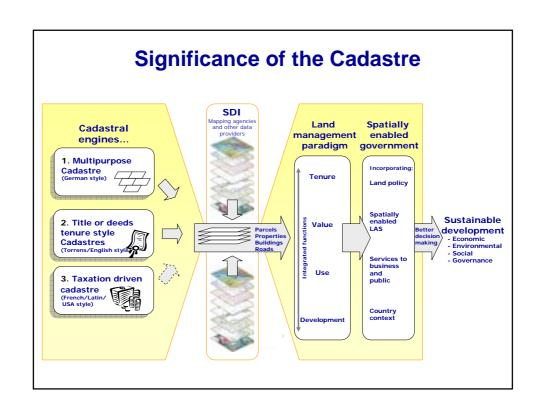
If we can understand more about the nature of "place" where things happen, and the impact on the people and assets on that location, we can plan better, manage risk better, and use our resources better.

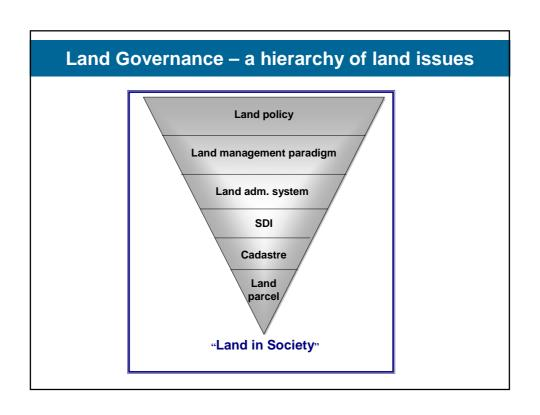
"Heading toward spatial enabled society"

Spatially Enabled Government

A spatially enabled government organises its business and processes around "place" based technologies, as distinct from using maps, visuals, and webenablement.

The technical core of Spatially Enabling Government Is the spatially enabled cadastre.





Good governance is:



- Sustainable and locally responsive: It balances the economic, social, and environmental needs of present and future generations, and locates its service provision at the closest level to citizens.
- Legitimate and equitable: It has been endorsed by society through democratic processes and
 deals fairly and impartially with individuals and groups providing non-discriminatory access to services.
- Efficient, effective and competent: It formulates policy and implements it efficiently by delivering services of high quality
- Transparent, accountable and predictable: It is open and demonstrates stewardship
 by responding to questioning and providing decisions in accordance with rules and regulations.
- Participatory and providing security and stability: It enables citizens to participate
 in government and provides security of livelihoods, freedom from crime and intolerance.
- Dedicated to integrity: Officials perform their duties without bribe and give independent advice
 and judgements, and respects confidentiality. There is a clear separation between private interests
 of officials and politicians and the affairs of government.

Adapted from FAO, 2007



Outline of Presentation

The global agenda

Facing the Millennium Development Goals

From measurement to management

The changing role of the surveyors

Land governance

Managing land rights, restrictions, and responsibilities

The role of FIG

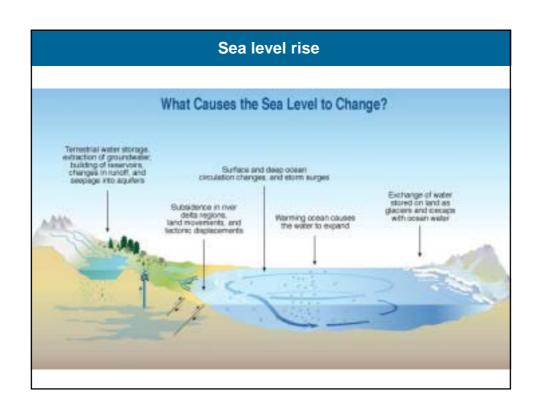
• Capacity development to face the challenges


Facing the new challenges

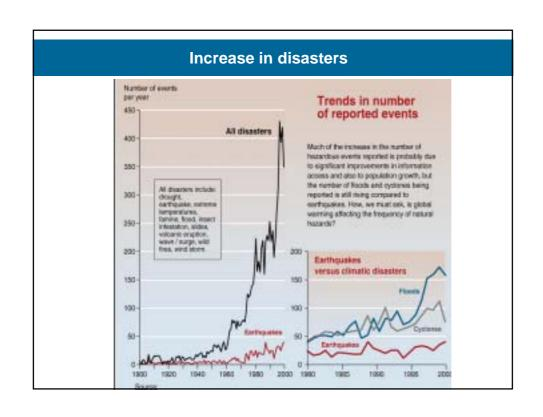
Focusing on land Governance and achieving the MDGs, also includes facing the big challenges of the new millennium:

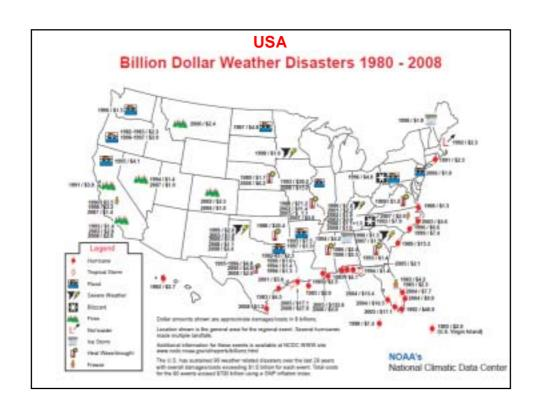
- · Climate change
- Food shortage
- Energy scarcity
- Urban growth
- Environmental degradation
- Natural disasters
- · Global financial crisis

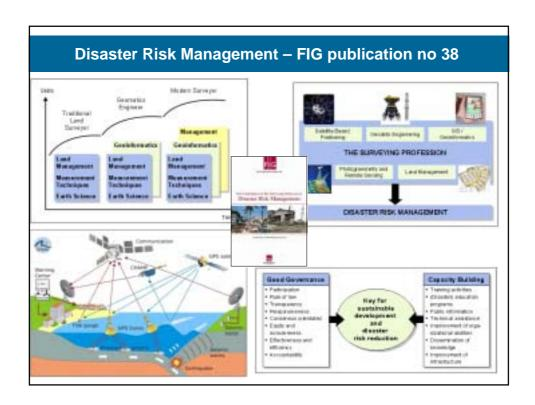
All these challenges relate to governance and management of land The surveyors – the land professionals - play a key role











The role of the surveying profession

Land governance and management is a core area for surveyors/geo-spatial profession. It will require:

- High level geodesy models to predict future change
- Modern surveying and mapping functions to support management and implementation
- Spatial data infrastructures to support decision making on the natural and built environment
- Secure tenure systems
- Sustainable systems for land valuation, land use management and land development
- Systems for transparency and good governance


Land governance is a cross cutting issue confronting all traditional silo-organised land administration systems.

The role of FIG

intend to play a strong role in building the capacity to design, build and manage national surveying and land administration systems that facilitates sustainable Land Governance in support of the MDGs.

"Building the capacity for taking the land policy agenda forward"





Thank you for your attention