



6-11 May 2018, İstanbul





Organized by





Main Supporters



Platinum Sponsors









## **Questions**

- 1. Are you familiar with the term EIR?
- 2. Have you used one?
- 3. Do you think we should have an input into the standard sections?
- 4. What would you recommend for FIG going forward?













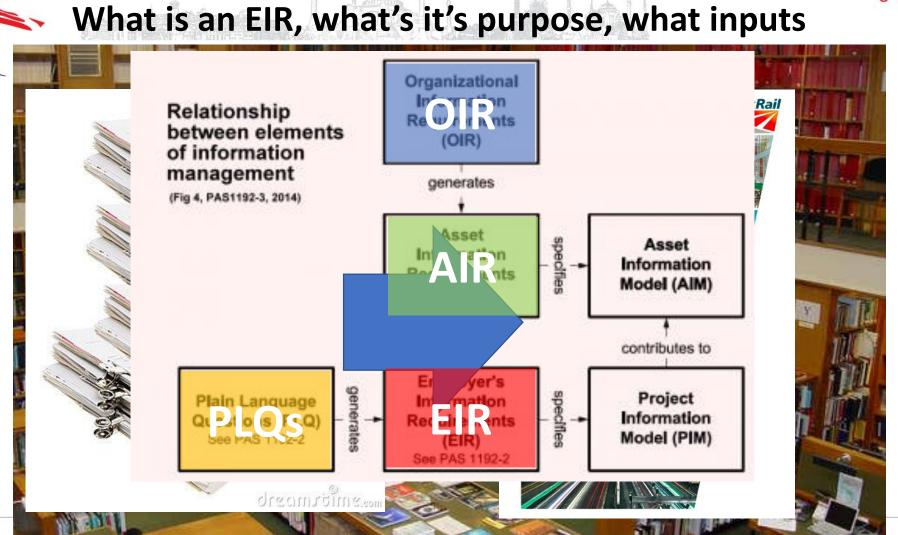














**FIG** 

2018



Platinum Sponsors















6-11 May 2018, İstanbul

# The EIR challenge - information gathering and organising - and it's tendency to scatter - entropy



FIG 2018



























Where does an EIR fit - where do we need to input / add value

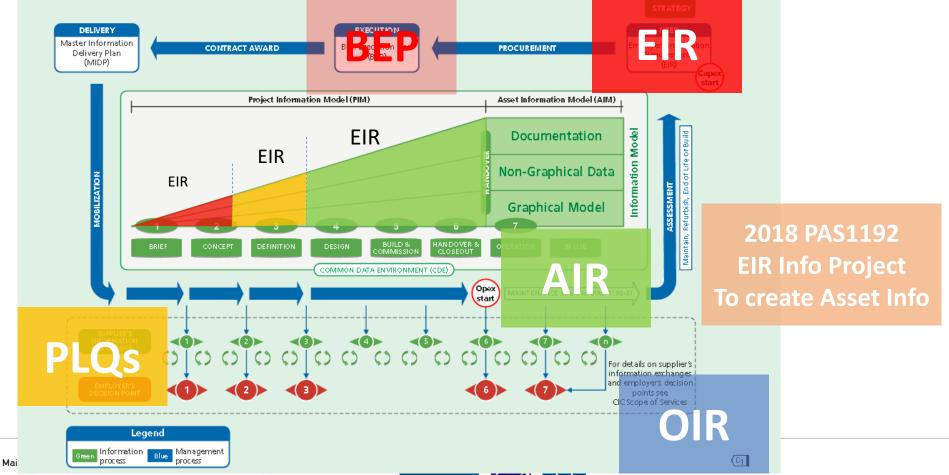




FIG 2018 ISTANBUL





















# Where does an EIR fit - where do we need to input / add value

#### **Example <u>quick</u> review**

CPIX FIR Contents 2011\*

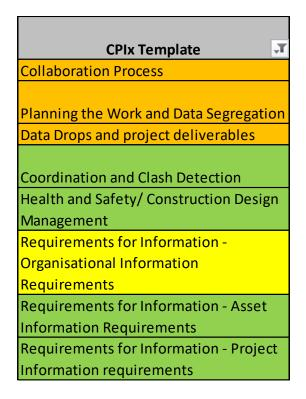
Follow

Input requirement / add value

Influence / add value

\*New EIR template issued with Update of BS1192 2018 Updates

	CPIx Template	Ť
Clie	ent's Strategic Purposes	
Rol	es and Responsibilities	
BIN	<i>A</i> -specific competence assessment	
Tra	ining	
Sof	tware Platforms	
Sys	tems Performance	
Dat	ta Exchange Format	
Co-	-ordinates	
Sec	curity	
Lev	vel of Detail	









Main Supporters



















### Recommendations

- Survey roles and requirements should explicit in EIR's
- Surveyors must understand and be competent to use BIM documents and clauses — and know the variations in their country (maybe FIG collate ?)
- Surveyors have an opportunity to lead on Info gathering EIR projects
- FIG could setup an specialist group to get early input and set competence
- 5. The Industry / Gov should manage consistent EIR content names & updates (FIG – Geomatics Professions can help push / get seat at table)

















