

# **Company Profile**

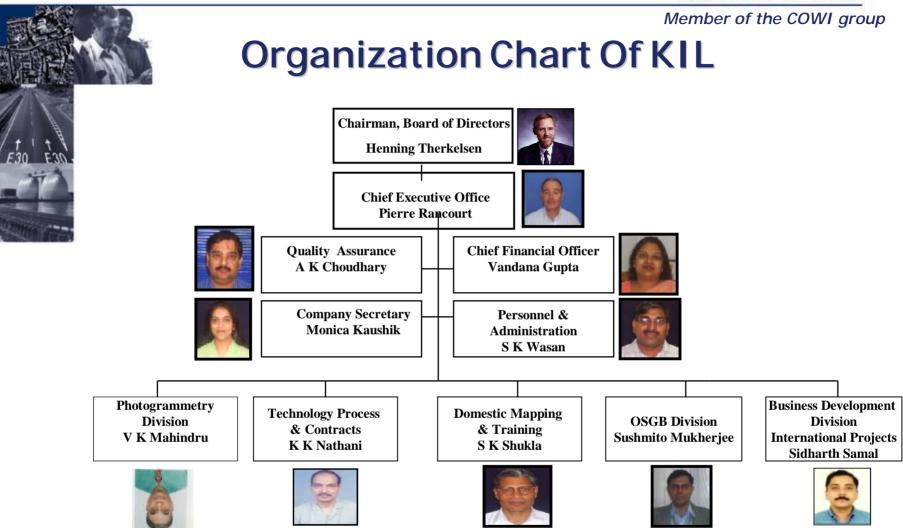
- 1994: JV formed for civil engineering consultancy
  - COWI/KX A/s, Denmark(51%)
  - IFU, Denmark (24%)
  - IL&FS Infrastructure Dev Corp, India(25%)
- 1998: Start of mapping as a new segment of Business. Government approved Export Oriented Unit
- 2001: Restructured to focus exclusively on mapping and GIS
- 2002, Mapping production flourished with the start of OSGB & OSi contracts. Receives ISO 9001(2000) status
- May 2002: COWI acquires Kampsax A/S
- 2004 : India's biggest production center for photogrammetric mapping
- 2006: COWI/KX A/S, Denmark is increasing its share holding to 76% and KIL becomes COWI group member.



# Kampsax India (P) Limited

- 350 Photogrammetry, digital mapping & GIS specialist
- 2 & 3 shift production
- Over 250 work stations
- ISO 9001 (2000)
- In-house training school
- Produce over 90% of COWI Mapping Production requirements







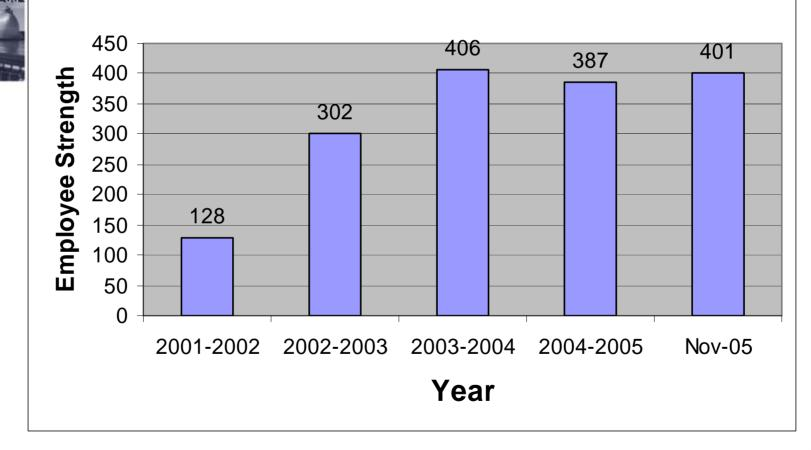
## Services Offered by KIL

- Aerial photography (At COWI)
- Aerial Triangulation and Adjustment for Digital/Analogue with GPS/INS
- Digital Terrain Models
- Orthophoto Generation
- Vector Mapping and preparation of GIS ready Digital maps
- Remote Sensing, Satellite image interpretation and preparation of base maps based on imagery
- Spatial Analysis through Geographical Information System
- Utility mapping
- Change detection in urban environment



# **Employee Growth**







### Software

Member of the COWI group



#### Photogrammetric Software

Socet Set

LPS

INPHO (DT Master, MatchT, Match AT, Orthobox)

PhotoMod

VR1/2

MapCe

Bingo

Photoshop

#### CAD Software

MicroStation Auto CAD Map Strumap Pro600 Dangraf

#### KAMPSAX

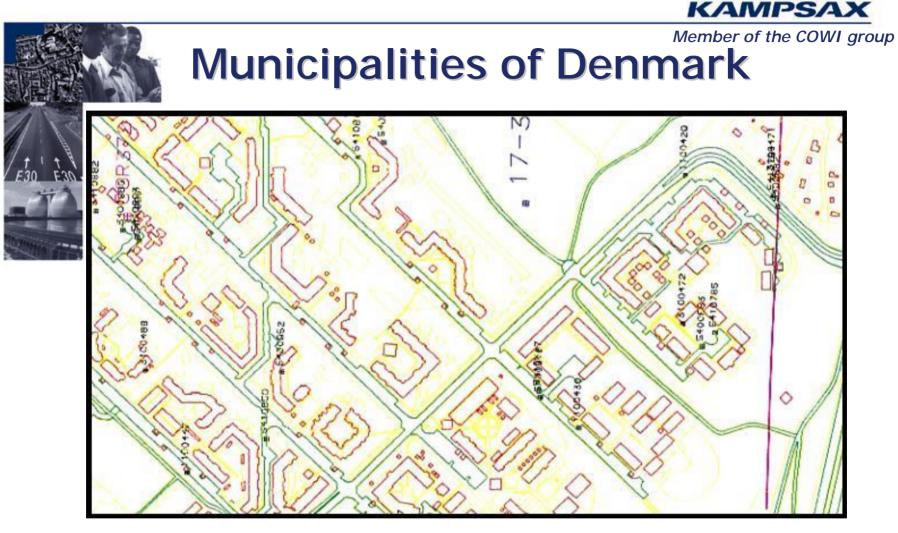
Member of the COWI group

## **PROJECT REFERENCES**

- TASA
- Railroad in DK
- Coastal Authority
- Dublin/Cork/Ireland
- Road Directorate
- DDO (Including AT)
- TK Mapping (DK)
- **Domestic (**NRSA-Hyd.)
- El Salvador
- OS Ireland
- Ordnance Survey-GB
- 2005 & onwards
  - Ordnance Survey
  - US Projects
  - Danish Domestic Projects
  - Indian Market

1998-02	75,000 Hrs.
1998-99	6000 Hrs
1999-00	1000 Hrs
1999-02	15,000 Hrs
1999-02	10,000 Hrs
1999-02	10,000 Hrs
1999-02	40,000 Hrs
2001-03	35,000 Hrs
2001-03	40,000 Hrs
2001-04	75,000 Hrs
2002-06	800,000 Hrs

L



Danish Technical Maps-TK Mapping 15000 to 20000 Hrs/Year



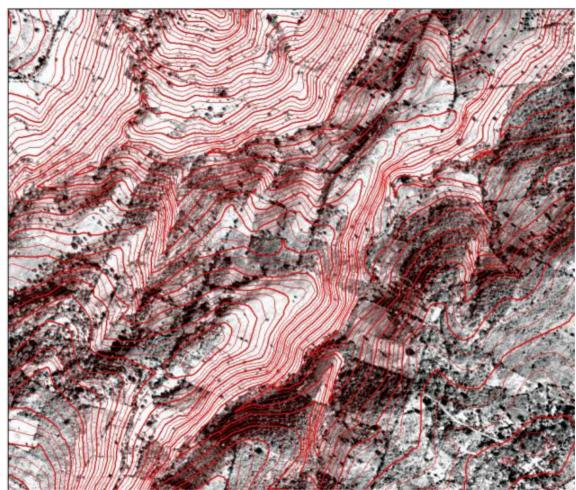


- AREA : 33,000 Ha
- SCALE : 1:8000





FS



Planimetric Data Capture and Digital Terrain Model for Cadastral Mapping



L

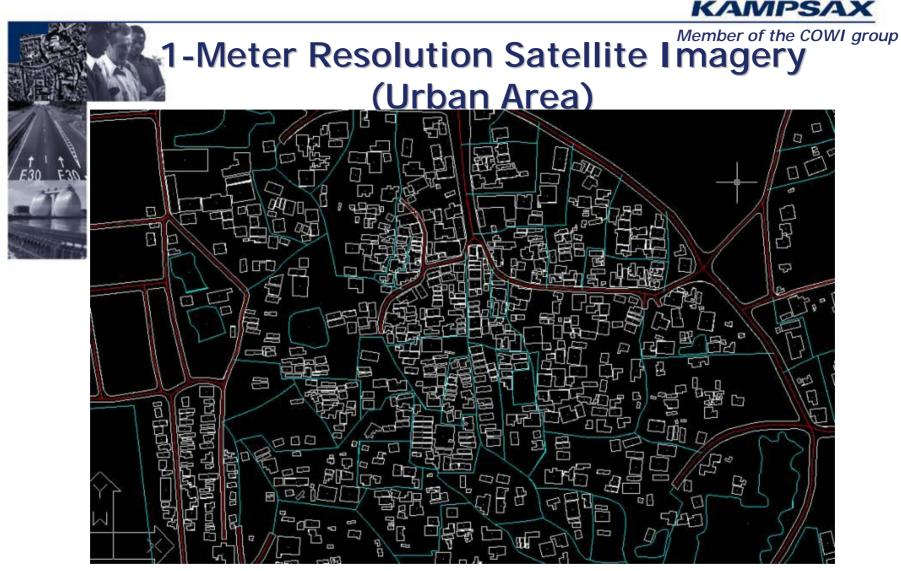
Aerial Triangulation Adjustment, Digital Terrain Model, Orthophoto Production for Danish Digital Orthophoto and Ordnance Survey Great Britain



## **ROAD PROJECT, DENMARK**



	AREA	•	410 KM
L	SCALE	0. 0.	1:5000



Mapping for part of about 60 Indian Towns for Mobile Telephone Company

KIL also contributed for design of Mapping Specifications

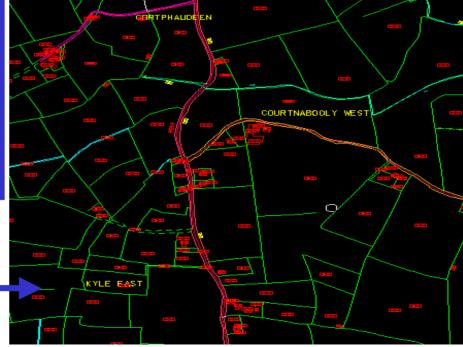


#### **Ordnance Survey Ireland**

Mapping of Ireland on 1:5,000 mapping Scale, The interesting part of this project is that, we have following references for mapping except world class specification provided by client.

Photography Information		1:40,000	Late: t	
Old Raster	1:2,500	100 yrs old map		
Series Map	1:50,000	Classification feature ider		
Final Product	1:5,000	(Latest & hi accuracy M all informat	ap with 🕳	







## **Ordnance Survey Ireland**

## **Project Description**

- <u>1:5000</u> scale mapping from color aerial images in the scale of <u>1:42000</u>.
- COWI-Kampsax to produce about 800 map sheets covering about <u>12000 sq km</u> over a period of <u>3 years</u>.
- Mapping to be based on old <u>1:2500 cadastral</u> <u>maps</u> available in raster form
- Real world changes are identified and captured from the imagery and features, which have <u>not</u> <u>changed like cadastral plot boundaries</u>, are traced off the old raster maps.

#### KAMPSAX

# Innovations at Kampsax India-New Production Methods

The need to maintain the shapes of features such as cadastral boundaries resulted in innovations at Kampsax India for development of new production method. The other reasons include:

- To make use of any <u>vector data previously</u> <u>produced</u>
- To <u>retain the shape of various features</u> as appearing in raster TIFF files
- To introduce <u>automation</u> in production flow thus making operators job easier

To achieve <u>consistency</u> in plotting



# **New Production Methods**

#### Step-1

- Input of Vector data of coarse accuracy
- 2D Digitizing of the raster TIFF files from scanned paper maps
- Most of the features are digitized; water bodies & buildings are avoided at this stage
   Step-2
- Carry out Automatic Terrain Extraction in SocetSet for the models falling in the map-sheet
- Obtain the result of DTM in TIN format





# **New Production Methods**

#### Step-3

- Automatic program merges Z value from TIN data with X,Y values from 2D digitized file
- The Z value of corresponding X, Y points is obtained from the functional library provided in SocetSet

Step-4

• 3D vector data so obtained is now ready for Positional Accuracy Improvement



# 

# **New Production Methods**

#### <u>Step-5</u> Add links based on t

- Add links based on the displacement provided between vector data and 3D stereo model
- Generate triangles automatically by in-house program
- Run program for Positional Accuracy
  Improvement
- Repeat step 3 for improved Z accuracy
  <u>Step-6</u>
- Run smoothening filter for heights to remove distortions





# 

# **New Production Methods**

## Step-7

- Multi Coding of the features
- Carry out 3D digitization for the remaining features

#### Step-8

Carry out quality check for accuracy
 (Planimetry & Height)

#### KAMPSAX

Member of the COWI group

## PAI (Positional Accuracy Improvement)

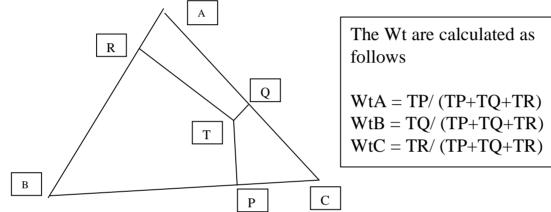
- This tool is designed for OSi project to improve the absolute accuracy within the range of 1 meter.
- Positional Accuracy Improvement (PAI) is a kind of transformation of the data in which the following accuracy must be with in the limits
  - **1. Relative accuracy**
  - 2. Absolute accuracy
  - 3. Geometric fidelity
- This is achieved through triangle based transformation approach



#### KAMPSAX



# PAI (Positional Accuracy Improvement)



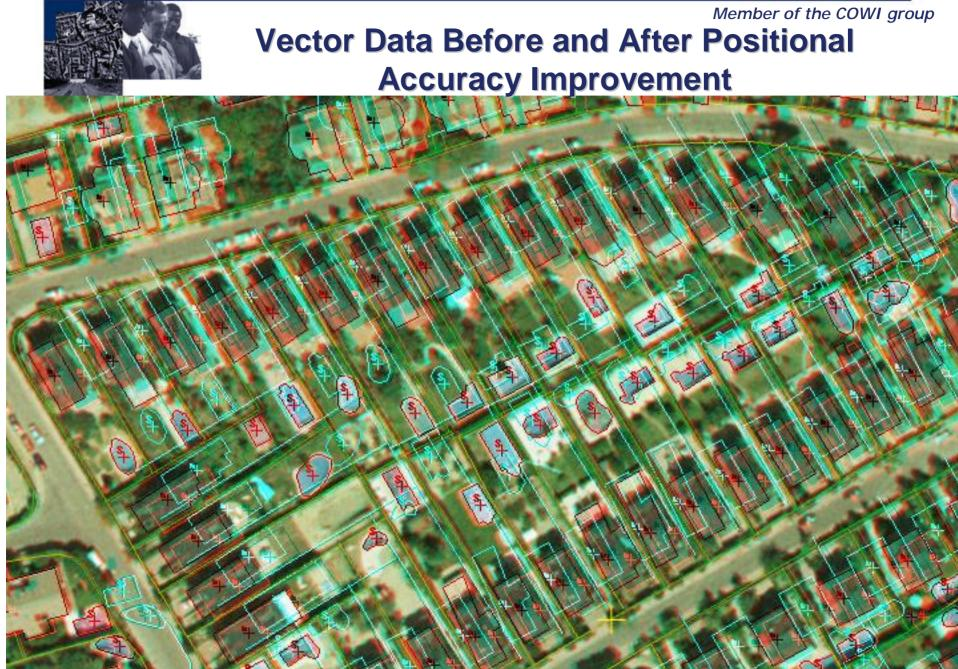
The most important out come of PAI is that it improves the absolute accuracy without disturbing fidelity of objects, there by it maintains the topology.

For this above process we use auto correction program to maintain the geometrical fidelity











# New Areas

- 3D City Modelling
- Preparation of True Orthophotos
- Compatibility with LIDAR Data
- Web Based Geo-Spatial Data Applications
- Real Time Location Based Services
- Satellite Imagery including Stereo Satellite Data Processing



#### **Research & Development**

- Monitoring latest technology trends, forecasting and adopting state-of-art process and technology
- Reliance on in-house software development
- Increasing productivity through automation
- developing software tools for better quality control
- Adopting best practices on advise of clients as part of co-creation of values



30 F30



# STRENGTHS

- Technical support COWI with 40 years mapping & GIS experience
- Detailed Project References
- Fully trained photogrammetric operators
- Backing of financial institution (IFU)
- ISO 9001 Quality procedures in place
- In-house Training School
- Low cost high quality output
- Experience in working on variety of Software





## Largest Photogrammetric facility in 3 shifts





# India in the 3D era






Member of the COWI group



# India in the 3D era









### Oct 2004 : KIL Completes 10 years





Visit of Deputy Prime Minister and Minister for Economics and Business Affairs, H.E. Mr. Bendt Bendtsen to KIL on Oct 14