GIS-GPS Integrity

Presented by

Girish Jain

&

Amit Bansal

Elcome Technologies Private Limited

A-06, Infocity, Sector 34, Gurgaon- 122002 Ph: +91-124-5122222, Fax: +91-124-5122200

E Mail: etpl@elcometech.com

Field Survey-GIS Integrity

Field Survey application

- Measurements
- Data collection
 - Spatial data
 - Attribute data

GIS and CAD

- Processing
- Visualization
- Management
- Analysis
- Display of geographic knowledge
- Cartography
- Cadastral Mapping
- •Engineering Survey
- •Land Management

Types of Data

• Remember definition...spatially referenced data

• 1. Spatial

• x,y,z or latitude and longitude of Land parcel

• 2. Non-Spatial

• owner, status, personal details, tax details etc.

Field Surveying sensors

GPS/TPS are preferred over Conventional Method

- Collect Non Spatial data along with Spatial Data
- High Accuracy
- Flexiblity for different map scales
- Access to special onboard applications like stakeout
- Digitized Data
- Easily Transferable
- Secure
- Easy to Maintain

Why integrate Map with Attributes



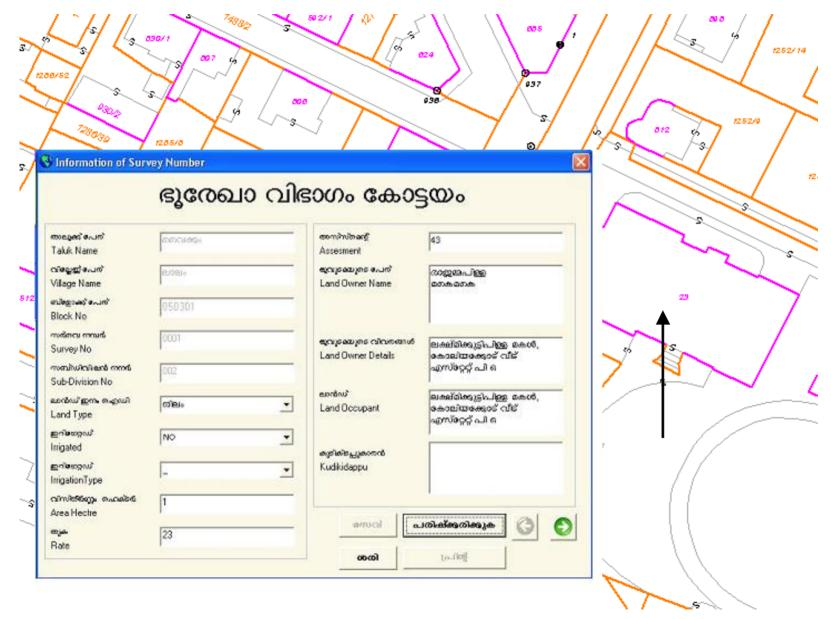
Benefit













Present Situation in Landrecords

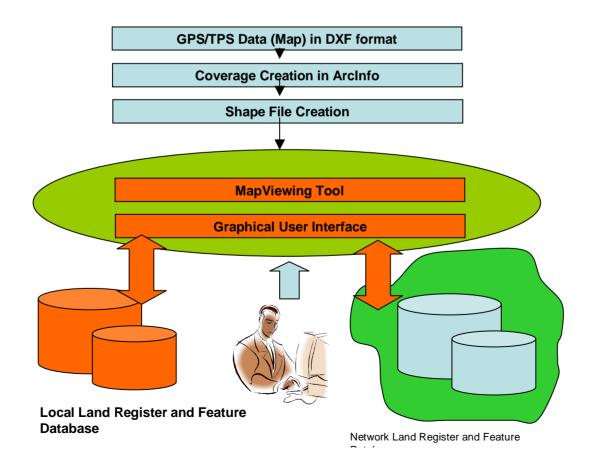
- Many of the Landrecords department still uses old conventional techniques.
- Almost every one uses Plane tabling.
- Many of them have already or are switching to modern techniques such as Total Station, GPS and photogrammetry.
- Currently Total Stations are widely used.
- A very few uses GPS and Photogrammatery.
- Everyone has database either on papers or digital but not linked



A case study on Land Records, Trivandrum New Technology But is it really New!

- Sensors
 - Total Stations
 - GPS (Global Positioning System)
- Mapping Software.
- GIS Software.
 - Customised ELGIS software
- Local Language Software.
 - Thoolika fonts
- Attribute management Data Base Engine.
 - Microsoft Access
- Automatic register creation
 - Customised solution

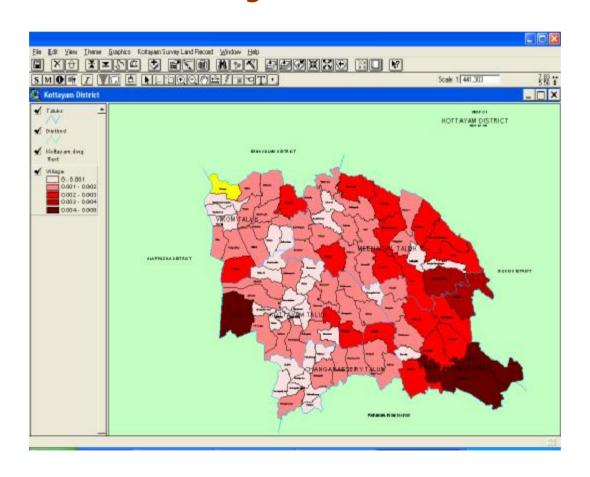
ELGIS is a GIS based customized solution for Land Records which works in local language(Malyalam) linking Land register data(data base) with Revenue maps



User Name and Password protection

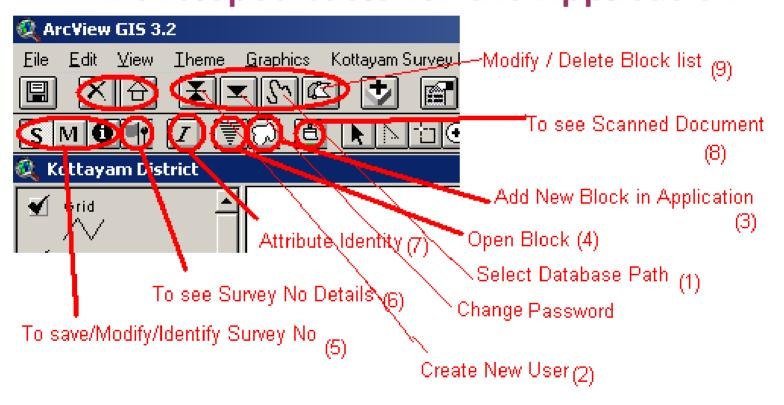


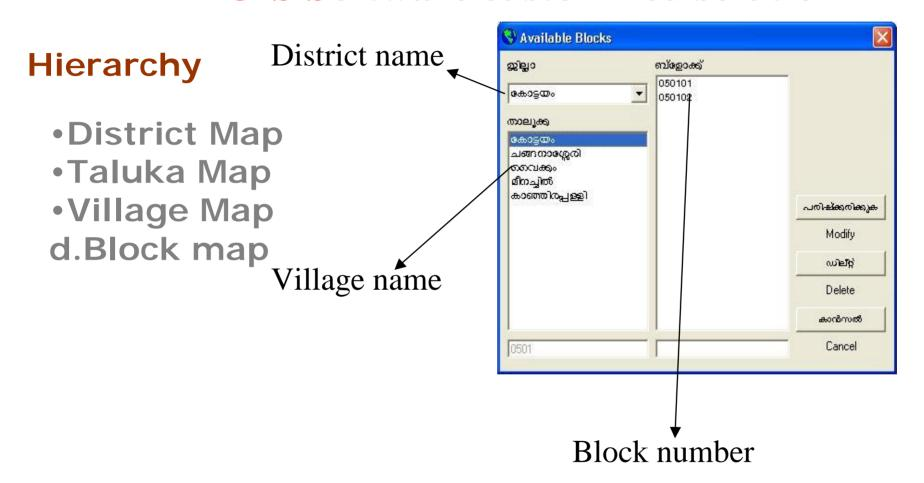
ELGIS Software customized solution ELGIS very first look



Kottayam district of Kerala

ELGIS Software customized solutionDeveloped tools for the Application



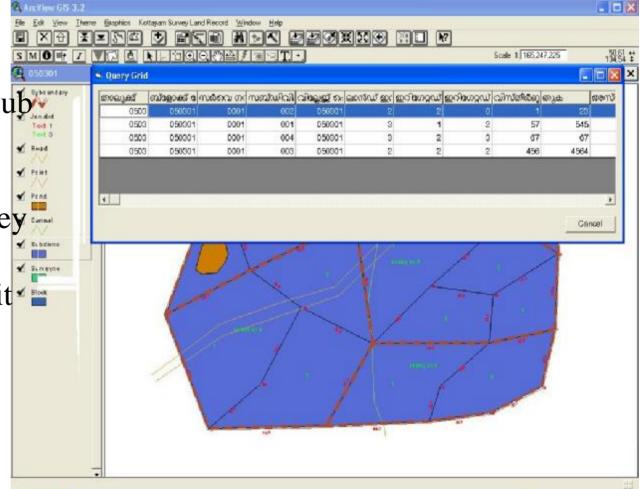


Add New Block to the Application

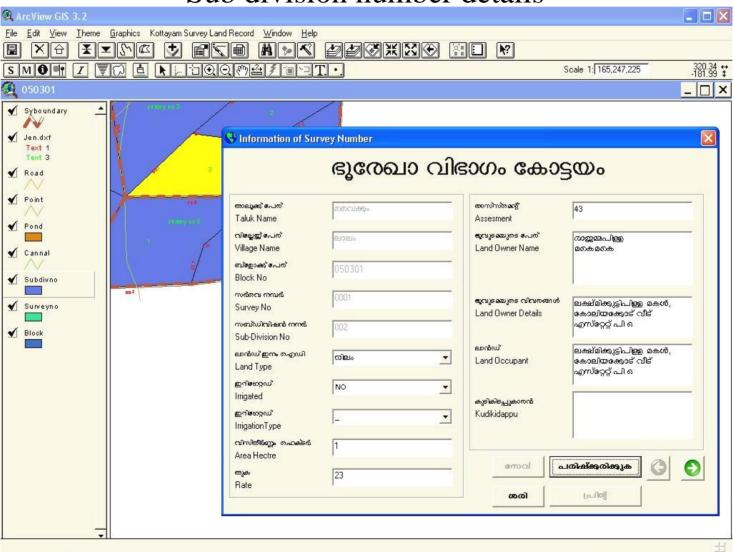
Survey Number details

One survey number can
Contain more than one sub
Divisions numbers

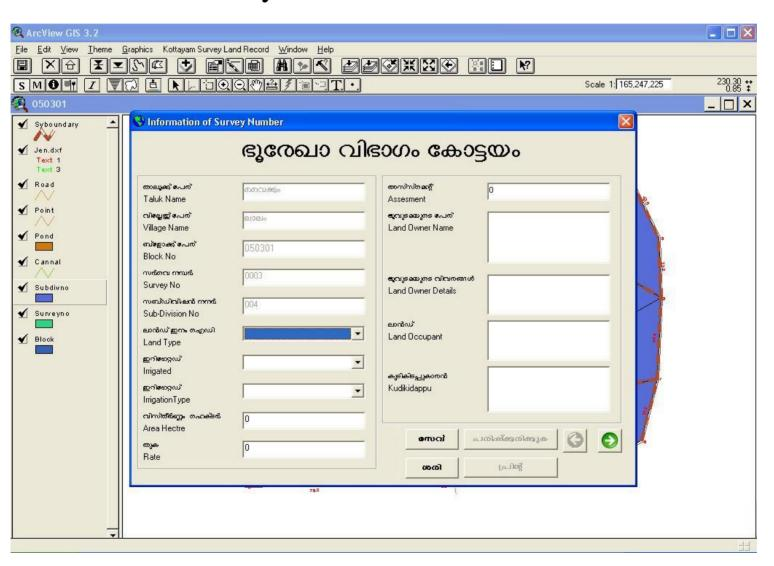
Single click on any survey Number will give list of All subdivisions within it



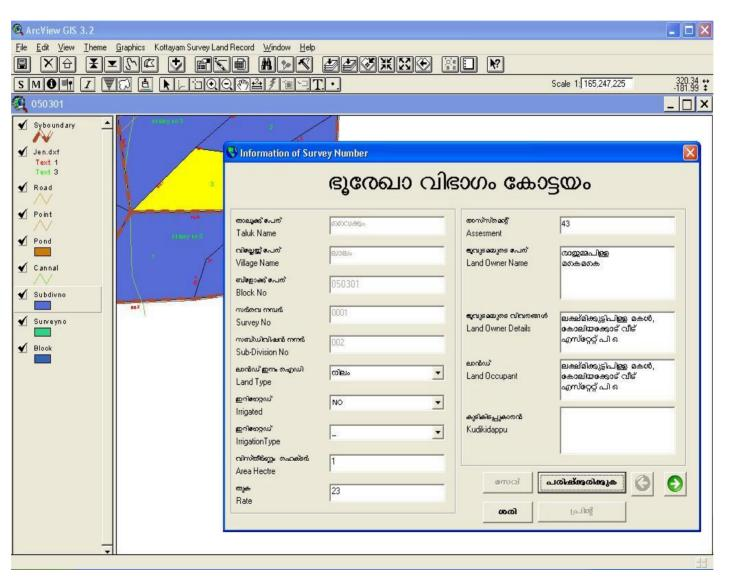
Sub division number details



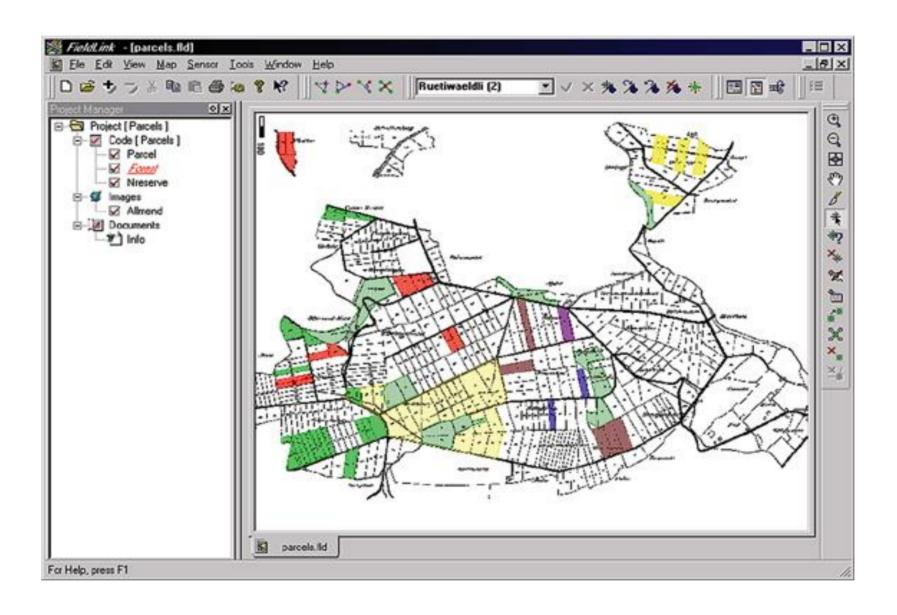
Add new survey number/sub division number details



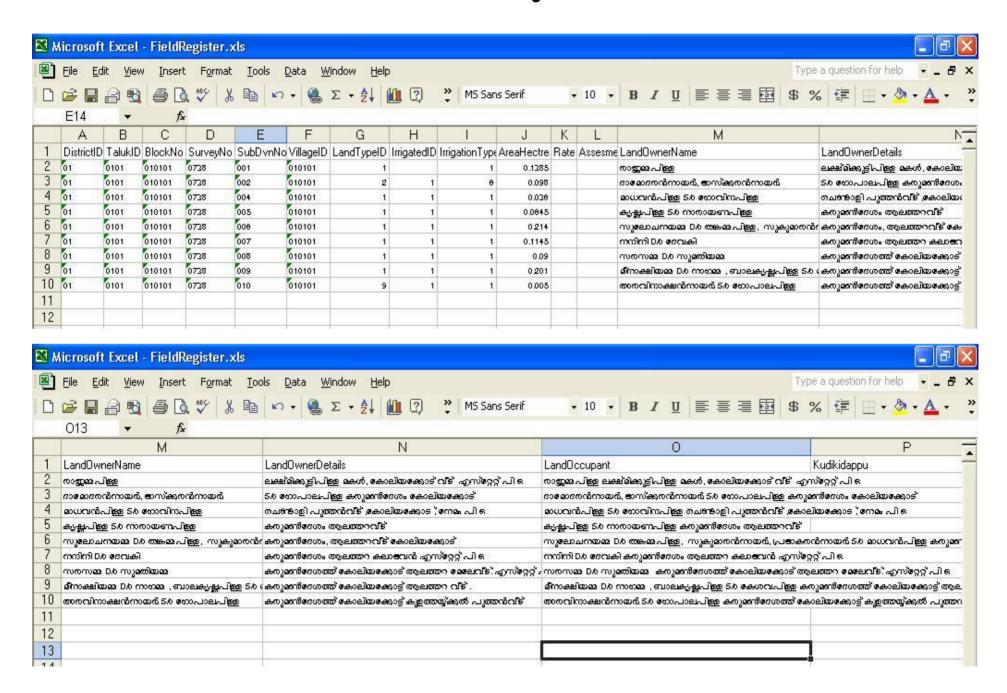
Modify or delete existing data



Final GIS intelligent Map

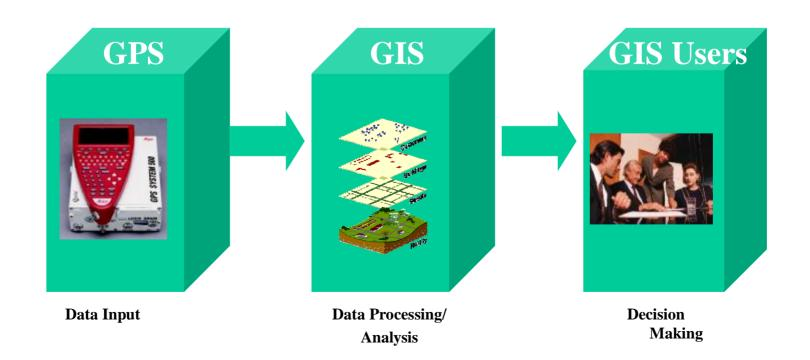


Database in Malyalam



Issues: Gap Between FieldWork -Office Work

- Data Compatibility between GIS Systems and GPS/TPS
- Different Manpower for Field Operation and Office Work.
- Unable to correlate with Field work
- Not really helpful for Existing Data/ Map Update
- Graphical Data not available in Field



Requirement

- Bridge Gap Between GIS work done in office environment and Field Operation-Bringing GIS and GPS/TPS Closer
- To Visualize, Edit, Manage and Analyze the data and Attributes right in the field at the time of data collection

Solution/objective


- Designing and development of Real time interface between Field sensors and GIS environment
- Should be portable
- To be used by surveyors
- Useful for decision makers

• Features:--

- Support various field sensors like GPS/TPS and others
- Create/Edit Point, Line, Polygon for mapping
- Navigation
- GIS attribute collection with mapping
- Should have all surveying features
- Should be complete in itself with no further data processing required afterwards

MobileMatriX

- Milestone on road to bring GIS into Field
- Built Around ESRI Arc Object Library
- Combine GIS, GPS and TPS on one Mobile Platform

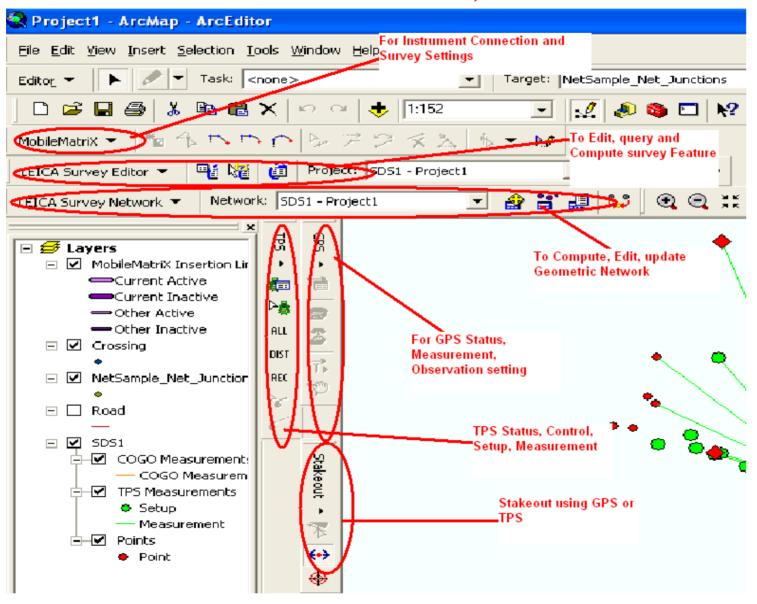


Mobile Matrix- Features

- GPS/TPS Interface with GIS
- Mobile Mapping using GPS/TPS
- Field Operation like Free Station, Resection
- Navigation Stakeout
- Land Management -Split Tool with Area/Line/Offset
- Copy Feature
- Move Vertices to Reference Line
- Examine Tool
- Coordinate Manager
- + ArcMap Features & Customization

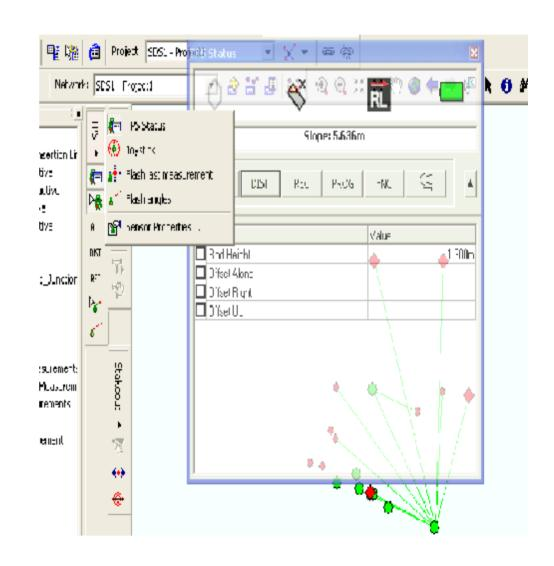


User Interface: Tools, Window



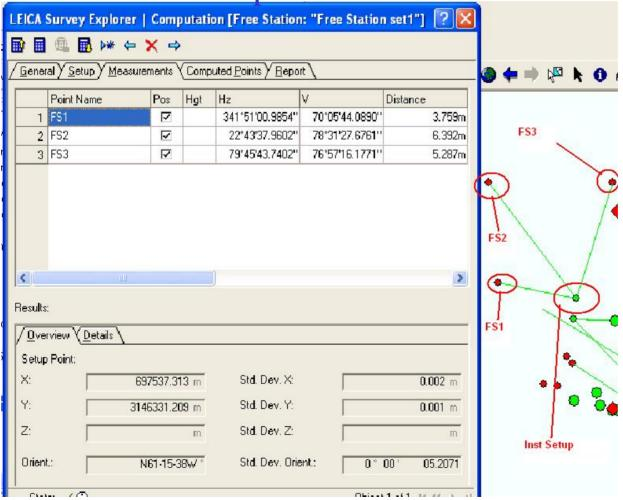
TPS Interface

- Interface with TPS
- Supports Automatic TPS
- Full Control of TPS at Software(Meas, Rec, Joystick)
- Status Window shows Measurement Mode, Battery Status etc.

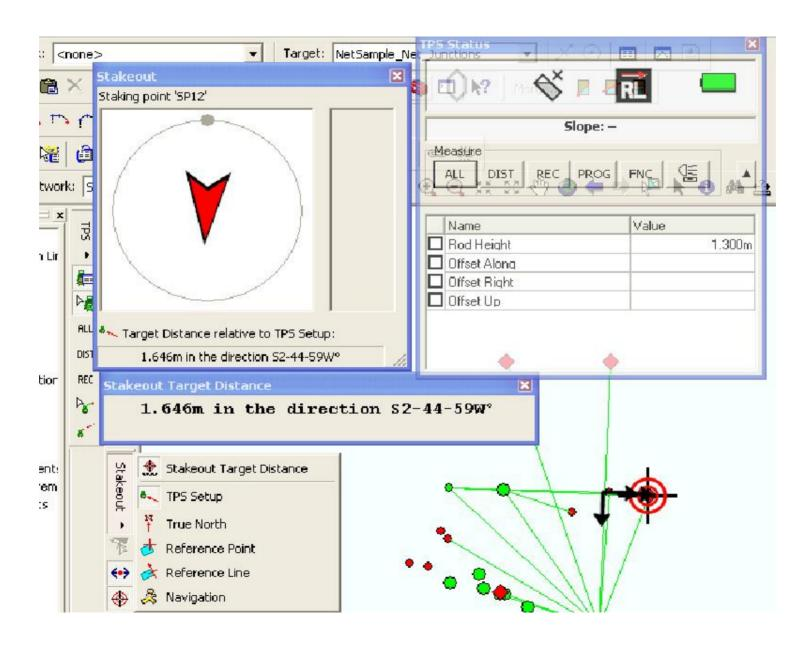


Free Station/ Resection

• Instrument Setup- At Unknown Location

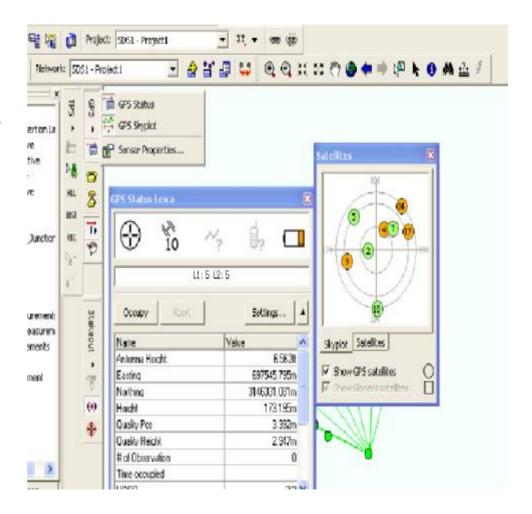


TPS Stakeout



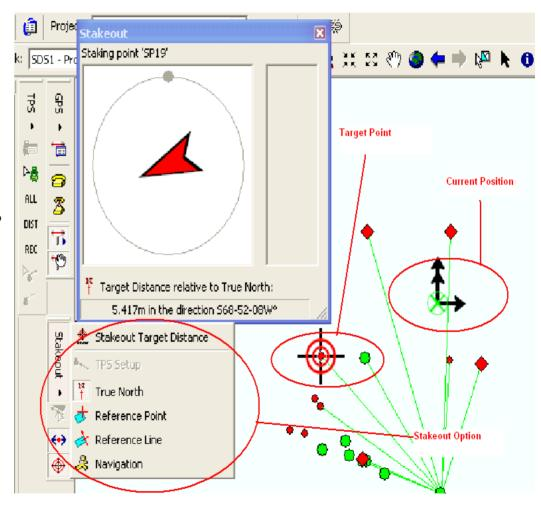
GPS Interface

- Supports NMEA
 Messages to Integrate with
 any Standard GPS
- A GPS Status window shows Position, Satellites in view, quality and Measurement Button etc



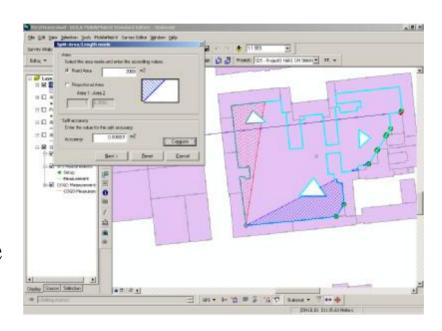
GPS Stake Out

- Current Path
- Reference Line
- Graphical Window
- Display Current Position, Target on screen

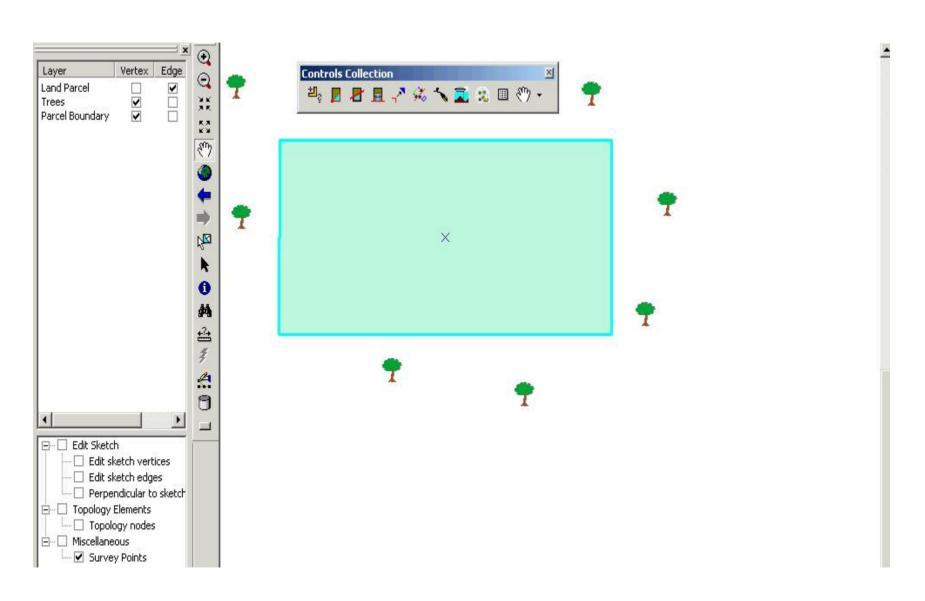


Land Management -Split Tool with Area/Line/Offset

- •Split with Area
- •Split the Polygon (Land Parcel) by defining Area/Ratio
- •Define Attributes of new Feature

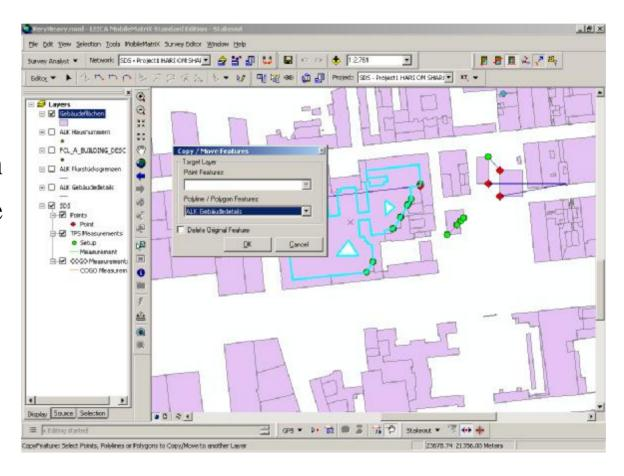


Demonstration-Split Tool



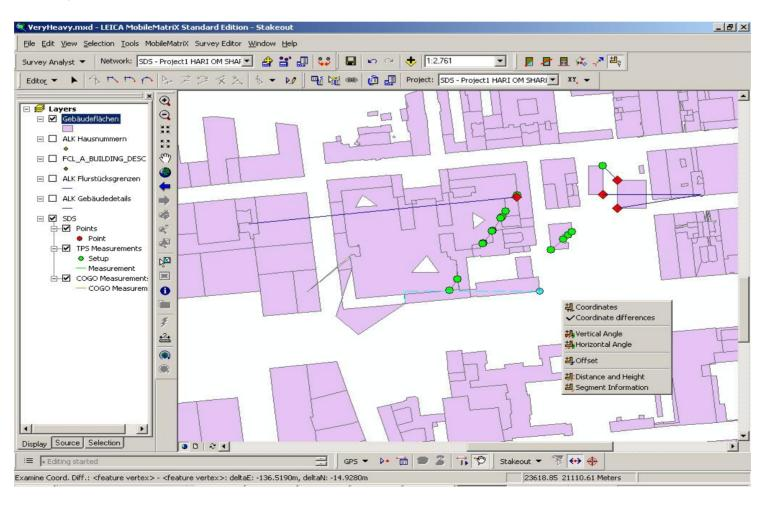
Copy Feature

- Copy/Move One layer to another layer
- Polyline to Polygon
- Polygon to Polyline



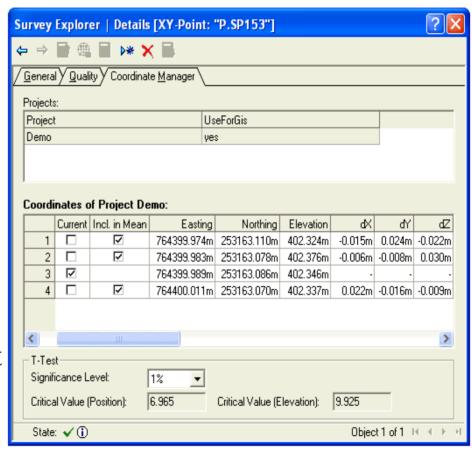
Examine Tool

• Extract geometrical properties of Segments and vertices of Polygon or Polyline



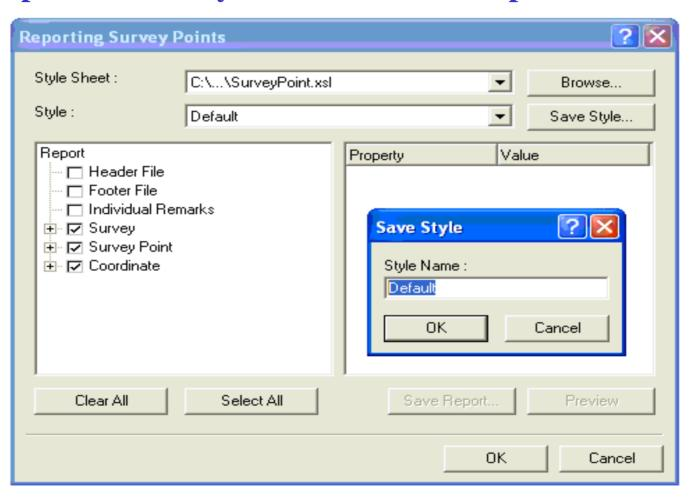
Coordinate Manager

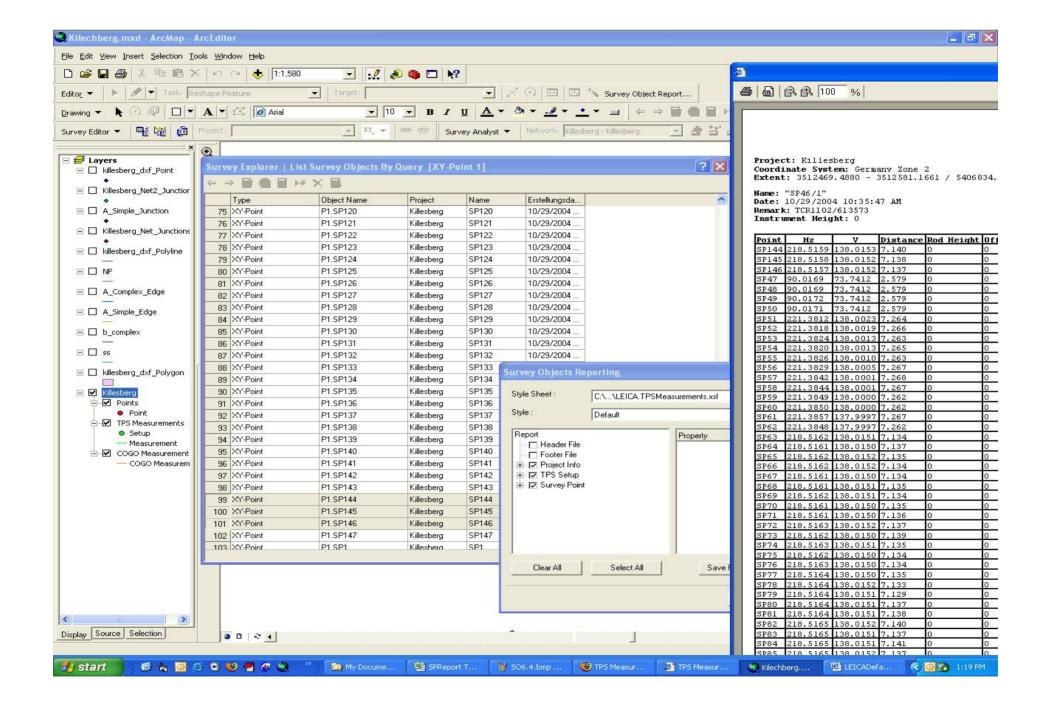
- To store more than one coordinate within one Survey Point
- Use Mean Value
- Selected Coordinate
- Delete Coordinate
- Graphical Representation of repetitive measurement



Survey Object Reporting

Generate report for Survey Points and their respective Coordinates





MobileMatriX Application Domain

- Disaster Management
- Urban Mapping/Planning
- Energy-Oil, Gas Pipe Lines
- Remote Sensing
- Utilities-Sewerage and Telecom
- Watershed
 Management/Ground Water
- Railway/Rural Road Mapping
- Rural Cadastral
- Military and
- Education



Thank You