Integrated Land-Use Management for Sustainable Development

Prof. Stig Enemark
President of Resident of Resident of Resident of Resident Open Resident Prof. Prof.

JOINT FIG COMMISSION 3, UN-ECE CHLM WPLA WORKSHOP ON INFORMAL SETTLEMENTS
SOURCE, 28-31 MARCH 2007

The content



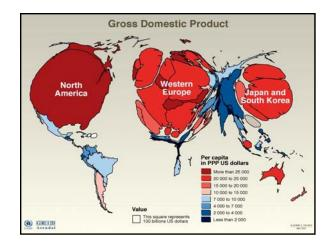
- Informal settlements is a key issue on the UN-agenda for fighting. But it is also an issue for many developed countries in terms of informal urban development.
- The land management paradigm drives systems dealing with land rights, restrictions and responsibilities to support sustainable development.
- Systems of planning control varies between the European countries according to their cultural background.
- The concept of Integrated Land-Use Management attempts to combine land policies, land information and planning control. Key aspects are decentralisation, comprehensive planning and public participation.
- Establishment of such mature systems is also the key to preventing and legalising informal urban development.

The global agenda

World total population 6.5 billion
 Urban living 3.2 billion

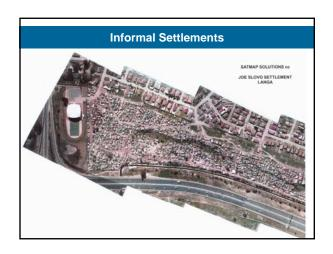
Slum dwellers 1.0 billion; 1.4 billion in 2020

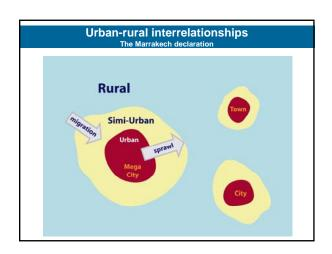
- One of every three city residents live in inadequate housing with no basic services.
- MDGs Goal 7 target 11 states that lives of at least 100 million slum dwellers must be improved by 2020

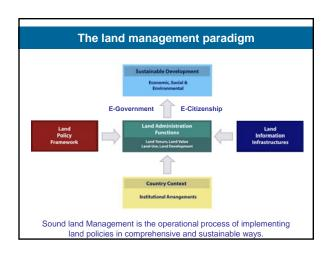




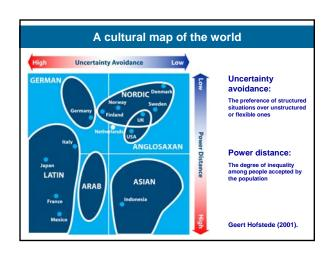








Lack of an integrated approach In many countries there is a tendency to separate land tenure rights from land use rights Planning and land use control is not linked with land values and the operation of the land market. This may be compounded by poor management procedures that fail to deliver required services. This reveals a much deeper problem: the failure to treat land and its resources as a coherent whole. Many countries in Europe are facing problems in this regard and with regard to informal urban development.

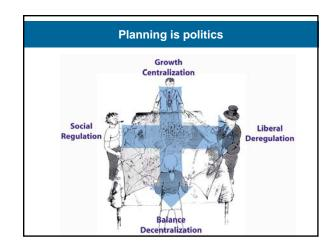


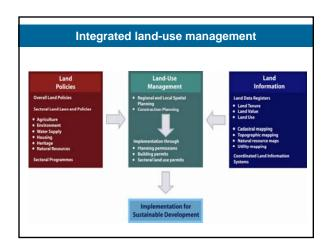


Major traditions of spatial planning in Europe The regional economic planning approach Spatial planning as a policy tool to pursue wide social and economic objectives, especially in relation to disparities in wealth, employment, and social conditions between different regions of the country (France) The comprehensive integrated approach Spatial planning is conducted through a systematic and formal hierarchy of plans at central, regional, and local level (Denmark, the Netherlands). The land use management approach Planning as a technical discipline which a focus on the control of change of use of land (UK - town and country planning) The urbanism approach Key focus on architectural flavour and urban design (Mediterranean countries).

Spatial Planning Systems - The European Perspective				
	Close (there is a close relationship between the objectives of the system and what happens in practice)	relationship between the objectives and the reality		
Discretionary (Departures to plans can be made)	UK			
Moderate (Mechanisms exist for departures to plans to be made)	Denmark Finland Ireland Netherlands	Belgium Portugal		
Committed (no discretion for decisions to be made contrary to plans and policies)	Austria France Germany Luxembourg Sweden	Greece Italy Spain		

Political decision			
Development	Desirable	Undesirable	
Conform to adopted planning regulations	Permission	Prohibition	
Does not conform to planning regulations	Adjustment	Refusal	

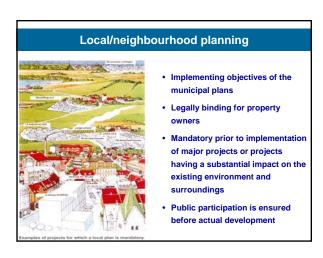


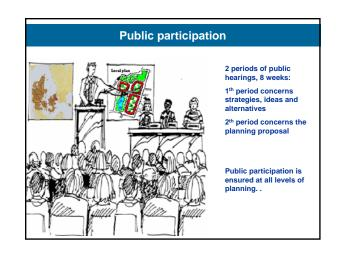




Diversity of local level authorities in Europe					
Member State	Type of local authority	Number	Average population		
France (Metropole)	Communes	36,558	1,550		
Luxembourg	Communes	118	3,300		
Österreich	Gemeinden	2,300	3,000		
España	Municipalities	8,077	4,800		
Deutschland	Gemeinden	16,040	5,000		
Italia	Comuni	8,102	7,000		
Suomi-Finland	Kunnat/Kommuner	454	11,000		
Belgique-België	Gemeente/Communes	589	17,000		
Danmark	Municipalities	275	20,000		
Nederland	Gemeentes	647	23,000		
Sverige	Kommuner	288	30,000		
Portugal	Cámaras	305	34,000		
Ireland-Éire (2)	Districts	88	40,000		
United Kingdom	Districts	483	119,000		
Ellas (3)	Prefecture	54	190,000		











From Cadastre to **Holistic and Pro Poor Land Management**


- Holding of rights to lands
- Economic aspects of land
- Control of land use and land development

Administering the people to land relationship through

- Land Policy Land Management Good Governance

Building the capacity to deal with this





Thank you ior your attention