Land Governance in support of the Global Agenda

The Role of Land Professionals

Prof. Stig Enemark

FIG President 2007-2010 Aalborg University, Denmark

AfricaGEO, Developing Geomatics for Africa, Cape Town, 30 May - 2 June 2011

Where are we heading?

Three major trends:

- From Measurement to Management
 - From land surveying to land management.
- From Cadastre to Land Governance
 - From security of tenure to governance of the people to land relationship
- From Local to Global
 - Surveyors have a key role to play in contributing to the global agenda

Where are we heading?

Is the role of the Surveyors changing?

Yes!

From land surveying to land management

From land surveyors to land professionals

The big swing

From Measurement

Surveyors will still be high level experts within measurement science, but due to technology development the role is changing into managing the measurements

To Management

Surveyors will increasingly contribute to building sustainable societies as experts in managing land and properties

The Land Professionals

Positioning infrastructures

Versus traditional Geodetic Datum

Enables description of position as latitude, longitude and height and underpins all geo-spatial data;

- Characteristics:
 - o Coverage: from local to national or continental
 - o Measurement: from ground-based to GNSS
 - o Data management: from analogue to integrated in SDI

Positioning infrastructures are the only truly global infrastructure underscoring capture and management of spatial data world wide

Source: Matt Higgins, Washington, 2009

A global land management perspective Sustainable Development Economic, Social & Environmental Effective Land Use Management Efficient Land Market Land Institutional Cadastral and Topographic Data Geospatial Data Infrastructures **Policies** Framework Land Tenure: Allocation and security of rights in lands; legal surveys of boundaries; transfer of property; Assessment of the value of land and properties; gathering of revenues through taxation; Control of land-use through adoption of planning policies and land-use regulations at various levels; Building of new infrastructure; implementation of construction works and the change of land-use

Land administration

Land Administration Systems provide the infrastructure for implementing land policies and land management strategies in support of sustainable development.

A "state of the art" book – rather than a text book

Williamson, Enemark, Wallace and Rajabifard 487 pages - ESRI Press Academic, 2010




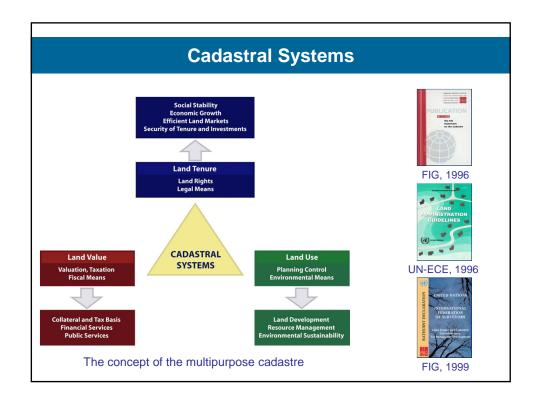
TABLE 1.1 - TRADITIONAL BENEFITS OF LAS Support for part of the control of the c

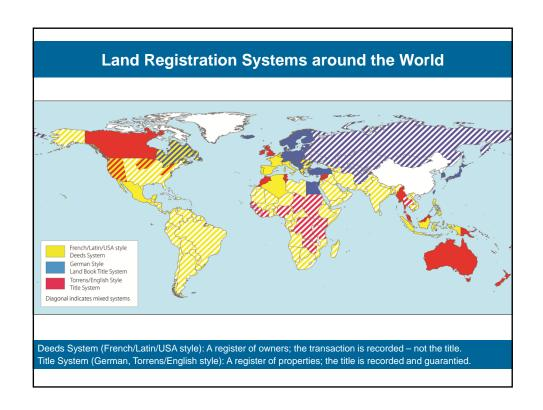
Where are we heading?


- From Measurement to Management
 - From land surveying to land management.

From Cadastre to Land Governance

- From security of tenure to governance of the people to land relationship
- From Local to Global
 - Surveyors have a key role to play in contributing to the global agenda




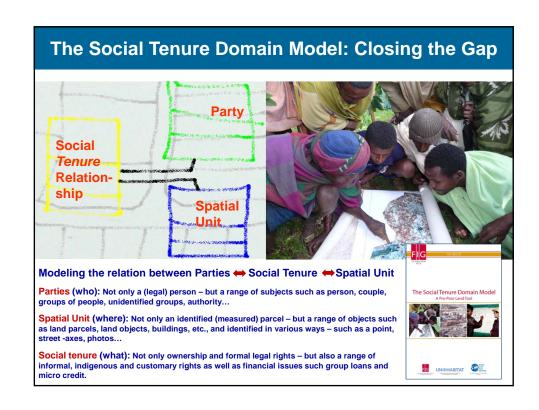





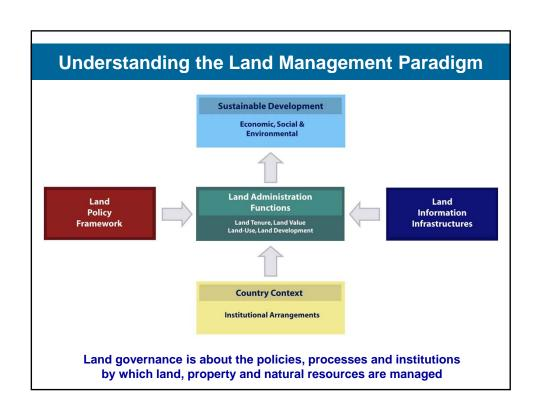
Limitations of Formal Cadastral Systems

- More than 70 per cent of the land in many developing countries are outside the formal systems of land registration and administration
- This relates especially to informal settlements and areas governed by customary tenure
- Traditional cadastral systems do not provide for security of tenure in these areas.





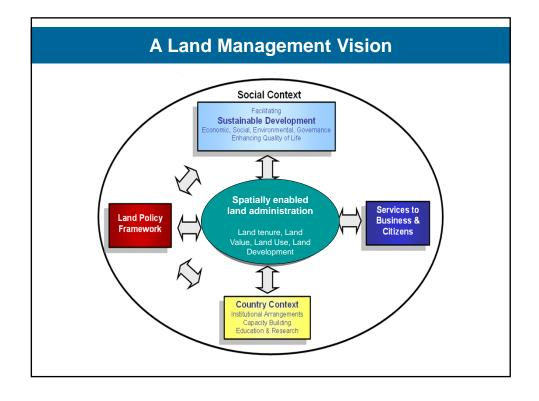






- Sustainable and locally responsive: It balances the economic, social, and environmental needs of present and future generations, and locates its service provision at the closest level to citizens.
- Legitimate and equitable: It has been endorsed by society through democratic processes
 and deals fairly and impartially with individuals and groups providing non-discriminatory access to services.
- Efficient, effective and competent: It formulates policy and implements it efficiently
 by delivering services of high quality.
- Transparent, accountable and predictable: It is open and demonstrates stewardship
 by responding to questioning and providing decisions in accordance with rules and regulations.
- Participatory and providing security and stability: It enables citizens to participate
 in government and provides security of livelihoods, freedom from crime and intolerance.
- Dedicated to integrity: Officials perform their duties without bribe and give independent advice
 and judgements, and respects confidentiality. There is a clear separation between private interests.

Adapted from FAO, 2007



Place Matters

Everything happens somewhere

"If we can understand more about the nature of "place" where things happen, and the impact on the people and assets on that location, we can plan better, manage risk better, and use our resources better."

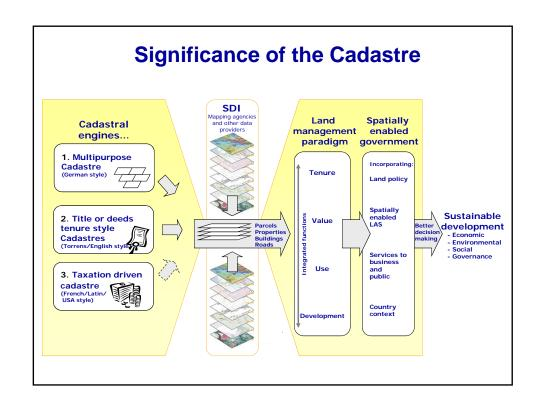
Location Strategy for United Kingdom, 2008

"Heading toward spatial enabled society"

Spatially Enabled Government

A spatially enabled government organises its business and processes around "place" based technologies, as distinct from using maps, visuals, and webenablement.

The technical core of Spatially Enabling Government is the spatially enabled cadastre.



The Role of FIG

FIG intend to play a strong role in building the capacity to design, build and manage Land Governance systems in support of the Global Agenda

"Building the capacity for taking the land policy agenda forward in a partnership with the UN-agencies and the World Bank"

Where are we heading?

- From Measurement to Management
 - From land surveying to land management.
- From Cadastre to Land Governance
 - From security of tenure to governance of the people to land relationship
- From Local to Global
 - Surveyors have a key role to play in contributing to the global agenda


Current FIG policies

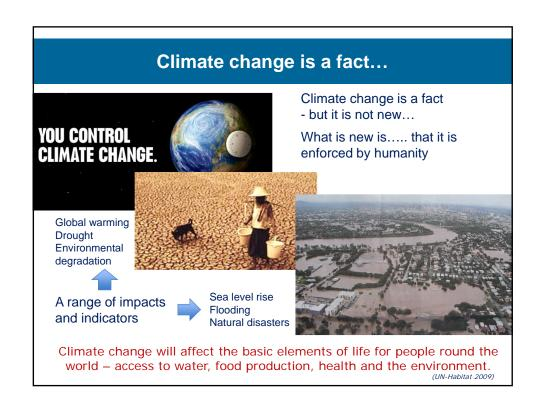
Do Surveyors have a role to play in the global agenda?

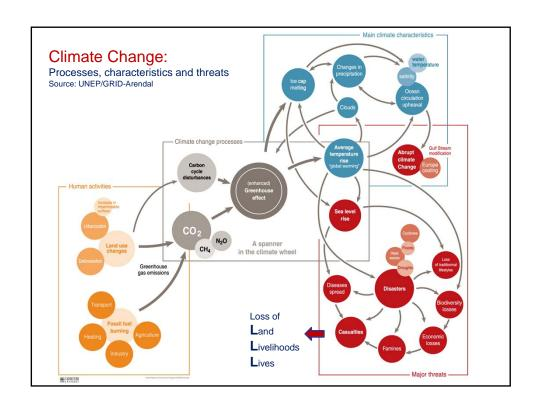
Yes!

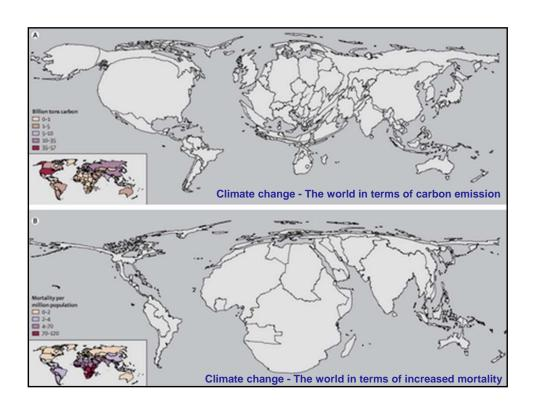
Simply, no development will take place without having a spatial dimension

And no development will happen without the footprint of the surveyor









Addressing the Challenge

No matter the inequity in terms of emissions and climate change consequences..... there is a need to develop relevant means of adaptation to climate change in both the rich and the poorer countries.

Poverty reduction is - in itself - a means of adaptation to climate change

Sustainable and integrated land-use management is another means

Land Governance and Climate Change

Sustainable Land Administration Systems should serve as a basis for climate change mitigation and adaptation as well as prevention and management of natural disasters.

Incorporating climate change into current land policies

Adopting standards for energy use, emissions, carbon stock potential,...

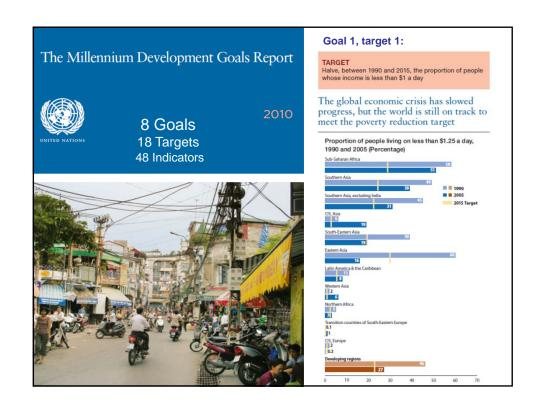
Identifying prone areas (sea level rise, drought, flooding, fires,...)

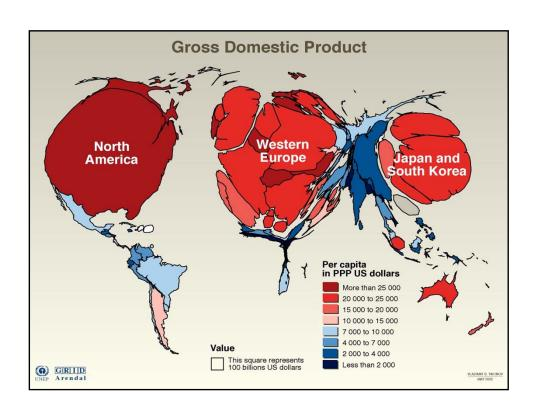
Controlling the use of land in relation to climate change and disaster risks

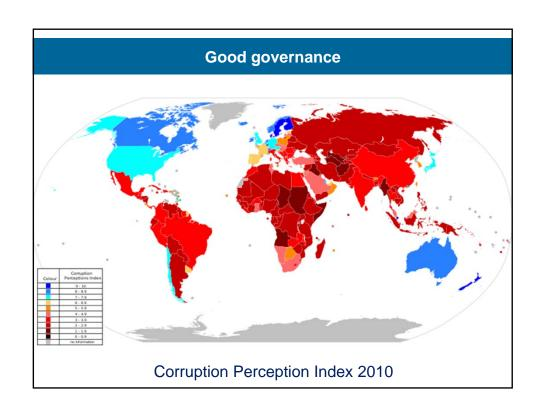
Introducing carbon footprint assessments in relation to land use developments

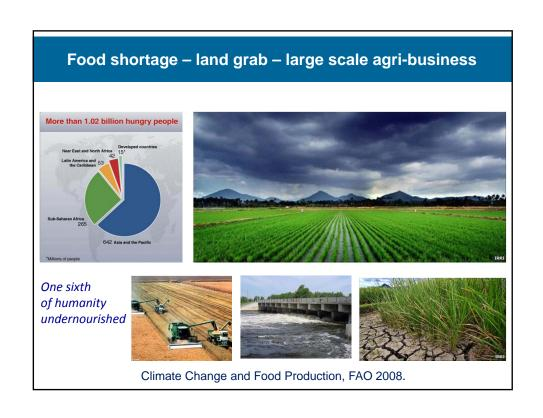
Controlling building standards and emissions in relation to climate change

Improving resilience of existing ecosystems vulnerable to climate change









Urban Growth – sustainable cities

	1950	1975	2007	2025	2050
World Urban Population (million)	737	1,518	3,294	4,584	6,398
Percentage	29.1%	37.3%	49.4%	57.2%	69.6%
More Developed Region (million)	427	702	916	995	1,071
Less Developed Region (million)	310	817	2,382	3,590	5,327

Source: World Urbanization prospects, UN, 2008



Close to 1 billion people, or 32 per cent of the world's urban population, live in slums in inequitable and life-threatening conditions, and are directly affected by both environmental disasters and social crises, whose frequency and impacts have increased significantly during the last few decades.

Planning Sustainable Cities UN-Habitat, 2009

It is all about:

People, human rights, engagement and dignity
Politics, land policies and good governance
Places, shelter, land rights, and natural resources
and Power, decentralisation and empowerment







Facing the Global Agenda



Good Land Information and Good Land Governance is fundamental for:

- Coping with Climate Change
- Meeting the Millennium Development Goals, and
- Achieving Sustainable Development

Land Information....Geo-information ...creates a strong foundation Source: ESRI ...for sustainable action

The Role of FIG

Professional Development

 Global forum for professional discussions and interactions through conferences, symposia, commission working groups,

Institutional Development


 Capacity building through task forces and institutional support for educational and institutional development at national level

Global Development

- Cooperation with the UN agencies, FAO, UN-HABITAT and World Bank, and sister organisations through Joint Board of Geospatial Information Societies.

Information and Communication

- Website, annual review, publications - WWW.fig.net

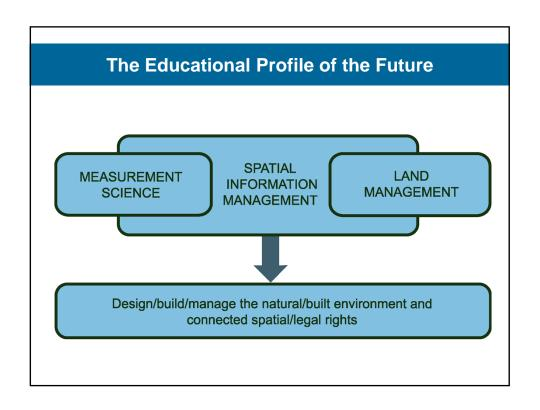



The Role of Land Professionals

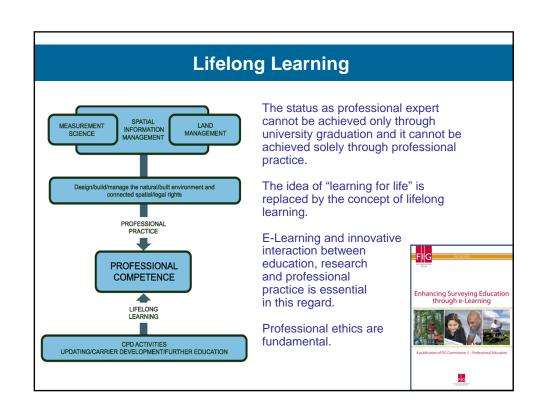
Dealing with the land issue will require skills in the following areas:

- High level geodesy models to predict future change
- Modern surveying and mapping tools to support management and implementation
- Spatial data infrastructures to support decision making on the natural and built environment
- Secure tenure systems and sustainable systems for land valuation, land use management and land development
- Systems for transparency and good governance

Land governance is an interdisciplinary and cross-cutting area mixing technical, natural and social science







Key Message

The importance of good land governance in support of the global agenda should be self evident- but this is not well understood by the public in general.

Land Professionals are custodians of enabling technologies and practices, and should take a lead role in:

- Explaining the role of good land governance to the wider public, and
- Facilitating action

This should also ensure that the land governance perspective, and land professionals, attract high-level political support and recognition.



