

FIG Policies - the big swing

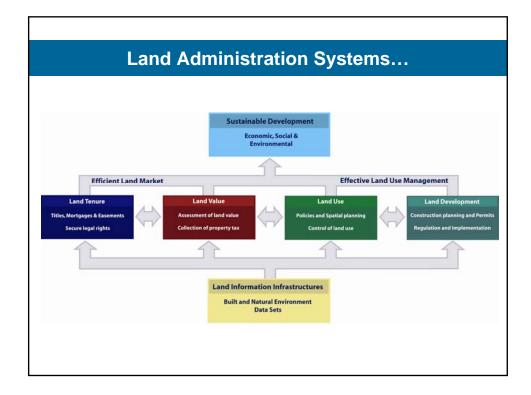
From Measurement

Surveyors will still be high level experts within measurement science, but due to technology development the role is changing into managing the measurements

To Management

Surveyors will increasingly contribute to building sustainable societies as experts in managing land and properties

The Land Professionals



Land governance

Land governance is about the policies, processes and institutions by which land, property and natural resources are managed.

This includes decisions on access to land; land rights; land use; and land development.

Land governance is about determining and implementing sustainable land policies.

Land Governance - The Big Challenges

Contributing to achieving the MDGs - towards development, security and human rights for all. This also include the big challenges of the new millennium:

- Climate Change
- Food Shortage
- Energy Scarcity
- Urban Growth
- Environmental degradation
- Natural Disasters

All these issues relate to governance and management of land



Land governance and management is a core area for surveyors – the Land Professionals. It will require:

- High level geodesy models to predict future change
- Modern surveying and mapping tools to support management and implementation
- Spatial data infrastructures to support decision making on the natural and built environment
- Secure tenure systems
- Sustainable systems for land valuation, land use management and land development
- Systems for transparency and good governance

Land governance is a cross cutting issue confronting all traditional silo-organised land administration systems.

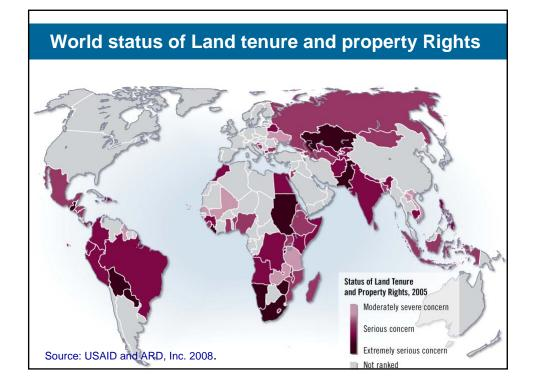



The UN Millennium Development Goals

Goal 1: Eradicate extreme poverty and hunger
Goal 2: Achieve universal primary education
Goal 3: Promote gender equality and empower women
Goal 4: Reduce child mortality
Goal 5: Improve maternal health
Goal 6: Combat HIV/AIDS, malaria and other diseases
Goal 7: Ensure environmental sustainability
Goal 8: Develop a Global Partnership for Development
The framework includes 18 targets and 48 indicators enabling the ongoing

monitoring of annual progress

Gross Domestic Product Western North Europe Japan and America South Korea Per capita in PPP US dollars More than 25 000 20 000 to 25 000 15 000 to 20 000 10 000 to 15 000 7 000 to 10 000 4 000 to 7 000 Value 2 000 to 4 000 This square represents 100 billions US dollars Less than 2 000 GRID UNEP Arendal

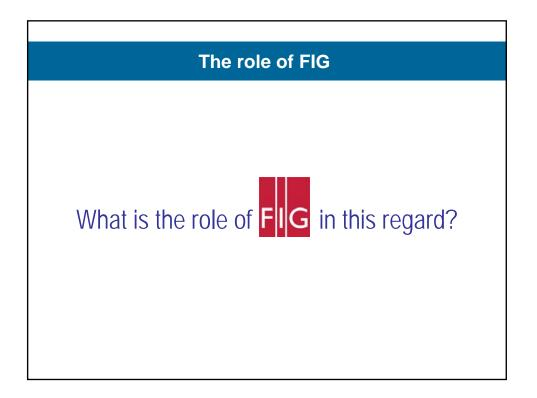












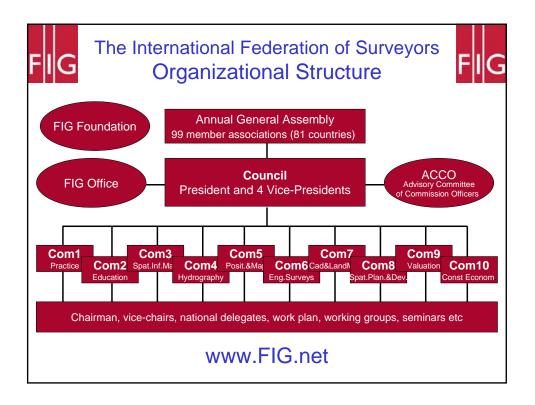




FIG President schedule June 2008 – June 2009

13-20 June FIG Working Week, Stockholm, Sweden

4-8 July, ISPRS Congress, Beijing, China 8-11 July, Hanoi, Vietnam, preparations for the FIG Regional Conference, Oct. 2009 28-31 July, Sydney, Australia, preparations for the FIG Congress, April 2010

9-15 September, FIG/FAO workshop and Com 7 Annual Meeting, Verona, Italy 17-19 September, CLGE Congress, Strasburg, France

15-17 October, SCS Annual conference, Dublin, Ireland

3-7 November, UN-Habitat WUF, Nanjing, China 10-14 Sydney, Australia, preparations for FIG Congress, April 2010 24-25 November, FAO EGM meeting, Rome, Italy

16-21 December, Rabat/ Marrakech, Morocco, preparation for FIG WW 2011

30 January-1 February, DdL Annual Meeting, Nyborg, Denmark

10-13 February, Map World Forum, Hyderabad, India 13-14 February, Survey of India, Delhi, India 18-18 February, Department of Surveying and Mapping, Kathmandu, Nepal. 26-28 February, FIG Commission 2 workshop, Vienna, Austria

9-11 March, Joint FIG/WB conference, Washington, USA 30 March- 3 April, UN-Habitat Governing Council meeting, Nairobi, Kenya

18-22 April GeoSibiria, Novosibirsk, Russia

2-8 May, FIG Working Week, Eilat, Israel 23-27 May, PCGIAP Workshop, Theran, Iran

15-19 June, GSDI-11 Conference, Rotterdam, The Netherlands 29 June-1 July, Arab Union of Surveyors, Beirut, Lebanon

The Role of FIG **Professional Development** - Global forum for professional discussions and interactions through conferences, symposia, commission working groups, Institutional Development - Capacity building through Institutional support for educational and professional and institutional development at national level Global Development - Cooperation with the UN agencies, FAO, UN.Habitat and World Bank, and sister organisations through Joint Board of Geospatial Information Societies. Information and Communication - website, annual review, publications FIG Office • - administration, finances,

Professional Development

Annual working weeks Hong Kong 2007 Stockholm 2008 Eilat 2009 Marrakech 2011

Biennial regional Conferences Costa Rica 2007 Hanoi 2009

FIG Congress every four years Sydney 2010

Commission work plans 10 technical commissions Interaction with national delegates

Commission working groups Interaction with national delegates

Commission workshops and seminars Especially Com 2, 3, 6, 7 and 9 has been very active in this regard Marrakech, 18-22 May 2011





Commission Work Plans – the heart and engine of FIG

Commission 1, Professional Practice

WG 1.1 Standards Network WG 1.2 Young Surveyors Network WG 1.3 Surveyors Changing Role in Society

Commission 3, Spatial Information Management WG 3.1 e-Government and e-Citizen WG 3.2 Spatial data Infrastructure

WG 3.2 Spatial data infrastructure WG 1.3 Multidimensional Aspects of Spatial Information Management

Commission 5, Positioning and Measurement WG 5.1 Standards, Quality Assurance and Calibration

WG 5.2 Reference Frame in Practice

WG 5.3 Integrated Positioning, Navigation and Mapping Systems

WG 5.4 GNSS - Global Navigational Satellite Systems

Commission 7, Cadastre and Land Management WG 7.1 Development of Pro-Poor Land management and Administration WG 3.2 Land Administration to Support Sustainable Development WG 3.3 Application of Innovative Technology in Land Administration



Institutional Development

Member support

FIG provide institutional support to help members to help building educational programs and their institutional basis And to help national agencies to build systems in surveying, mapping and land management

Latin America (regional institution) Europe, CLGE, European Council of Surveyors Francophone Countries Africa; Task Force. Asia (Nepal, India, Central Asia) Arab countries (Arab Union of Surveyors)

Task Forces

Guidelines on Institutional and Organisational Development

Previously: Mutual recognition; Code of Ethics; Now: Institutional and Organisational Development New: Spatial Enabled Society; Africa Task Force

Networks

Standards Young Surveyors







Global development partnership with UN-Habitat


Informal settlements

Traditional cadastral systems do not provide for security of tenure in informal settlements.

A more flexible system is needed for identifying the various kind of social tenure existing in informal settlements.

Such systems must be based on a global standard and must be manageable by the local community itself:

FIG cooperates with UN-Habitat, ITC and the World Bank to develop the STDM model that is design as a basic tool for poverty alleviation.



Information and communication

Web site

The key means of communication in a global organisation. An actual, factual, interesting, informative, updated, complete, accessible, source of information and knowledge.

Commission newsletters

Targeted information from the work of the individual commissions and their working groups.

President's letter Biannual communication President to President.

Annual review

Annual overview of the FIG activities presented in an easy accessible way.

Publications

FIG publication series with four groups of policy statements, guides, reports, and FIG regulations.

FIG profile





Management and administration

FIG

Is a global NGO based on voluntary work from the council and the commission officers as well as national members, delegates and others..

The Council

Leadership and executive management; promotion of profession; member support; event development; global development.

The Commissions

Professional development and innovation in all areas of surveying in cooperation with national delegates..

FIG Office

General administration; financial management, member services; council and commission support and services; general communication; event management.

The high level of activity and development can only be sustained by highly professional administrative support.







