International Federation of Surveyors Fédération Internationale des Géomètres Internationale Vereinigung der Vermessungsingenieure



ANNUAL





2008



General Assembly – Stockholm, Sweden in June 2008



New chairs elect in a group picture with President Stig Enemark, from left to right: Leonie Newnham (Commission 1), Daniel Roberge (Commission 7), Yerach Doytsher (Commission 3), President Enemark, Mikael Lilje (Commission 5), Gethin W. Roberts (Commission 6) and Steven Frank (Commission 2).



Delegates listening to the FIG Fanfare at the General Assembly.



Outgoing Vice President Paul van der Molen at the General Assembly.

The 31st FIG General Assembly was held during the FIG Working Week 2008 at June 15th and 19th in Stockholm. More than fifty member associations participated. The General Assembly elected two new Vice Presidents and new Commission Chairs Elect for the federation. Iain Greenway from United Kingdom and Teo CheeHai from Malaysia are the new Vice Presidents. They are both well known within FIG and their contributions have always been highly appreciated – and the expectations for their term of office 2009 – 2012 are related to this. The term of office of Vice Presidents Paul van der Molen and Ken Allred came to an end at the end of 2008.

The General Assembly elected and appointed Commission Chairs Elect for 2009–2010 are:

- Commission 1 Leonie Newnham, Australia
- Commission 2 Dr. Steven Frank, USA
- Commission 3 Prof. Yerach Doytsher, Israel
- Commission 4 Dr. Michael Sutherland, Canada
- Commission 5 Mikael Lilje, Sweden
- Commission 6 Dr. Gethin Wyn Roberts, UK
- Commission 7 Daniel Roberge, Canada
- Commission 9 Dr. Frances Plimmer, UK.

The Chairs Elect will become automatically Commission Chairs 2011–2014.

Other major decisions of the General Assembly include the adoption of the new Statutes and Internal Rules. The assembly endorsed four new other publications:

 The FIG Work Plan 2007–2010. This includes the Council and Commission work plans for 2007–2010:

- Informal Settlements the Road towards More Sustainable Places. The aim of this report is to explore how surveyors can be better prepared to work with international agencies, national and local governments in the area;
- FIG Guidelines on Capacity Assessment in Land Administration. This Guide, developed in cooperation with FAO, is offered as a tool for improving existing Land Administration Systems through in-county self assessment of the capacity needs, especially in developing and transition countries where the financial resources are limited;
- Costa Rica Declaration on Pro-Poor Coastal Zone Management. The coastal zones are fragile and include a range of rights and interests. FIG supports the right of poor coastal communities to thrive, and retain ongoing access to coastal resources.

The FIG Publications are worldwide recognised by professionals, academia, NGOs and organisations as UN-HABITAT, FAO and the Word Bank in developing policies, profession and practise. Amongst the newest FIG Publications there is also 'The FIG Profile' which is the latest FIG brochure explaining the benefits of being an FIG member.

The General Assembly adopted two new member associations at its meeting:

- Geodetic Engineers of the Philippines, Inc
- Chamber of Graduate Surveyors from Bulgaria.

Further nine new affiliate members were endorsed:


- National Oceanic and Atmospheric Administration, NOAA, United States Department of Commerce, USA
- Cadastre, Land Registry and Mapping Agency (Kadaster), the Netherlands
- Surveying Department, Dubai Municipality, United Arab Emirates
- National Land Survey of Finland (Maanmittauslaitos, MML), Finland
- National Survey and Cadastre (Kort og Matrikelstyrelse, KMS), Denmark
- National Land Survey of Sweden (Lantmäteriet, LM), Sweden
 General Directorate for Surveying, Ministry
- of Water Resources, Republic of Iraq
 Lao National Geographic Department, Lao
- PDR

 Siberian State Academy of Geodesy, Russian
- Siberian State Academy of Geodesy, Russiar Federation.

The number of affiliate members is now 28. In addition two new corporate members were endorsed: Derinsu Underwater Engineering Ltd., Turkey; and Al-Mutakamilad Real Estate (Cityplex), Jordan and one academic member admitted to membership: University of Novi Sad from Republic of Serbia.

Greeting from the President

by Prof. Stig Enemark, President of the International Federations of Surveyors



"Surveyors have a key role to play in contributing to the global agenda such as the Millennium Development Goals. Simply, no development will take place without having a spatial dimension and no development will happen without the footprint of surveyors – the land professionals."

The theme of the current FIG Council "Building the Capacity" for 2007–2010 has been selected to emphasise the role of surveyors in building the society through their professional expertise and the crucial role that land has in the development. Of course it also highlights the importance to improve professional skills at organisational and personal level. To this work FIG has traditionally contributed by organising conferences and by producing publications.

I have described the visionary part of the FIG agenda "Flying high". By this I mean global partnerships with the UN agencies such as FAO, UN-HABITAT and the World Bank in support of the global agenda such as achieving the Millennium Development Goals. We have already several good examples on how to proceed in this direction by organising joint events with our main partners. In addition to the global focus our agenda also includes building visions and partnership at the regional level such as the European territory, the Arab world, the Francophone Africa and Latin America.

The second pillar on the agenda is "Keeping our feet on the ground". By this I mean professional and institutional development at regional, national, and local level in support of the regional and local needs of our member associations and the individual surveyors.

This Annual Review covers key achievements on these two areas during the second year of the current work plan.

The big question that I have confronted during the last year has been: "Is the role of the surveyors changing?" Without any doubt the answer is "Yes"! There is a big swing that could be entitled "From Measurement to Management". This does not imply that measurement is no longer a relevant discipline. The change is mainly in response to technology development. Collection of data is now easier, but the assessment, interpretation and management of data still require highly skilled professionals. The role is changing into managing the measurements. There is wisdom in the saying that "All good coordination begins with good coordinates". And the surveyors are the key providers. The change means that surveyors are increasingly contributing to building sustainable societies as experts in managing land.

The other key question is: "What role surveyors have to play in the global agenda?" The move from measurement to management includes an increased focus on the social science issues such as land tenure, land policies and land management. These are all fields placed in the heart of the global agenda.

The surveyors play a key role in supporting an efficient land market and effective land use management. These functions underpin development and innovation for social justice, economic growth, and environmental sustainability.

Therefore, no development will take place without having a spatial dimension, and no development will happen without the footprint of surveyors – the land professionals.

In a global perspective surveying and land administration are basically about *people*, *politics*, and *places*. It is about *people* in terms human rights, engagement and dignity; it is about *politics* in terms of land policies and good government; and it is about *places* in terms of shelter, land and natural resources.

In facing the global agenda the role of FIG is threefold: (i) to explain the role of the surveying profession and the surveying disciplines in terms of their contribution to the MDGs; (ii) to develop and disseminate knowledge, policies and methods towards achieving and implementing the MDGs – a number of FIG publications have already made significant contributions in this regard; and (iii) to work closely with the UN agencies including the World Bank in contribut-

ing to the implementation of the MDGs. Thus it is obvious that a close and very active co-operation with the United Nations on implementing the MDGs belongs to the advanced FIG agenda.

I am proud to say that during the first two years of the four year term of office we have managed to implement major part of the ambitious Work Plan that was adopted in Hong Kong in May 2007. We have made good progress especially in relation to implementing the MDGs. FIG is a major partner to UN-HABITAT in support of the Global Land Tool Network; we organised a joint seminar with UN-HABITAT on Slum Upgrading and the Importance of Financial Mechanisms as part of the Working Week in Stockholm; and prepared a conference with the World Bank in Washington that took place in March 2009.

From the FIG point of view it is crucial to make sure that FIG members and individual surveyors benefit from our global activities. This should be enhanced through an increased dialogue with member associations with a focus on explaining the relevance and importance of global activities as a basis for developing the capacity and societal status of surveyors at national and local levels.

Therefore, at the top of the agenda, FIG will continually provide a global forum for discussion and exchange of experiences. This relates to FIG annual conferences, regional conferences, and the work of the ten technical commissions. In the field of capacity building the Council continues to provide institutional support to individual member countries or regions with regard to developing the basic capacity for meeting the challenges of the future in terms of educational programmes, professional organizations, and surveying institutions.

The highlight of the activities in 2008 was the FIG Working Week 2008 in Stockholm. We should not forget the valuable work that the ten commissions are doing by organising their events and through their working groups. These are also described in this Annual Review as well as highlights of visits to regional and national events that have given me a good picture of the vital professional and social life that surveyors are having worldwide. Even in the hard economic times, there are options and opportunities for creative surveyors.

Yours sincerely,

A Tuemas

Stig Enemark
President of FIG


FIG Working Week and XXXI General Assembly in Stockholm, Sweden, 14–19 June 2008

STOCKHOLM 2008 Fig Working Week In the first of free after it is a second of the first of the

Svante Astermo, President of the Swedish Association of Surveyors, SLF and Chair of the organising Committee welcomes FIG to Stockholm.



Opening Ceremony was opened by the music corps of the Royal Guards in the uniforms of the Dragoon's Battalion.



Prof. Stig Enemark, FIG President making his welcome address.



Dr. Anna K. Tibaijuka, Executive Director of UN-HABITAT was the keynote speaker at the opening ceremony.

Integrating Generations – the Biggest FIG Working Week in History

The FIG Working Week held in Stockholm, Sweden just before the Midsummer Night was the biggest Working Week ever held. During the event young surveyors were very much in evidence, and mentor sessions brought the generations together. FIG wants to mobilise the next generation of land professionals and continue to develop innovative and transitionary solutions to address global inequality in land and property ownership and tenure.

The Working Week was hosted jointly by the International Federation of Surveyors (FIG) and the Swedish Association of Chartered Surveyors (SLF), which at the same time celebrated its 100th Anniversary. The theme of the Working Week "Integrating Generations" was in line with the overall theme of the current FIG Council: "Building the Capacity". 950 participants from 90 nations attended the event and the exhibition. In addition to the plenary sessions there were over 70 technical sessions, with almost 350 presentations, and technical tours. The Working Week included the joint FIG/UN-HABITAT seminar on "Improving Slum Conditions through Innovative Financing". The conference venue was the Stockholm City Conference Centre comfortably located within a walking distance to Stockholm's main attractions.

FIG is a global organisation that aims to build bridges between ages, cultures and continents. Integrating the young generation is a key issue within FIG. This was demonstrated during the opening ceremony by the Swedish Minister for Environment Andreas Carlgren - who opened the conference together with Carl-Olof Ternrvd. Honorary President of FIG and President of the FIG Council in 1977, and Cecilia Lindén, Chair of the FIG Working Group for Young Surveyors. The contribution of young surveyors will be most relevant for FIG in solving the issues of our time – where surveying is the backbone of society. In his speech Andreas Carlgren emphasised that in Sweden land and property underpin the economy. However, he said that in developing countries legal empowerment of the poor is required to support property ownership, and information systems are needed to stop us guessing. He stated that "FIG has such an important key role to play, to combat environmental threat, to combat poverty and slums and to support the development of this globe and its cities."

In his opening remarks president **Stig Enemark** summarised his opening remarks: "We tied the ribbon between the generation that changed the world from analogue to digital and takes digital media for granted – but work needs to be done in many countries."

The cultural programme of the opening ceremony included traditional Swedish folk music and dances performed by the representatives from *Skansen*, and musical entertainment performed by the music corps of the Dragoon's Battalion of the Royal Guards. They played both melodies from ABBA and a new arrangement of the FIG Fanfare that was also recorded for future use.

At the opening ceremony the keynote address was given by Dr. **Anna K. Tibaijuka**, UN Under-Secretary General and Executive Director of UN-HABITAT. In her speech she reminded the audience that the world is becoming more urban: "Cities are not prepared to welcome and receive the new influx. The challenge, therefore, is to try to guide this urbanisation process."

According to Dr. Tibaijuka only some 10 percent of land parcels in the world are registered; in many areas, the poor's land rights are based on customary rights that are not legally recognised. She noted that individual freehold titling is not always appropriate for a number of reasons including, the costs of adjudication, high technical standards, expensive registration and transfer fees, and literacy requirements. She observed that the development of new land tools, such as the FIG Land Administration Domain Model, will allow for the registration of customary forms of tenure and overlapping land rights and claims.

The FIG/UN-HABITAT Seminar "Slum Upgrading through Innovative Financing Mechanisms" discussed for two days the challenges and approaches that suit the poor; e.g. intermediate forms of title; gender sensitive title and incremental finance from group to project. Land markets should also work for the poor, using innovative planning instruments. This integrated seminar experience was forwarded to the 4th World Urban Forum in China in November 2008. This seminar attracted new delegates to the FIG Working Week broadening discussions from mere surveyors to multi-discipline dialogue between land professionals and economists.

The three plenary sessions started with a session "Sustainable Urban Development and the Millennium Development Goals". The keynote addresses were given by Minister Carlgren who talked about the environment and climate and the role of property and land administration institutions in society. The second speaker was Dr. Ashraf Ghani, Chairman of the Institute for State Effectiveness (Afghanistan), who spoke about the legal empowerment in a globalising world. He stated that "the land professional can bring information, knowledge and wisdom into harmony".

President Enemark made his major contribution to the conference programme in this plenary session focussing on the partnership between FIG and the UN agencies in support of the Millennium Development Goals. He emphasised in his presentation that "the UN agencies have access to national governments and to setting a global agenda, but they will often depend on interest groups and NGOs for implementing this agenda. FIG as an international NGO on the other hand has access to national associations and individual professionals, but at the same time as other NGOs will often depend on the UN agencies to determine the global agenda. This is why the global partnership is needed to establish the link that drives development for achieving the global agenda such as the MDGs."

The second plenary session "Land Administration and Finance Systems" was organised jointly with the FIG/UN-HABITAT seminar. This session was chaired by Lars Magnusson and Ann Jennervik, focal persons together with Bengt Kjellson in organising this special seminar. The speakers in this sessions included Michael Mutter, from UN-HABITAT Slum Upgrading Facility, speaking about expanding the outreach of housing finance for the urban poor from co-operational point of view and Renu Sud Karnad, Joint Managing Director of the Housing Development Finance Corporation Limited - India telling about concepts of channelling financial flows for adequate and affordable housing. Dan Ericsson, State Secretary of the Ministry of Finance, Sweden explained the Swedish engagement in land administration and housing finance. Dr. Malcolm Childress, Sr. Land Administration Specialist from the World Bank brought the World Bank vision to the discussion "Land Finance through Land Governance—Expanding the Discussion of Land Policy during Food Crisis, Climate Change and Rapid Urbanization". This new view of world population growth was also demonstrated by President Enemark in his closing address.

David Zilkoski from NOAA, USA identified in his presentation at the third plenary session that the new customers for our professional services include key groups such as emergency managers, planners and developers, insurance industry, agricultural industry, environmental engineers, coastal managers, tribal governments, and international organisations.

In this plenary session focusing on technical innovations, the other speakers were **Frank Udnaes** from the Galileo Unit of the European Commission giving an overview on the status of the European EGNOS and Galileo Programmes and **Stig Jönsson**, Director General of Lantmäteriet (National Land Survey of Sweden), discussing about building integrated land information



Swedish folk dances and folk music at the opening ceremony.



FIG Honorary Presidents and Members in Stockholm: Jürg Kaufmann, Carl-Olof Ternryd, Stig Enemark, Juha Talvitie, Robert W. Foster and Jerome Ives.



Welcome reception at the Stockholm City Hall.



Entertainment provided by the Choir of technology students at the Gala Dinner.



About 30 volunteered students made a big job in assisting during the conference – big thanks to these students coming from different parts of the world.



Stockholm City Conference Centre was the venue of the conference.



Gamla Stan - the old city of Stockholm.

systems and about development of NSDI by using Sweden as an example.

The Working Week in Stockholm introduced peer review papers for the first time in larger scale at an FIG event. Approximately 40 of the presented papers have been peer reviewed. Peer review option was introduced because of the growing requirement for university staff to concentrate their submission of papers on conferences that offer a peer review process. It was considered that the concept worked well in Stockholm and that the option for peer reviewed papers will be offered also at the incoming working weeks and congresses. There seemed to be a common opinion that the overall quality of the presented papers has increased and at the same time number of no-shows has decreased.

In providing solutions to worldwide challenges the surveyors and land professionals can contribute from a broad perspective – this can easily be demonstrated by the focus of attention of FIG's ten commissions. The history pre-conference workshop collected about 60 participants.

The Working Week was supported by several FIG corporate members both as sponsors and as exhibitors in the exhibition. The gold sponsors at FIG 2008 were ESRI and Trimble that also sponsored the FIG Foundation Dinner at the Vasa Museum. The local gold sponsors were the National Land Survey (Lantmäteriet) and Swedesurvey. FIG is most grateful for its sponsors and corporate members for their continuous support.

Technical tours included a full-day visit to Gävle to learn from the National Land Survey and Swedesurvey. The other tours included an overview on planning in Stockholm waterfronts and visit to Trimble in Danderyd as well as to the Stockholm City Survey Department and to the Swedish Maritime Administration.

The social functions of the Working Week started with a welcome reception hosted by

the City of Stockholm at the famous Stockholm City Hall, also known as the venue of the Nobel Prize Winner Dinner, an excellent place to start the FIG Working Week.

The FIG Foundation Dinner gathered 300 participants to the Vasa Museum to see the royal flagship that sank on its maiden voyage in 1628 and that was raised from the depths of Stockholm harbour in 1961.

The Nordic speciality "hemma hos" gave a unique opportunity for international participants to go for a home visit and to get to know the Swedish surveyors and their way of living in different locations in Stockholm.

The gala dinner was arranged at the Vintergarden at the Grand Hotel, the hotel in Stockholm over a great dinner and music performances by the student choir of technological students.

The farewell reception was hosted by the FIG 2010 organising committee in the foyer of Norra Latin under the well-known Swedish paintings.

In his closing address Stig Enemark spoke about the success of the conference. He recalled a Native American saying, used by Dr. Ashraf Ghani: "We do not inherit the earth from our ancestors, we borrow it from our children". He also referred to the Commission on Legal Empowerment of the Poor published report: "Making the Law Work for Everyone" with a four pillar approach on empowerment of the poor: access to justice and the rule of law, property rights, labour rights and business rights. President Enemark repeated that FIG is strongly committed to the Millennium Development Goals and the UN-HABITAT agenda on the Global Land Tool Network. Global partnerships will establish the link that drives development for achieving the global agenda such as the MDGs. This agenda includes the big challenges of the new millennium: climate change, food shortage, energy scarcity, urban growth, environmental degradation and natural disasters. All these issues relate to governance and management of land. Land governance and management is a core area for surveyors - the Land Professionals.

President Enemark concluded that we must mobilise the next generation of Land Professionals. "We must continue to develop innovative and transitionary solutions to address global inequality in land and property ownership and tenure. We can act as Professional Facilitators – we can 'Fly High' and we are providing the underlying data to enable monitoring and support decision making for sustainable development."

Finally President Enemark thanked our Swedish colleagues under the excellent chairmanship of Conference Director **Svante Astermo**, and the support of the National Land Survey of Sweden (Lantmäteriet) and Swedesurvey.

Commission Activities

The Commission officers meeting in 2008 was held in conjunction to the FIG Working Week 2008 in Stockholm 14–19 June 2008. During the Working Week all commissions had their annual or other administrative meetings. At the ACCO meeting commission co-operation, organization of FIG conferences, peer review processes and the establishment of an FIG peer review journal were discussed.

Commission 1 – Professional Standards and Practices

Commission 1 contributed to the Working Week in Stockholm by having two own sessions: "Standards" and "The Profession", and a joint session with Commission 2 for "Young Surveyors".

Major activities in Commission 1 are related to Standards Network and to Young Surveyors Working Group that is a joint working group with Commission 2. The latter will be reorganised to Young Surveyors Network in 2009 to better emphasise the cross commission nature of young surveyors' activities. The Young Surveyors Working Group had an active programme in Stockholm including speed mentoring sessions for students and young professionals to meet with more experienced colleagues.

The Standards Network has been actively involved with ISO/TC 211 standardisation activity. **Christiaan Lemmen** and **Harry Uitermark** attended the ISO/TC 211 meeting in Japan in December 2008. Progressing ISO 19152 on the Land Administration Domain Model (LADM) work has grown out of the Commission 7 work on the Core Cadastral Domain Model and the work was accepted into the ISO/TC 211 work programme in 2008. The LADM ISO 19152 Project Team has held three meetings in 2008.

Commission 2 – Professional Education

A group of international professionals engaged in e-learning and distance education came together for the FIG International Workshop Sharing Good Practices: e-learning in surveying, geo-information sciences and land administration 11–13 June 2008 at ITC in Enschede, The Netherlands. The workshop was arranged by Commissions 2 and 7, and ITC. The Netherlands Cadastre, Land Registry and Mapping Agency sponsored the event. The program consisted of keynote speakers, technical sessions, hands-on sessions, demonstrations and guided discussions. The programme included 30 accepted contributions and 70 participants from 27 different

countries, who participated actively in the various workshop sessions.

As first keynote speaker was Nicholas Frunzi, Director of Educational Services, ESRI, who gave an overview of ESRI's developments in educational services up to the ESRI Virtual Classroom today and the Blended Learning with ESRI Press in the future. Prof. Bela Markus from the University of West Hungary, after introducing the concept of e-learning discussed the status, the trends and the importance of business models in e-learning. He stressed the importance a business model of re-using and sharing resources to build sustainable courses within networking partnerships. András Osskó, Chief Advisor, Budapest Land Office focussed on the importance of changes in the education of land surveyors. Interest in traditional land surveying is decreasing, while interest in land administration, on the other hand, is increasing.

Commission 2 programme at the FIG Working Week in Stockholm in June addressed many of the issues facing both professional surveyors and educators in the next years. These include questions related to the need of getting young people interested in surveying and geomatics, what is the role of modern technology in professional education and training, how to keep the professional qualifications up to date, need for capacity building – all issues of great interest for FIG and the organisers.

As Swedish surveyors are very successful in the fields of real estate management and valuation the technical sessions witnessed their experiences in different joint educational projects, showcases how Swedish educators have a strong interest in assisting surveyors and land related professions in developing countries. At conference three technical sessions were organised. After the review of the abstracts, 21 presentations were accepted. The main topics were: Curriculum Development; Educational Case Studies; and Educational Projects. Commission 2 co-operated with other Commissions in two additional Technical Sessions: Young Surveyors; and Capacity Building.

Summer School on Urban 3D modelling took place in Szekesfehervar, Hungary, 23–29 August 2009. The aim was to give an overview of data acquisition, data processing and modelling methods related to 3D modeling in urban environments. 40 students attended from abroad and 10 from Hungary. One-day conference was arranged in order to give a top quality overview on new methodologies in data collection and modelling.

Commission 3 – Spatial Information Management

The 2008 Workshop and Annual Meeting of FIG Commission 3 on "Spatial Information Manage-



As part of the young surveyors programme 30 volunteered students made a big job in assisting during the conference and got involved in the young surveyors network.



Members of the Standards Network after their meeting in Stockholm



Workshop chair Liza Groenendijk invites President Enemark to deliver his opening address through video conferenceing at Commission 2 workshop at ITC in June 2008.

Commission Activities



Pedro Cavero, President of the Spanish Association of Surveyors (Colegio Oficial de Ingenieros Técnicos en Topografia) and Chryssy Potsiou, Chair of FIG Commission 3 in Valencia.



Commission 3 delegates at the opening ceremony of Commission Annual Meeting in Valencia



Commission 4 delegates at their annual meeting in Stockholm.

ment toward Environmental Management of Mega Cities" took place in Valencia, Spain, 18–21 February 2008. This Workshop was supported by ISPRS, EARSeL, INSPIRE, EuroSDR, UN/ECE Committee on Housing and Land Management and the Working Party on Land Administration, and FIG Commission 2. This Commission 3 Workshop focused on how surveyors can, through SDIs and good land administration, provide reliable spatial data and the means for monitoring, planning and providing good management of the rapidly increasing urban areas. The workshop was integrated into the TOP-CART 2008. In the third plenary session on "Urban Planning aspects and the impacts of rapid urbanization"; Chryssy Potsiou, was one of the keynote speakers. The commission 3 workshop was attended by 80 international participants from 28 countries.

Commission 3 delegates were welcomed by Prof **Pedro Cavero**, head of the organizing committee, **Jeronimo Miron**, UN/ECE WPLA Spanish delegate, President Enemark, and Dr. Potsiou. Invited Commission 3 keynote speakers were President Enemark, **Ian Dowman**, ISPRS President, **Michael Gould** who addressed "the INSPIRE initiative and its Implications", **Kevin Mooney** who spoke about the "EuroSDR's research activities in urban spatial data collection, management and delivery", Dr **Ana Maria Cruz**. Besides the five joint sessions, Commission 3 Workshop had eight more technical sessions with 44 presentations in all.

Chryssy Potsiou attended the UN/ECE organised the workshop on Legal Empowerment of the Poor in Bergen, Norway, 10–11 April 2008. The conference aimed at presenting outcomes of the work of the Commission on Legal Empowerment of the Poor, and discussing its relevance for the UN ECE region.

Commission 3 had a broad programme at the Working Week in Stockholm including sessions for all Commission working groups.

The main general activity of Commission 3 after the Working Week 2008 in Stockholm has been preparations for the Commission 3 Annual Meeting and Workshop 2009 on "Spatial Information for Management of Sustainable Urban Areas", in Mainz, Germany.

Paul Kelly, Chair of WG 3.2 represented Commission 3 at the 9th Congress of Metropolis "Trends in Megacities – Metropolis Congress 2008" in Sydney, Australia, 22–25 October 2008. FIG Commission 3 has set up a Working Group 3.2 to identify relevant spatial tools that will support development and use of spatial data infrastructure (SDI) by city authorities in the world's largest cities. The working group is currently pursuing two lines of inquiry to identify problems facing mega cities and how SDI can be used to address these problems: Questionnaires and visits to a selected

number of mega cities; Review and assessment of existing publications and other sources. The working group will prepare its final report to be launched at FIG 2010 in Sydney.

Commission 3 contributed to VSMM 2008, 14th International Conference on Virtual Systems and Multimedia dedicated on "Digital Heritage: our HI-tech STORY for future" in Cyprus, 20–26 October 2008.

Commission 3 Chair organised a FIG/UN-HABITAT Expert Group Meeting on Tools for Legal Integration and Provision of Environmental Improvements in Informal Settlements in Europe – A case study for Albania and Greece in Athens, Greece, 27–28 November 2008.

Commission 4 - Hydrography

Commission 4 members participated at two events in 2008: FIG Working Week 2008 in Sweden and Canadian Hydrographic Conference and National Surveyors Conference 2008 in Canada.

Vice Chair of Administration and Communications, **David Neale** was appointed to the *FIG/IHO/ICA International Advisory Board* on the Standards of Competence for Hydrographic Surveyors and Nautical Cartographers. Vice Chair, Dr. **Michael Sutherland** (Working Group 4.3 – Administering Marine Spaces) was nominated chair-elect and approved by the General Assembly at Stockholm. FIG Publication no. 43 – Costa Rica Declaration on Pro-Poor Coastal Zone Management of which Commission 4 was a contributor was published and presented at this year's Working Week in Stockholm.

At the *Working Week* in Stockholm the annual Commission 4 meeting was held and three technical sessions were hosted by Commission 4: Coastal Zone Management (Joint with Commissions 7 and 8); Hydrographic Information Management; and Hydrographic Surveying in Practice. Of special interest to Commission 4 was a technical tour hosted by the Swedish Maritime Administration of their new vessel traffic service (VTS).

At the CHC/NSC 2008 in Victoria, Canada the theme of this conference was "Bringing Land and Sea Together". FIG Commission 4 hosted a Workshop on Administering Marine Spaces. The goals of the workshop were to inform conference participants of international efforts with regard to administering marine spaces and the role of FIG as a source for knowledge and good practice; to solicit feedback from conference participants; and to foster links between the ACLS and FIG in respect to their ongoing efforts to promote an administrative framework (including the Marine Cadastre) for Canada.

An overview of FIG was provided and Dr. Michael Sutherland chaired the session which focused on providing an understanding of the challenges and issues such as the impact of climate change and development on coastal communities; the role of the surveyor and other land management professionals in respect of the Administration of Marine Spaces. Feedback was received from participants on the role of the surveyor in leading the development, implementation and maintenance of a Marine Cadastre.

In exchange for regular contributions to Hydro International, the publisher continued to provide a free subscription to all Commission 4 delegates.

Commission 5 – Positioning and Measurement

Commission 5 primary focus for 2008 has been to build on the foundations set in the work plan and to facilitate the needs of grass root surveyors and our members. As a result we have seen the continued interest and popularity in the development of GNSS positioning applications, associated infrastructure; standards for such measuring devices; and new positioning technologies. Furthermore it is becoming more evident that these GNSS and positioning technologies are become more prevalent and integral components of fundamental infrastructure to support existing and emerging land and spatial information systems.

At FIG related symposia various technical sessions and discussion forums have been held on these topics and have attracted large audiences and quality participation. From the analysis of delegate's comments and feedback, it appears that Commission will need to convene similar forums but with also an emphasis and involvement of 'mass market' positioning technology such as mobile phone communications and indoor positioning systems.

WG 5.1 Standards, Quality Assurance and Calibration chaired by David Martin organised in Stockholm one session on Calibration of Instruments and two sessions with WG 5.4. Two of the sessions came under the banner of "Standards, Quality Assurance and Calibration" and concerned GNSS Antenna Calibration and GNSS Standards. The latter session was distinguished by its lively debate over the important subject of standards in surveying and in GNSS in particular. Standards also resurfaced in the sessions dedicated to New Positioning Techniques Forum. Work is progressing on the organisation of a repository of standards information related to GNSS.

WG 5.2 – Reference Frame in Practice chaired by Mikael Lilje, Chair Elect of Commis-

sion 5, was heavily involved in several sessions in Stockholm. Eight sessions were successfully organised. All sessions had quality papers, good attendance and interesting discussions. The working group was also involved in the poster session on "Real Time GNSS CORS". Most of the presentations on real time networks can be found under the title "Permanent GNSS Networks" on the WG web site under Commission 5. By 2010, the WG hopes to add and update the 'fact sheet' archive and will base the additions or changes on the forums and technical papers from 2008/09.

WG 5.3 – Integrated Positioning, Navigation and mapping Systems co-chaired by Andrew Hunter and Naser El-Sheimy has been preparing the 6th International Symposium on Mobile Mapping Technology, which will be held in July 2009 in Brazil.

WG 5.4 - Global Navigation Satellite Systems chaired by Volker Schweiger, was active at the Working Week in Stockholm. The sessions about Real Time GNSS CORS networks were successful and were facilitated in partnership with WG 5.2. A poster session and a discussion forum regarding this topic were successfully launched. The work for a "Report on possibilities of cost-effective GNSS techniques for developing countries" is ongoing. It is scheduled to be published in a FIG Report for the FIG Congress in Sydney 2010. WG 5.4 supports German Aerospace Centre (DLR) to acquire kinematic GPS tracks that will be used to evaluate the TanDEM-X digital elevation model. Due to the required global coverage of the GNSS tracks, different tracks shall be acquired on different continents. The work is on going and will be presented at the following FIG events.

Commission Steering Committee consolidated relationship with various organisations such as the US National Geodetic Survey, NOAA, IAG and ION in 2008. In Stockholm IAG President Prof. **Chris Rizos**, and representatives from other partners participated extensively at many technical sessions and meetings.

Commission 6 – Engineering Surveys

Commission 6 activities were continued according the Working Plan for 2007–2010. The working group structure is stable:

WG6.1 – Deformation Measurement and Analysis, chair **Adam Chrzanowski** (Canada)

WG6.2 – Engineering Surveys for Industry and Research, chair **Thomas Wunderlich** (Germany)

WG6.3 – Engineering Survey Data Bases and Facility Management, chair **Lothar Gründig** (Germany)



Audience at the Commission 5 forum in Stockholm filled in the room to the last seat.



Commission 5 used poster presentations in a successful way at the Commission 5 Forum – Craig Roberts making his presentation.



Matt Higgins ringing the bell at Geo-Siberia 2008 in April where FIG Commissions 5 and 6 made a good input.

Commission Activities



Measuring the Changes was the theme of the 13th International Symposium on Deformation Measurements that took place in Lisbon, Portugal organised by the WG6.1 together with IAG C4.



Exhibition at the Measuring the Changes in Lisbon.



4th International Conference on Engineering Surveying – INGEO prepared by the WG6.2 members was held traditionally in Bratislava, Slovakia in October 2008.

WG6.4 – Engineering Surveys for Construction Works and Structural Engineering, chair **Gethin Roberts** (UK)

WG6.5 – Terrestrial Laser Scanners – joint WG with Commission 5, chair **Maria Tsakiri** (Greece) and **Rudolf Staiger** (Germany)

The special and actual topics in focus of Com 6 were covered by six study groups.

During the 2008 Commission 6 contributed to six conferences and seminars.

The 13th International Symposium on Deformation Measurements was held in Lisbon, Portugal, 12-15 May 2008. It was organised by the WG6.1 and SG1, SG2, SG3 and SG6 together with IAG C4, Sub-commission 4.2, Applications of Geodesy in Engineering (4th IAG Symposium on Geodesy for Geotechnical and Structural Engineering). The theme of the symposium "Measuring the Changes" reflected the importance, and demand, for fully automated, continuous, and reliable deformation monitoring in the civil engineering, mining, and energy sectors. In addition there is a strong trend to incorporate deformation systems into new structures from the very beginning, driven by concerns for whole-of-life structural health monitoring. Automation, multi-sensor integration, continuous data collection, integrated analysis and physical interpretation, and enhanced accuracy and reliability are the key developments in new monitoring systems. The symposium had 20 technical sessions with topics ranging from modeling, monitoring of structures, GNSS, geodeformations, radar, and equipment to laser scanning, engineering geodesy and multi-techniques. In addition, there was a special session for fiber optic sensors hosted by the FIG WG 6.4. The annual meeting of SG5 was held in Lisbon during the conference. The symposium was attended by about 160 delegates from 30 countries. Maria Joao Henriques and her colleagues from Laboratorio Nacional de Engenharia Civil (LNEC) and several local organisations organised the symposium.

The 4th International Exhibition and Scientific Congress GEO-SIBERIA 2008 was held in April 2008 in Novosibirsk, Russian Federation. It was organised parallel to the 25 Anniversary of the Siberian State Geodetic Academy. This largest surveying event in Russia was co-sponsored by FIG and by WG6.4.

The 1st International Conference on Machine Control & Guidance prepared by ETH was held in 24–26 June 2008 in Zurich, Switzerland with participation of the WG6.2 and WG6.5 members. During the conference, which was attended by over 130 participants from different backgrounds, following sessions were held: 3D-Construction Applications I (Excavator), Il & Ill; Kinematic Measurement and Sensor Technology

(Local and GNSS Systems); Agriculture Applications; Data Processing an Data Acquisition; and – Control Process and Control Algorithm.

The 4th International Conference on Engineering Surveying – INGEO prepared by the WG6.2 members was held traditionally in Bratislava, Slovakia, 22–23 October 2008. The conference had in focus the new methods and tools to support the effective data collection were developed in the last ten years worldwide. The questions of effective application and usage of new technology, their reliability and operability were discussed during the conference. The conference discussion was focused on present-day questions of laser scanning, usage of laser scanners in industry surrounding, for measurement of dynamic deformations, data acquisition and processing.

The traditional seminar about *Terrestrial Laser Scanning* was held in Fulda, Germany, 6–7 November 2008. This event is organised by jointly by DVW and FIG Commission 5 with participation of Commission 6 members.

Commission 6 contributed to the FIG Working Week in Stockholm by six technical sessions devoted to the engineering survey topics. The commission annual meeting built space for presentation of the progress made by the commission WGs and study groups. Technical sessions covered deformation monitoring, analysis and interpretation using continuum mechanics, monitoring and analysis of crustal deformations, optimal use of InSAR technology, terrestrial-based RF positioning technologies, methods and equipment of terrestrial laser scanning for engineering surveying procedures, analysis of cyclic deformations and structural vibrations, monitoring of dynamic loaded structures, application of automatic measuring systems for machine guidance, setting-out and measurement of deformations, multidisciplinary expertise and co-operation, which lead to integrated survey methods and systems, co-operation with other professional organisations (IAG, ISM, ISPRS, etc.).

The high number of prepared events underlines, that the year 2008 was very active and important for Commission 6. The outcomes will transform to results, which are valuable not only for Commission members, but all specialists dealing with engineering surveying around the world.

Commission 7 – Cadastre and Land Management

Commission 7 Annual Meeting was held in Verona; Italy 11–15 September 2008 including one day open symposium on "Big Works for the Defence of the Territory". The meeting was organised joint-

ly with Consiglio Nazionale Geometri e Geometri Laurenti. The motto of the meeting that included the FIG/FAO International Seminar was "Verona is Passion". The Annual Meeting has a long history and is in fact the only world wide forum for land administrators and land professionals. President **Stig Enemark** stated in his keynote presentation that surveyors have an important role in achieving the Millennium Development Goals because land administration is supporting the global agenda.

The annual meeting was attended by 51 delegates from 24 countries with some accompanying persons and several Italian professionals. High ranking Italian politicians welcomed the participants, emphasizing the importance of land administration. The program followed the tradition of the Commission 7 annual meetings. Three days commission meeting, one day open symposium and one day technical tour. In the three days, there were delivered altogether 50 presentations. The Italian presentations discussed the current situation of land surveying profession, education, practice and the role in the society, problems of measuring market value of Italian real estate, town planning and updating of the cadastre.

Several delegates spoke about the ongoing initiatives of the commission (WGs 1, 2 and 3, Social Tenure Domain Model, Cadastral Template, FLOSS Cadastre, benefits of using new technologies, good practice, case studies, etc.) There were also 13 country reports, with special emphasis on developing countries (Ghana, Kenya and Cambodia).

The one day open symposium on "Environment and Land Administration - Big Works for the Defence of the Territory" as part of the Annual Meeting was very popular program among the Italian professionals. The symposium was organised at the Verona Fiere to provide space for the interested about 400 professionals. President Enemark gave a keynote on environment and land administration in respect of rights, restrictions and responsibilities. The most important presentation was given by Roberto Rosseli who spoke on the ongoing monumental construction Mose Project aiming at protecting Venice and its lagoon against high tides. Following the symposium participants visited the Mose Project in Venice.

At the FIG Working Week in Stockholm more than 80 papers were presented in Commission 7 and joint sessions. Commission contributed to the joint FIG-UN-HABITAT symposium on "Improving Slum Conditions through Innovative Financing" with **Tommy Österberg** (Sweden) and **Christiaan Lemmen** as the leaders and supported by other Commission 7 delegates.

Working Group 7.1 – Development of Pro Poor Land Management and Land Ad-



Commission 7 Annual Meeting 2007 was held in Verona integrated to the FIG/FAO International Seminar: András Osskó (Chair FIG Commission 7, left); Domenico Romanelli (President of the Provincial College of Surveyors of Verona); Fausto Savoldi (CNGGL President); and Stig Enemark (FIG President).



Commissions 7, 8 and 9 had a key role in organising the FIG/UN-HABITAT seminar on Improving Slum Conditions through Innovative Financing. Michael Mutter from UN-HABITAT and other speakers at the second plenary session in Stockholm.

ministration chaired by Christiaan Lemmen has proceeded with its work in developing the Social Tenure Domain Model. In 2008 the Land Administration Domain Model (LADM) was submitted by FIG as a New Working Item Proposal to the ISO. The initiative has been accepted by the ISO Technical Committee is active in standardisation in the field of digital geographic information. The LADM ISO 19152 Project Team had three meetings in 2008 in Copenhagen, Delft and in Tsukuba in Japan in December 2008.

Working Group 7.3 – Application of Innovative Technology in Land Administration chaired by Daniel Steudler supported the start of *UN/FAO Project "FLOSS Cadastre"* that had an expert group meeting in October 2007. As next step a workshop was organised in Dunedin, New Zealand, May 2008. Discussion at workshop showed that there would be a tremendous benefit when large national project declare their software developments as open-source. The working group is responsible to keep the *Cadastral Template* up to-date with contribution by national delegates and representatives.

Commission 8 – Spatial Planning and Development

At the General Assembly in Stockholm in June Dr. Diane Dumashie was elected to take up the 'baton' for the remainder of the term 2008-2010 from Simon Adcock who had to resign in early 2008. The hand over of the 'baton' presented a good opportunity for a mid term review of 'How we work as a Commission' with members feeding back from 2009 annual meeting led by the chair. Commission 8, with its involvement in the issues surrounding planning and urbanisation is often exploring planning and problem resolution of the question 'where people wish to settle'. This means considering not only new development activities but also regenerating the built environment. Crucially the commission needs to translate its activities not only in established areas, but also those that are new and emerging areas. Increasingly our members are highlighting and debating the global issue of environmental resilience in human settlement activities.

Commission Activities



Organising Committee of the FIG/CIREA/ HKIS Seminar after the successful Commission 9 event in Beijing.

The cross cutting theme occurring in our focus is "Man's relationship with the environment". This theme has resulted in increasing numbers of technical sessions being developed at our working weeks. Dealing with such questions as: the surveyors role and developing our own capacity, the ability to communicate to the public at large, the importance of land and energy, but also how we may increase the technical know how of planning and development. These successful sessions could not be achieved without cross commission support, an indication of the holistic remit of today's land professional.

The areas of interest of Commission 8 remain on: *Urbanisation*, be it concentrated in informal settlements and/ or Mega cities; *Disaster reduction*, be it coastal or inland, and/ or disasters natural or man made; and *Spatial planning*, be it on policy and practice in greenfield or brown field sites.

Commission Working Group 8.4 Urban Planning in Coastal Regions progress has been made to initiate a joint Commission output, involving Commissions 4, 5 and 8 respectively with a focus on coastal change, a joint working group effort to work toward an interdisciplinary output of the three disciplines: (i) spatial planning, (ii) geodetic surveying and (iii) marine administration to coastal development. The work aims to lead to a guide for practitioners.

Dr. Dumashie has been with the working agenda by liaising with international agencies, NGOs and member organisations, as well as encouraging cross-commission involvement. This work will continue with special focus in Africa.

Commission chair and members have actively engaged with the GLTN secretariat, hosted by UN-HABITAT. Following on from Commission 8 members' involvement in 2007 and then early 2008 on gender responsive evaluation criteria and gender-sensitive tool development process,

an e-forum was run by the GLTN Secretariat in October 2008 to build further consensus on these evaluation criteria. The chair was invited to assist in developing and subsequently taking a role of moderator within the e-forum team .The results were shared at the 4th World Urban Forum in Nanjing, China in November 2008.

Commission 8 has continued to maintain strong relationship with other land professional groups, such as Commonwealth Association of Land Economists (CASLE) and ways to be involved in the next African Regional Conference.

Commission 9 – Valuation and the Management of Real Estate

In 2008 Commission 9's activities concentrated on FIG Working Week in Stockholm and on a joint seminar on Appraisal and Property Protection in Beijing, China on 18–19 October. In addition, the Working Groups of the Commission have been working with their topics through out the year.

In Stockholm the Commission held the commission annual meeting and all working groups had their own meetings, WG 9.2 even arranged a special event. In addition there were several presentations on valuation and real estate management in seven sessions.

Working Group 9.2 - Improving Slum Conditions through Innovative Financing, chair Bengt Kjellson and co-chair Ann Jennervik, had a key role in organising the joint FIG/UN-HABITAT symposium during the Working Week in Stockholm on "Improving Slum Conditions Through Innovative Financing". The seminar event was very well attended and very successful. An important part of the event was the inclusion of dialogues as a way to stimulate discussion and exchange of experiences across professional disciplines. In addition to a number of plenary sessions and presentations on the subject matter, a total of eight dialogues were held. This produced valuable outcome which has been documented jointly by FIG and UN-HABITAT (FIG publication no.44), and the outcome of the seminar was presented at the 4th World Urban Forum, in Nanjing, China in November 2008.

The Joint FIG/CIREA/HKIS Seminar on Appraisal and Property Protection was organised in Beijing, China P. R., 18–19 October 2008 by the China Institute of Real Estate Appraisers and Agents (CIREA), The Hong Kong Institute of Surveyors (HKIS) and FIG Commission 9 in co-operation with FIG Commission 8. The major goal of this seminar was to intensify the discussion between valuers, surveyors, real estate experts, investors, financiers, urban planners, researchers, teachers and decision makers and develop common ideas for shap-

ing the future. The seminar was very active gathering about 200 participants from nine countries. The President of the China Institute of Real Estate Appraisers and Agents (CIREA) Mr. **Song Chunhua**, Vice-President Elect Mr. **Teo CheeHai**, Vice-President of the Hong Kong Institute of Surveyors (HKIS) Mr. **Stephen M W Yip** and Vice Minister of Ministry of Housing and Urban-Rural Development of P. R. China Mr. **Qi Ji** gave welcome addresses.

A workshop on FIG recommendations for good practice in compulsory purchase and compensations was organised. After the seminar Commission 9 representatives lead by chair **Kauko Viitanen** visited CIREA office and discussed with Mr. **Chai Qiang** about goals of the FIG commission 9 and possibilities to activate the Chinese participation. It was also discussed to make this international seminar a tradition for Commission 9.

Commission 10 – Construction Economics and Management

Commission 10 is working to the broad agenda set out in the paper an "Explanation of the Present and an Agenda for the Future" and in Commission work plan.

Commission attended the FIG Working Week in Stockholm and presented papers in three technical sessions. **Richard Hucker** chaired another very successful Open Session in which he reported on the work carried out by WG10.3 and lead wide ranging discussion of the several examples of project management practice that he and his colleagues had investigated.

Commission chair **Andrew Morley** attended the CEEC's bi-annual General Assembly in Prague in April 2008 and CEEC presented a paper during the FIG Working Week. This cooperation is working well and promises further involvement in the European context.

Shortly after the Working Week, Andrew Morley was able to attend the ICEC Congress in Toronto with the object of bringing to life the ten year old MoU between ICEC and FIG. This was a positive meeting and work is in progress to identify and develop projects of mutual interest to the two memberships. In November the chair attended the biennial ICEC Europe Regional meeting in Rome.

Andrew Morley attended the first meeting of a Commission 10 interest group of African quantity surveyors held during the AAQS triennial conference in Accra, Ghana in August. It is hoped that this grouping arrangement will work to overcome some of the logistical issues that have previously limited African participation in Commission work.

Co-operation with United Nations

Co-operation with United Nations

The Global Land Tools Network (GLTN) held a Land Professionals Workshop on Gendering Land Tools, in Bagamoyo, Tanzania from 10-11 March 2008, this workshop was co-hosted by Commission 8 and Dr. Diane Dumashie on behalf of FIG. GLTN remits to develop pro poor land tools that are gender sensitive is one of the core objectives of the network. The workshop discussion was set in the context of the gender mechanism for gendering land tools, and gave careful consideration of how tools can be made responsive to gender and what methodology would enable the gendering of existing land tools. This meeting brought together 12 participants from Sub Saharan Africa, Europe and Asia Pacific to collectively bring their professional knowledge and experience to the network debate and contribute to a road map that will identify the way forward. The future steps include setting up the Gender Mechanism Expert Group, which will necessitate identification of stakeholders including professional groups.

UN/ECE organised a *Workshop on Legal Empowerment of the Poor* in Bergen, Norway, 10–11 April 2008. The event was being hosted by the Mapping and Cadastre Authority of Norway (Statens Kartverk), in association with the United Nations Economic Commission for Europe's (UN ECE) Working Party on Land Administration (WPLA) and was attended by 110 participants from about 36 countries, amongst them Vice President **Paul van der Molen** and **Chryssy Potsiou**, Chair of Commission 3. The conference aimed at presenting outcomes of the work of the Commission on Legal Empowerment of the Poor, and discussing its relevance for the UN ECE region.

FAO/UN-HABITAT Expert Group Meeting (EGM) on Guidelines for Addressing Land Issues after Natural Disasters was held at the UN-HABITAT Office in Geneva, 21-23 April 2008. The meeting was invited by Paul Munro-Faure, Chief, Land Tenure and Management Unit, FAO; and Clarissa Augustinus, Chief, Land, Tenure and Property Administration, UN-HABITAT. The EGM was organised to contribute to the process of developing Guidelines and a Toolkit for addressing Land Issues after Natural Disasters. The meeting included about 40 invited experts from the UN Agencies, humanitarian organisations, and the land profession. FIG President Stig Enemark represented FIG that is currently considering how best to contribute addressing the land issue after natural disasters. This may include a number of activities ranging from policy development in cooperation with the UN agencies to professional support in actual disaster situations in cooperation with other professional organisations.



GLTN Advisory Board Meeting at the UN-HABITAT Office, New York, 7 May 2008.

President Enemark attended the Global Land Tool Network International Advisory Board (IAB) Meeting in New York 7 May 2008 during the 16th Meeting of the UN Commission for Sustainable Development (CSD-16) 5-16 May 2008. The GLTN IAB is established to provide objective advice on issues related to the GLTN policies, operational strategies and projects. IAB consist of representatives of the various 7 segments of GLTN partners, where FIG represents the international professional bodies. The meeting in New York was the second of IAB and chaired by President Enemark due to apologies from the IAB Chairperson, Mrs. Agnes Kalibbala, Uganda. The key issues included an evaluation of the overall GLTN activities during the last year. During the CSD-16 a range of side-events took place. One of these organised by UN-HABITAT, related to Gender and Land and included a presentation from Dr. Diane Dumashie, Chair of Commission 8 entitled "Gendering Land Tools: from Policy to Practice" and showing the results of the UN-HABITAT/FIG workshop held in Bogamoya, Tanzania, March 2008 on Land Tools: Developing Criteria for Gender Sensitivity.

International Seminar on State and Public Land Management was organised by FIG Commission 7 and the Consiglio Nazionale Geometri e Geometri Laureati in co-operation with FIG Commission 9 and the Food and Agriculture Organization of the United Nations (FAO) Land Tenure and Management Unit in Verona, Italy 9–10 September 2008. The Seminar preceded the Annual Meeting of FIG Commission 7, organised in close cooperation with CNGGL. Both events attracted land professionals from all over the world.



Richard Trenchard, FAO, Clarissa Augustinus, UN-HABITAT, and Stig Enemark, FIG at the FAO/UN-HABITAT Expert Group Meeting in Geneva in April 2008.

Co-operation with United Nations



Dialogue 2 at WUF – Promoting Social Equity and Inclusiveness – Li Guo, Senior Agricultural Economist, World Bank; Stig Enemark, President, International Federation of Surveyors (FIG); Ms. Rita Payne, former Senior Producer BBC's Asia Today (moderator); Ms. Kyung-wha Kang, Deputy High Commissioner for Human Rights, Office of the High Commissioner for Human Rights; Mr. Anders Knape, President, Swedish Association of Local Authorities (SALAR), Sweden.



President Enemark at the WUF conference in Nanjing.



Summit of key UN agency people: From left: Paul Munro-Faure (FAO), Mika Törhönen (FAO), Clarissa Augustinus (UN-HABITAT), and David Palmer (FAO) at the FAO EGM in Rome in November 2008.

The international seminar aimed to help raising global awareness of problems associated with state/public land and its management, to improve knowledge of good practices in this area, and encourage these to be addressed in new development initiatives. Introductions were made by Stig Enemark on work of FIG in this area and Mika Törhönen on the work of FAO. It was observed that poor governance of public lands disproportionately affects the poor. There is a need for a pro-poor policy on public lands because of dependence of rural poor on such lands. There are different types of state lands - a 'continuum' can be constructed State lands deliver public services that individuals cannot provide for themselves. State land management can be improved by technical means and by good governance in land administration. Solving this is in fact is a political and social issue - it is about power relationships. Guidelines in relation to this subject will be published in the near future by FAO.

The Fourth World Urban Forum was organised by UN-HABITAT in Nanjing, China P. R. 3–6 November 2008. The theme of this WUF was "Harmonious Urbanization: the Challenge of Balanced Territorial Development." The main topics of WUF included how to tackle rapid urbanisation and its impact on the poor. More than 10,000 participants from non-governmental organisations, community-based groups, urban professionals and academics to governments, local authorities, and national and international associations were at the forum. Through a series of round-table discussions, seminars and dialogues, participants exchanged ideas and

discussed formal and informal ways to come up with action-oriented proposals to create sustainable cities.

FIG was represented by President Enemark, who was one of the keynote speakers in Dialogue 2 - Promoting Social Equity and Inclusiveness, which was one of the six core sessions of the WUF. His presentation included the launch of the report from the FIG/UN-HABITAT seminar in Stockholm "Improving Slum Conditions through Innovative Financing" and information about FIG contribution to the Global Land Tool Network (GLTN). In the GLTN Roundtable he had a larger presentation on the report and on the FIG role in promoting pro poor land tools. President Enemark attended also the meeting of the International Advisory Board of GLTN that made the work plan for GLTN for the next years, in which FIG will play a key role.

At the Habitat Professionals Forum meeting President Enemark gave the leadership of the HPF to the International Federation of Housing and Planning. New initiatives were introduced to increase the number of active professional groups in the forum.

President Stig Enemark attended the Expert Group Meeting on Voluntary Guidelines on Responsible Governance of Tenure of Land and other Natural Resources at FAO Headquarters, Rome, Italy, 24-25 November 2008. FAO, and partners such as the World Bank, UN-HABITAT, IFAD (International Federation of Agricultural Development), and FIG have been working since 2005 on governance of land administration to raise awareness and produce guidelines. A good example of this is the FAO publication on Good governance in land tenure and administration. As the next step FAO embarks on assisting countries wishing to develop a formal policy response to the problems of weak governance and corruption. This work is intended to result in voluntary guidelines for responsible governance of tenure of land and other natural resources prepared jointly by governments, civil society and international organizations and approved by FAO's member nations, as well as other interested parties. This EGM included a group of around 80 participants representing about 60 institutions from all regions in the world. The aim of the meeting was to help FAO to finalise a discussion paper called Towards Voluntary Guidelines on Responsible Governance of Tenure of Land and other Natural Resources. This paper will lay the base for regional and civil society consultations in 2009, which will lead to the preparation of the First Draft Voluntary Guidelines at the end of 2009. One of the consultation seminars will take place at the FIG regional conference in Vietnam.

Co-operation with Professional and Regional Organisations

Co-operation with professional and regional organisations

Vice President Matt Higgins attended the Munich Satellite Navigation Summit in Germany, 19–21 February 2008. The meeting is really is a "Summit", in that it deals with the latest developments but does so with a focus on the policy aspects. As such the Summit is a quite unique format. It also has the advantage of attracting senior decision makers, making it an ideal event for high level networking. The sessions were structured as panels where speakers gave short explanations of the status of their topic and then form a panel that is questioned by the session chair. In the Summit program, there were many excellent presentations on latest status and policy developments relating to all the major providers of GNSS, including the EU, USA, Russia, India, Japan and China.

President Stig Enemark attended the XXI ISPRS Congress (The International Society for Photogrammetry and Remote Sensing) and the Annual meeting of the Joint Board for Geospatial Societies (JB-GIS) in Beijing, China P. R., 3–11 July 2008. The theme of the congress was "Silk Road for Information from Imagery" which symbolises the transfer from the last ISPRS congress in Istanbul, to Beijing following the Silk Road used by traders since 200BC thus recognizing the global aspects of the congress by bringing nations and cultures together. The congress was organised by the State Bureau of Surveying and Mapping in China and sponsored by the Chinese Society of Geodesy, Photogrammetry and Cartography (FIG member association). President lan Dowman recognised the recent earthquake in Wenchuan that has also demonstrated the immense importance of photogrammetry and remote sensing in disaster risk management. Geospatial information has become a key component of prediction, emergency response and recovery. The Congress included three plenary sessions, a range of workshops, poster sessions, and more than 150 technical sessions. President Enemark presented a keynote entitled "Capacity Building for Land Governance in Support of the Global Agenda". He also chaired and gave an introductory presentation at a special session on Education and Capacity Building in Geomatics.

The meeting of the Joint Board of Geospatial Information Societies included some fruitful information on current activities and discussions on future cooperation and collaboration between the members. A key issue is about development of the Geographic Information Knowledge Network (GIK Network) that is a huge common project led by GSDI to serve the global geographic information community at



Members of the JB-GIS in Beijing: Prof. William Cartwright (Australia), President of ICA; Dr. Dorota A. Grejner-Brzezinska (USA), IAG; Prof. Stig Enemark (DK); Prof. Ian Dowman (UK), President of ISPRS; Mr. Bas Kok (NL), President of GSDI; Mr. Mark Cygan (IMTA); Dr. Orhan Altan (Turkey), Secretary General and Incoming President of ISPRS; Mr. Rodrigo Barriga Vargas (Chile), Observer from PAIGH; Dr. David Fairbairn (UK), Secretary General of ICA.

large. Another key project is about establishing an ad hoc committee on Risk and Disaster Management.

The 39th Conference of the French Chartered Surveyors and 1st Conference of European Surveyors, Strasbourg, France, 17-19 September 2008. The conference was organised by Ordre des Geométrès-Experts (OGE) in cooperation with the two European surveyors' organizations the CLGE (Council of European Geodetic Surveyors) and GE (Geométrès Europas). The main aim of this European Conference was to raise awareness of the surveying profession and increase its exposure among various European institutions and EU consumers generally both in France and across Europe. The opening session included keynote addresses from Pierre Bibollet, OGE President, Alain Gaudet, GE President, Henning Elmstrom, CLGE President, and Francois Mazuyer, Vice President of OGE and general rapporteur of the conference. President Stig Enemark concluded his keynote presentation by "FIG sees the European region as a very strong partner in building and enhancing the global standing of the surveying profession."

The conference was organised around three main themes: surveyor and advances in technology: making sustainable development part of the equation; law, the surveyor and property: what areas of expertise for what guarantees; and surveyors and the consumer: matching services to requirements. The conference was attended



Beijing City Centre with the Forbidden City and Tiananmen Square



Pierre Bibollet, President of the French Ordre des Geométrès-Experts and FIG President Stig Enemark at the OGE conference in Strasbourg.

Co-operation with Professional and Regional Organisations

Work Plan 2007–2010 – Building the Capacity

Promoting and Enhancing the Role of FIG

- Professional development
- Capacity building and institutional development
- Global development
- Linking the global agenda and individual surveyors

Continuing and Enhancing the Dialogue with the Member Associations

- · Promoting the benefits of being a member
- Increasing the membership base
- Ongoing implementation of the information and communication policy
- Establishing a forum for mapping agency chief executives
- Establishing a forum for corporate members

Promoting FIG as a Global Organisation

- Encouraging global representation in Council and commission officers
- Encouraging global distribution of and representation at FIG conferences
- Interacting with regional organisations and respecting cultural diversity

Responding to the Millennium Development Goals

- Developing an FIG policy on the MDGs in cooperation with the UN agencies and the World Bank
- High level FIG/WB conference in 2008 to promote the FIG global profile in this area

Revising the Conference Structure

- Even years: Major conference such as the FIG Congress or a major Working Week
- Odd years: Working Week and regional conference in partnership with the UN organisations
- Council initiated expert symposia on topical issues e.g. linked to national events

Empowering ACCO and the Commission Activities

- ACCO as a dynamic forum for strategic advice and professional development
- Enhancing the profile of the technical programme at the conferences including peer reviewed papers
- · Establishing an online FIG journal
- Establishing Task Forces to deal with inter-commission activities and policy implementation

Sustaining the FIG Office Administration and Finances

- Administration
- Finance
- Meetings
- Events

by more than 1,000 participants with more than 100 from outside France and with a strong representation from Francophone Africa. President Enemark also attended a meeting of the Francophone Group of Surveyors. The conference concluded by adopting a document of recommendations that was signed by the three presidents of OGE, CLGE, and GE. The recommendations are focused on the role and professional status of the European surveyor.

Prof. Pedro Cavero, FIG Ambassador for Latin America, attended the X International Congress on Surveying, Cadastre, Geodesy and Geomatics that was held in San José, Costa Rica, 18-20 September 2008. The conference was organised by the Colegio de Ingenieros Topógrafos de Costa Rica CIT/CFIA and co-sponsored by FIG. 360 participants from Costa Rica and several neighbouring countries attended this bi-annual congress. On the 19th September there was the hand over of the Spanish version of the Costa Rica Declaration from FIG to the Colegio by Prof. Cavero. President Juan Manuel Castro Alfaro confirmed to deliver the report to different governmental departments in Costa Rica and further offered it to the foreign delegates of the congress to bring it to their governments. A meeting was organised to discuss about establishing a surveyors' association for Latin America. This Latin American surveyors association would link professionals of the whole continent in all fields of common interest whether they are professional, educative or related to free movement of labour, etc. This meeting was attended by surveyors from six countries from the region.

Vice President Matt Higgins attended the Third Meeting of the International Committee on Global Navigation Satellite Systems (ICG) in Pasadena, California, USA, 8-12 December 2008. The ICG has been formed as a result of recommendations of the UN Committee on the Peaceful Use of Outer Space (COPUOS), as ratified by the General Assembly of the UN. The United Nations Office for Outer Space Affairs (UN OOSA) acts as the secretariat for the ICG. FIG has a MoU with UN OOSA. A major development for the surveying and geodesy community at ICG-3 was the formation of a Task Force on Geodetic References. The proposed membership of the Task Force means that for the first time ever, there will be a single forum where experts from the user community (including FIG and the International Association of Geodesy, IAG) can meet directly with experts from the GNSS providers. A similar Task Force has been established on Time References.



Prof. Pedro Cavero making his welcome address at the opening ceremony of the conference in Costa Rica in September 2008. Other speakers were Ms. Eugenia Flores Vindas, Minister of Science and Technology, Costa Rica, Eng. Jorge Badilla Pérez and Eng. Juan Manuel Castro Alfaro.

Visits to Members

Visits to members

The FIG Council members and representatives of the Federation have visited following member associations and events during 2008.

President Stig Enemark attended TOP-Cart 2008, the International Congress on Geomatics and Surveying Engineering - IX National Congress of Surveying Engineers in Valencia, Spain, 18-21 February 2008 as a key note speaker. The focus of the conference was to emphasise before the public authorities and the society the role of the surveying profession at national and international level. A special focus was given to developing the cadastre in Spain and enhancing the role of the surveying profession within the cadastral area, as is the case in most countries throughout the world. The conference was organized by the Spanish Association of Surveyors in cooperation with the Technical University of Valencia. Plenary session on the cadastre included presentations from Jesús S. Miranda Hita, Director of the Spanish Cadastre; Prof. lan Williamson, University of Melbourne; and President Enemark. The conference was attended by more than 500 delegates with about 450 from Spain. Furthermore 170 students and more than 50 exhibitors made the events a great platform for networking and professional development. The conference included about 20 sessions with about 90 papers presented.

President Enemark attended the International Seminar on Land Management at the Ministry for Municipal and Rural Affairs, Deputy Ministry for Land and Surveying, Riyadh, Kingdom of Saudi Arabia, 5-6 April 2008. The focus of the conference was to contribute to the development of basic land policy principles for the Kingdom of Saudi Arabia. The land information policies and actual databases are already well developed under the Deputy Ministry of Land and Surveying; and the perspectives for developing a full land management system including a modern approach to land tenure, land valuation, and land use control are currently debated. The seminar included a range of presentations from invited experts such as Prof. Holger Magel, Honorary President of FIG; Prof. Gottfried Konecny and Prof. Hans Knoop from Germany.

President Enemark attended the international congress and exhibition *Map Middle East 2008* in Dubai, United Arab Emirates, 8–10 April 2008. The Congress was organized by GIS Development, a corporate member of FIG, and included a range of plenary sessions on geospatial policies, technology, and best practice as well as a number regional sessions on municipal GIS. A major exhibition presented the latest geospatial technology developments with about 50 companies and organisations. President



Prof. Pedro Cavero, Prof. Ian Williamson, FIG President Stig Enemark, and Director Jesús S. Miranda Hita at TOP-Cart 2008.



Deputy Minister for Land and Surveying Dr. Al Ruwaished, FIG President Prof. Stig Enemark, and Assistant Deputy Minister for Land and Surveying Muhammad Alrajhi who was hosting the meeting in Riyadh.

Enemark gave his keynote presentation "Land Management and Spatial enabled Government" in the plenary session on Geospatial Policies. Plenary sessions also included presentations from Prof. **Harlan Onsrud**, Executive Director, GSDI; Prof. **Mike Jackson**, Nottingham University, UK; and Dr. **Derek Clarke**, Department of Land Affairs, South Africa.

President Enemark attended the International Conference Policy meets Land management: Contribution to the Achievement of the Millennium Development Goals", in Munich, Germany, 17–18 April 2008. The Conference was hosted by Prof. Holger Magel. The Conference was focused on the contribution of sound land policies and proper land management to the achievement and implementation of the Millennium Development Goals. A special focus was given to reflecting the on the German contribution in this regard, but also the more global perspective were presented and discussed. President Enemark gave a keynote presentation on "Global partnerships in Land Management".

Vice President **Matt Higgins** attended the 4th International Exhibition and Scientific Congress "GEO-Siberia-2008" was organised by the Siberian State Academy of Geodesy (SSGA) and the International Exhibition Centre Siberian Fair in Novosibirsk; Russian Federation 22-24 April 2008. This year's event was devoted to the 75th anniversary of SSGA. There were some 3,000 participants overall with approximately 100 companies in the exhibition. In the conference there were 18 technical sessions with 450 presentations. The event has excellent participation from within Russia and surrounding countries and is representative of the whole of the Central Asian region. FIG Commissions 5 and 6 co-sponsored the conference.

At the occasion of its 161st anniversary, the General Directorate of Land Registry and Cadastre together with the FIG Turkish member association Chamber of Surveying and Cadastral Engineers organised the 2nd Cadastral Congress in the Turkish capital Ankara 21–24 May 2008. Vice President **Paul van der Molen** repre-



Prof. Mike Jackson, Prof. Harlan Onsrud, Prof. Stig Enemark, and Dr. Derek Clarke in Dubai at Map Mid East.



Vice President Matt Higgins outside the Siberian State Academy of Geodesy SSGA at Geo-Siberia 2008.



Prof. Damir Medak, President Stig Enemark, and President Petar Nikolic.

sented FIG at the meeting that was attended by about 500 colleagues. Prof. van der Molen delivered a key-note speech, addressing the view of FIG on land administration world wide, the development and trends, and the role of land valuation for society.

President Enemark visited the Croatian Geodetic Society at the 15th biannual meeting of Croatian surveyors in Rovijn, 22–25 May 2008. The Croatian Geodetic Society is the umbrella organisation for all surveyors and geodesists in Croatia with more than 1,500 members. It has been a member of FIG since 1996. The visit was hosted by the President **Petar Nikolic** and Prof. **Damir Medak** and provided a great

opportunity to experience the spirit of the Croatian surveyors. President Enemark gave the key note address at the meeting entitled "The Land Management Challenge: The Role of the Surveyors in Support of the Global Agenda". The presentation explained about the need for – next to the geodetic and technical disciplines of surveying – also to include the areas of land tenure, land value, land use, and land development as key areas of expertise for the surveying profession. The meeting was attended by around 900 delegates that are almost two thirds of all members.

President Enemark and the FIG Director visited Hanoi, Vietnam 8-11 July 2008 for preparations of the 7th FIG Regional Conference that will take place in Hanoi 19-22 October 2009. During the visit the FIG representatives met with the Council of the Vietnam Association of Geodesy, Cartography and Remote Sensing, VGCR and several representatives of the Vietnamese administration on surveying. mapping and land administration. During the visit President Enemark visited the Ministry of Natural Resources and Environment where they met with Mr. Nguyen Van Duc, Vice Minister for Natural Resources and Environment, and representatives from departments of survey and mapping; environmental protection; and land administration that is in charge for the big land administration project that is on the way in Vietnam. There are several international projects in Vietnam that are of interest for surveyors. The Vice Minister confirmed the full support of the Vietnamese government to the conference.

President Enemark visited Sydney 1 August 2008 to meet with representatives of the local organising committee for hosting the *FIG XXIV Congress* in Sydney 11–16 April 2010.

Vice President Paul van der Molen visited the Institution of Surveyors of Tanzania in Dar es Salaam in August 2008 where he met with Prof. Simon Ndyetabula President and Mr. Nassor Duduma, Secretary General of IST. In the discussion IST informed FIG about priority issues of the Tanzanian surveyors. Substantial attention was given to the ethical standards of the profession in Tanzania, where the Institution acts as an advisor to the Government's National Council of Professional Surveyors. The Council issues and maintains the licenses of the private surveyors. It appears that the Institution aims at keeping high ethical standards, to guarantee trust of the Tanzanian people in the surveying profession. The Institution is active in promoting the profession in the Tanzanian society while at the same time promoting professional advancement through seminars and courses.

FIG Director attended INTERGEO 2008 in Bremen, Germany 1-2 October 2008. The

visit was mainly used for discussions with FIG corporate members to discuss future co-operation and new concept of partnership between FIG and its corporate members. INTERGEO was for three days the focal point of the international geo community where over 15,000 experts from all five continents attended the world's biggest congress trade fair for geodesy, geoinformation and land management. INTERGEO 2008 was also historical in the sense that President of DVW **Hagen Graeff** opened the INTERGEO for the last time as he stepped off from the DVW presidency at the end of this year.

The FIG Director attended INTERGEO 2008 as the FIG representative. He attended the Opening Ceremony and some of the conference sessions as well as the exhibition. During the tradeshow he had also several meetings with the major FIG corporate members who as normally attended the tradeshow. INTERGEO offered excellent opportunities not only to get familiar with the latest development in technology but also to improve co-operation between the corporate members and FIG. Good discussions on co-operation were had among others with e.g. Trimble, ESRI and Bentley on general co-operation and participation to the next FIG events in Eilat, Hanoi and Sydney. The FIG Director met also with representatives of several FIG member associations and members including Australia, Austria, Germany, Ghana, Russia and Ukraine.

President Enemark attended the Annual Conference of the Society of Chartered Surveyors, Dublin, Ireland, 17 October, 2008, entitled Ireland's Future in a Global Economy. The oneday conference included six key presentations addressing the conference themes e.g. from following perspectives banking and property in Ireland and abroad; forecast for Irish construction; and Ireland in a global economy from a developer's perspective. President Stig Enemark talked about property development and the role of the global surveying profession. The conference was very well attended and provided a useful insight on the role and also opportunities of the surveying profession in Ireland during the current financial crisis.

President Enemark attended the event of the *Michael Long Memorial lecture* on the evening before the conference and gave a key presentation on the Role of the Surveying profession in Contributing to Society. **Michael Long** was the founder of the Land Surveying (Geomatics) division in the Society of Chartered Surveyors and was strongly committed to the FIG activities. Finally, he gave a lecture to the students at Dublin Institute of Technology that offers a key program in surveying.



Minister Faruk Nafiz Özak and FIG Vice President Paul van der Molen meeting at the Congress and discussing the Turkish bid for hosting the FIG Congress 2014.

President Enemark together with Vice President Matt Higgins and FIG Director visited Sydney 10-14 November to discuss the themes and arrangements of the FIG Congress 2010 that will be held 11-16 April 2010 at the Sydney Convention and Exhibition Centre At the meetings the theme of the conference was confirmed to be "Facing the Challenges - Building the Capacity". In addition to the opening ceremony there will be four plenary sessions with topics related to big challenges that are facing surveyors and mankind (climate change, disaster risk management and good land governance), to spatially enabled society and technological futures (as positioning infrastructures and information mobility). The technical programme allows 8-10 parallel technical sessions and workshops that can accommodate up to 600 presentations. As usual, the option for peer review and non peer review papers will be offered.

President Enemark met during his visit representatives of different Australian associations representing surveyors in New South Wales and in Australia. They expressed great enthusiasm to the congress that is expected to gather more than 2,000 surveyors to Sydney. FIG 2010 will be the only significant conference in the Asia-Pacific region in 2010. The congress will offer a real good reason to visit Australia, if you have



President Stig Enemark, FIG and President Võ Đang Hùng, VGCR signed the agreement on organising the 7th FIG Regional Conference in Hanoi.



Hagen Graeff, DVW President giving his farewell address at Intergeo in Bremen.

Visits to Members



Paul van der Molen (left), Simon Ndyetabula (middle), and Nassor Duduma (right).



ISA President Jim Curnow and FIG President Stig Enemark sign the Joint venture Agreement for the FIG Congress 2010. Back: Mark Gordon, Paul Harcombe, Matt Higgins and Jonathan Saxon.



Dr. Sarkis Fadous, President of AUS, Dr. Dalal S. Alnaggar, FIG Vice President, Aziz Hilali, President of ONIGT and Prof. Stig Enemark, FIG President at the ONIGT Headquarters.

not done it earlier or if you just want to return for another visit. In addition to the technical and scientific programme there will be an entertaining social programme full of Australian friendship and hospitality. The tradeshow is expected to be the bigger than any normal FIG congress and it will attract also attendees outside the congress participants. The Young Ambassadors are planning a special programme for students and young surveyors prior to and during the congress.

President Enemark also visited the Department of Lands of New South Wales, meeting with **Warwick Watkins**, Surveyor General, **Des Mooney**, General Manager LPI and **Paul Harcombe**, Chief Surveyor LPI and even more importantly the Congress Director of FIG 2010. The visit stated clearly that Sydney and Austral-

ian surveyors have lot to offer for international participants in both professional and social aspects.

President Enemark, Vice President Dr. **Dalal S. Alnaggar** and the FIG Director visited Morocco 16–20 December 2008 in conjunction to the launch of the *FIG Working Week 2011*. During the visit they attended the seminar organised by ONIGT and had meetings with the Council of ONIGT, the organising committee of FIG 2011, representatives of the Moroccan government, parliament and as well as tourism authorities. The delegation also had the opportunity to meet with the Moroccan surveyors both in Rabat and in Marrakech.

FIG Working Week 2011 will be hosted jointly by FIG and the Ordre National des Ingénieurs Géomètres-Topographes, ONIGT. This preparatory visit was organised to introduce FIG and the conference to the authorities and partners in Morocco as well as to the members of ONIGT. The visit offered FIG representatives a good opportunity to get familiar with the conference preparations and facilities in Marrakech. Marrakech is already familiar to FIG members as was the venue for the 2nd FIG Regional Conference in December 2003. All those who participated this regional conference are fully convinced that Morocco and Marrakech will offer an excellent venue for the Working Week both what comes to professional quality, technical facilities and social programme.

The representatives of FIG, ONIGT leaders and Dr. Sarkis Fadous, President of the Arab Union of Surveyors met during the visit with the Mr. Karim Ghellab, Minister of Public Work and Transport who same as Ministry of Tourism and Ministry of Housing, Planning and Urban Development confirmed their full support to the conference. The delegation visited also the Moroccan Parliament where they met with Mr. Mostapha Mansouri, Speaker of the Moroccan House of Representatives. The launching seminar of FIG 2011 was opened by Mr. Aziz Hilali, President of ONIGT. Other presentations were made by Dr. Mohammed Ettarid, Congress Director FIG 2011, President Enemark, Dr. Fadous on behalf of AUS and representatives of Moroccan authorities and professional organisations. The meeting was attended by about 100 people.

After the meetings in Rabat President Enemark together with the Director and representatives from ONIGT visited Marrakech to see the venues of the Working Week and to meet with the surveyors from Marrakech. The meeting on Saturday morning gathered more than 30 interested surveyors to discuss the local contributions to the FIG 2011 programme.

Permanent Institutions and Communication

Permanent Institutions

FIG has two permanent institutions: The International Office of Cadastre and Land Records - OICRF, www.oicrf.org, and The International Institution for the History of Surveying and Measurement - Permanent Institution of FIG (IIHSM), www.fig.net/hsm. The FIG Foundation is in addition an independent body within the Federation.

OICRF maintains a digital library that contains approximately 7,900 publications (1st of January 2009), which include things such as conference documents, magazine articles and reports on land administration. All of the available documents and the most recent publications can be accessed electronically at www.oicrf.org and downloaded in PDF format. In 2008 the digital library got about 70,000 hits. This number is based on the application of new webstat software that counts the hits as produced by users, this does not include hits produced by search engines - which were included in earlier OICRF reporting. OICRF is hosted by the Netherlands Cadastre, Public Registers and Mapping Agency.

The International Institution for the History of Surveying and Measurement prepared a 1½ day symposium in conjunction to the Working Week in Stockholm. This was attended by around 50 colleagues with a large representation from Africa. Delegates had an opportunity to study and to read all Tycho Brahe contribution, in the Royal Library during the Working Week period. A separate special session was organised for African colleagues to discuss the. link from the Struve Arc to the 30th Meridian via the cross Mediterranean link from Crete to North Africa. The political situation in this area is actually difficult with some of the countries involved not answering any communications but we continue to work on it. The General Assembly approved our efforts to link the two meridians and to foster further research.

Jim Smith has prepared with colleagues from the UK and South Africa a book on the History of the Tellurometer that should be published very soon. It is hoped that there will be a one-day meeting in Cape Town in 2009 to belatedly celebrate the 50th anniversary

of when the system was invented and

Jan de Graeve and Jim Smith completed a 1,100 page translation, from French to English, of the final reports of FGW Struve originally published in 1857. The initial work on this was sponsored by Norway and Sweden.

Members of the IIHSM also participated in the two-yearly meeting of all countries involved in the Struve World Heritage Monument. This was held in the Latvian town of Jacobspils. In addition to technical presentations there were visits to two of the survey stations to take part in inaugural celebrations.

Communication

The main tools for communication of the Federation are the FIG web site www.fig.net and different newsletters (both as soft and hard copies) and printed material and publications and CD-ROMs.

The web site includes e.g. the work plan of the Council and the commissions; contact details of Council members, member associations, affiliates, corporate members, academic members, commission officers and commission delegates; forthcoming events; and FIG publications and conference reports.

The FIG annual review - an overview of major activities and achievements and the main medium of external communication. This is supported by a monthly e-Newsletter which is sent free of charge to all subscribers. All commissions have also their newsletters that are published 1-2 per year and posted on the commission's web site.

In the FIG publications series the federation publishes formal policy statements and ethical, educational and technical guidelines, these are also available on the FIG home page. Proceedings of FIG conferences and of selected technical seminars sponsored or co-sponsored by FIG's commissions and member associations are published normally on a CD-ROM and they are also available on the FIG home page. FIG publishes also on the web site a monthly article that is selected from a conference or event and that is of general interest.

FIG Publications 2008

No 39, 2008

FIG Work Plan 2007-2010



This publication includes the work plans of the FIG Council and ten technical commissions for 2007–2010.

No 40, 2008

FIG Statutes, Internal Rules and Guidelines



This publication includes the FIG statutes, internal rules and other regulations.

No 41, 2008

Capacity Assessment in Land Administration



This Guide, developed in cooperation with FAO, is offered as a tool for improving existing land administration systems through in-country self-assessment of the capacity needs, especially in developing and transition countries where the financial resources often are limited.

No 42, 2008

The Road towards More Sustainable



The aim of this publication is to explore how surveyors can be better prepared to work with international agencies, national and local government in this area. The publication is the result of FIG Working Group 8.3 and sets the road ahead in this area.

No 43, 2008

Costa Rica Declaration on **Pro-Poor Coastal Zone Management**



The coastal areas are fragile and include a range of rights and interests. FIG supports the right of poor coastal communities to thrive, and retain ongoing access to coastal resources. This publication is a result of 6th FIG Regional Conference held in San José, Costa Rica, 2007.

No 44, 2008

Improving Slum Conditions through Innovative Financing

Summary report of the joint FIG/UN-HABI-TAT seminar that took place in Stockholm, Sweden on 16-17 June 2008.



Panel at the Closing Session: Joan Kagwanja, Economic Affairs Officer, UN-ECA, chair of the closing session (left), Paul van der Molen, the Netherlands, Clarissa Augustinus, UN-HABITAT, Cheryl Morden, IFAD, Jolyne Sanjak, MCC, Helge Onsrud, Norway and Alain Durand-Lasserve, France and Paul Munro-Faure, FAO.



The World Bank Headquarters, Washington, D.C.

FIG/ World Bank Conference "Land Governance in Support of the Millennium Development Goals: Responding to New Challenges" – Washington DC, USA 9–10 March 2009

The FIG – WB Conference "Land Governance in Support of the Millennium Development Goals: Responding to New Challenges" took place at the World Bank Headquarters in Washington DC, 9–10 March 2009. The conference was organised by the International Federation of Surveyors and the World Bank. The general aim was to emphasise the important role of Land Governance in implementing the Millennium Development Goals (MDGs) and to show how FIG and the WB work in parallel in this regard. The Conference was attended by about 200 invited international experts representing governments,

UN agencies, development agencies, professionals, academia and private sector.

The conference was divided on six themes: Land governance for the 21st century; Building sustainable, well-governed land administration systems'; Securing social tenure for the poorest; Making land markets work for all; Improving access to land and shelter; and Land governance for rapid urbanization. Together with opening and closing sessions, donators session and country reports in total around 80 papers were presented in 20 sessions.

In the organising committee FIG was represented by President Stig Enemark and **Paul van der Molen**. Leading from the World Bank was **Klaus Deininger**, Lead Economist, World Bank Land Thematic Group. The gold sponsors of the event were ESRI, Trimble, Dutch Kadaster and GTZ and silver sponsors Leica Geomatics and ITC. The main outcomes of the conference and a joint FIG/WB declaration will be published in the FIG publication series.



FIG President Stig Enemark, Inga Björk-Klevby (Deputy Executive Director, UN-HABITAT, Mark Crackler, Director, WB ARD, Klaus Deininger, WB and Paul van der Molen, FIG.

FIG Working Week 2009 – Surveyors Key Role in Accelerated Development, Eilat, Israel 3–8 May 2009



Eilat is a great destination for the FIG Working Week and for holidays.

The FIG Working Week 2009 will be held in Eilat, Israel, 3–8 May 2009. This is the third FIG Working Week and General Assembly under the current Council and at the same time the last before the FIG Congress 2010. This Working Week is hosted jointly by FIG and the Association of Licensed Surveyors in Israel (ALSI).

In the technical programme of the FIG Working Week 2009 there are about 250 papers in almost 60 technical sessions and workshops. The sessions cover all FIG Commissions and include e.g. a Forum for Director Generals of national mapping and cadastre agencies.

Technical tours are offered to the Israel–Egypt and Israel–Jordan boundaries; to the research tunnel at Mount Amram; to the copper mines of Timna; and to the City of Eilat.



Local organising committee of FIG Working Week 2009: Yoav Tal (left), Joseph Kraus, Chair of the Organising Committee and President of ALSI, Joseph Forrai, Haim Srebro, Congress Director, and Moshe Fogel.

7th FIG Regional Conference Spatial Data Serving People in Hanoi, Vietnam, 19–22 October 2009



President Stig Enemark and Nguyen Van Duc, Vice Minister for Natural Resources and Environment

The 7th FIG Regional Conference will take place in Hanoi 19-22 October 2009. The theme of the conference is Spatial Data Serving People - Land Governance and the Environment - Building the Capacity. Each of the three days of the technical conference has a specific theme and keynote presentations: Day 1: Land Administration (Land administration in Vietnam; World Bank projects in the South East Asia region; and Land acquisition in developing economies); Day 2: SDI and the Environment (SDI developments in Vietnam; Climate change and disaster risk management: and Decentralisation and environmental management); and Day 3: Capacity Building: (Professional standards and ethics; Surveying education in Vietnam and SEA region: and Promoting public private partnership). Integrated to the FIG Regional Conference the Food and Agriculture Organization of the United Nations (FAO) will be organizing a Regional Conference on Voluntary guidelines for responsible governance of tenure of land and other natural resources.

Visit to Ha Long Bay (Vietnamese: Vinh Ha Long) which is a UNESCO World Heritage site and a candidate to the New 7 Wonders of the world will be a unique destination for the joint technical tour on the last day of the conference.

The concept of the regional conference will follow the concept of previous FIG regional conferences that has proved to be successful. The conference will last for four days: three days for technical sessions and one day to a joint technical visit to Ha Long Bay with a cruise in this magnificent nature heritage.

As result of the conference an FIG publication "Hanoi Declaration on Land Acquisition in Developing Economies" will be prepared as an outcome of the conference. The organisers

The joint technical tour for all participants will bring you to Ha Long Bay (Vietnamese: Vinh Ha Long) that is a UNESCO World Heritage site and a candidate to the New7Wonders of the world.

expect 300–350 participants to attend the conference. The participants are expected to come in equal parts from overseas, region (East and South East Asia) and from Vietnam.

The Vietnam Association of Geodesy, Cartography and remote Sensing, VGCR is very well prepared for the conference and will do its utmost to make the conference a great experience and success. President **Dang Hung Vo**, Secretary General **Trinh Anh Co**, Conference Director **Vo Chi My** and members of the Board of VGCR and the organising committee are well prepared to welcome the participants to Hanoi.



The FIG Foundation

The FIG Foundation – Building a Sustainable Future



The FIG Foundation is an independent body under the International Federation of Surveyors.

- The Foundation has been established for the purpose of raising funds to finance surveying education development projects and supporting young surveyors in order to build a sustainable future.
- The Foundation funds shall not be used to support the normal activities of FIG.
- The Foundation is administered by the FIG Office in Copenhagen and directed by a Board of five Directors appointed by the FIG Council.
- The Directors of the Foundation will announce every year the scholarships and grants available.

The first grants were given in 2002 and there after each year. Starting from 2009 the FIG Foundation will offer scholarships to attend FIG conferences. These scholarships will be available for authors of peer review papers coming from universities in developing countries.

The FIG Foundation – How can I contribute?

Companies, associations, institutions, events, surveyors' groups and individuals may contribute to the Foundation by:

- Donations which will be recognised by a plaque or a certificate of different categories reflecting the sum of donation as follows:
 - platinum plaque EUR 25,000
 - gold plaque EUR 10,000
 - silver plaque EUR 5,000
 - bronze plaque EUR 1.000.
- Donations to support specific projects or by offering scholarships. Donors and Benefactors may use the FIG Foundation logo to promote their project donations or scholarships.
- Voluntary donation when registering to FIG events.
- Attending social functions such as the FIG Foundation Dinners held during every FIG Congress and Working Week and other events.

FIG Definition of the Functions of the Surveyor

The definition of the functions of the surveyor as adopted by the FIG General Assembly in 2004:

Summary

A surveyor is a professional person with the academic qualifications and technical expertise to conduct one, or more, of the following activities:

- to determine, measure and represent land, three-dimensional objects, point-fields and trajectories;
- to assemble and interpret land and geographically related information,
- to use that information for the planning and efficient administration of the land, the sea and any structures thereon; and,
- to conduct research into the above practices and to develop them.

Detailed Functions

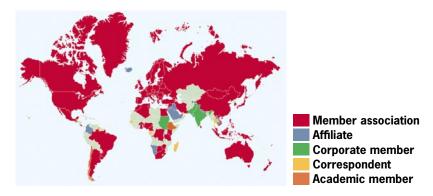
The surveyor's professional tasks may involve one or more of the following activities which may occur either on, above or below the surface of the land or the sea and may be carried out in association with other professionals.

- The determination of the size and shape of the earth and the measurement of all data needed to define the size, position, shape and contour of any part of the earth and monitoring any change therein
- 2. The positioning of objects in space and time as well as the positioning and monitoring of physical features, structures and engineering works on, above or below the surface of the earth.
- The development, testing and calibration of sensors, instruments and systems for the above-mentioned purposes and for other surveying purposes.
- The acquisition and use of spatial information from close range, aerial and satellite imagery and the automation of these processes.
- 5. The determination of the position of the boundaries of public or private land, including national and international boundaries, and the registration of those lands with the appropriate authorities.
- 6. The design, establishment and administration of geographic information systems (GIS) and the collection, storage, analysis, management, display and dissemination of data.
- 7. The analysis, interpretation and integration of spatial objects and phenomena in GIS, including the visualisation and communication of such data in maps, models and mobile digital devices.
- 8. The study of the natural and social environment, the measurement of land and marine resources and the use of such data in the planning of development in urban, rural and regional areas.
- 9. The planning, development and redevelopment of property, whether urban or rural and whether land or buildings.
- 10. The assessment of value and the management of property, whether urban or rural and whether land or buildings.
- 11. The planning, measurement and management of construction works, including the estimation of costs.

In the application of the foregoing activities surveyors take into account the relevant legal, economic, environmental and social aspects affecting each project.

FIG Members (December 2008)

 $\ensuremath{^{\star}}\xspace$) Membership to be decided by the General Assembly in May 2009.



Member associations

Algeria	Ordre des Géomètres-Experts Fonciers				
Argentina	Federación Argentina de Agrimensores				
Armenia	Association of Private Surveyors				
Australia	The Institution of Surveyors, Australia				
Austria	Austrian Society for Surveying and				
/ doc id	Geoinformation				
Belarus	Land Reform Association				
Belgium	Union Belge des Géomètres-Experts				
	Immobiliers				
Benin	Syndicat National des Géomètres-				
	Topographes et Assimilés du Bénin				
Botswana	Botswana Surveying and Mapping				
	Association				
Brazil	Brazilian Society of Cartography, Geodesy,				
	Photogrammetry and Remote Sensing				
	FENEA – Federação Nacional dos				
	Engenheiros Agrimensores				
Brunei Darussalam	Brunei Institution of Geomatics				
Bulgaria	Union of Surveyors and Land Managers in				
	Bulgaria				
	Chamber of Graduate Surveyors from				
Burkina Faso	Bulgaria Association des Geometres et Topographes				
Durkilla Faso	du Burkina				
Cameroon	Ordre National des Geometres du Cameroun				
Canada	The Canadian Institute of Geomatics				
China P.R.	Chinese Society of Geodesy,				
Ollilla F.N.	Photogrammetry and Cartography				
	China Institute of Real Estate Appraisers and				
	Agents CIREA				
Congo D.R.	Federation des Ingenieurs Geometres-				
	Topographes				
Costa Rica	Colegio de Ingenieros Topógrafos de Costa				
	Rica				
Croatia	Croatian Geodetic Society				
Cyprus	Association of Rural Surveying Engineers of				
-	Cyprus				
Czech Republic	Czech Union of Surveyors and Cartographers				
	Czech Association of Certified Property				
	Appraisers				
Denmark	Den danske Landinspektørforening				
Denmark Egypt	Den danske Landinspektørforening Egyptian Committee of Surveying and Mapping				

Estonia	Association of Estonian Surveyors				
Fiji	Fiji Institute of Surveyors				
Finland	The Finnish Association of Surveyors				
	Maanmittausalan ammattikorkeakoulu- ja				
	opistoteknisten Liitto MAKLI ry				
France	Ordre des Géomètres-Experts				
	Association Française de Topographie				
Georgia	Society of Professionals of Land Information				
	Technologies				
Germany	DVW – Deutscher Verein für Vermessungs-				
	wesen – Gesellschaft für Geodäsie,				
	Geoinformation und Landmanagement				
Ghana	Ghana Institution of Surveyors				
Greece	Technical Chamber of Greece				
	Hellenic Association of Rural and Surveying				
	Engineers				
Hong Kong SAR, China	The Hong Kong Institute of Surveyors				
Cnina	The Hong Kong Institution of Engineering				
	Surveyors				
Hungary	Magyar Földméresi, Térképészeti és				
	Távérzkelési Társaság				
Indonesia	Ikatan Surveyor Indonesia				
Iran, Islamic Republic	Iranian Society of Surveyors				
Ireland	The Society of Chartered Surveyors				
	The Irish Institution of Surveyors				
Israel	Association of Licensed Surveyors in Israel				
Italy	Consiglio Nazionale Geometri e Geometri Laureati				
 Jamaica	The Land Surveyors Association of Jamaica				
Japan	Japan Federation of Surveyors				
Kenya	Institution of Surveyors of Kenya				
Korea, Republic of	Korea Confederation of Surveyors				
Kosovo	Kosova Surveyors Association				
Latvia	•				
Lebanon	Latvian Associations of Surveyors				
Lithuania	Ordre des Géomètres-Topographes du Liban				
Liuiuania	Lithuanian Association of Surveyors				
	Lithuanian Association of Property Valuers				
Luxembourg	Ordre Luxembourg des Géomètres				
Malaysia	Association of Authorised Land Surveyors Malaysia				

FIG Members (December 2008)

^{*)} Membership to be decided by the General Assembly in May 2009.

Malta	Malta Institution of Surveyors				
Mexico	Colegio de Ingenieros Topógrafos A.C.				
Mongolia	Mongolian Association of Geodesy and				
	Cartography				
Morocco	Ordre National des Ingénieurs Géometres-				
	Topographes				
Netherlands	Geo-informatie Nederland				
New Zealand	New Zealand Institute of Surveyors				
Niger *)	Association des Géomètres Experts du Niger				
Nigeria	Nigerian Institution of Surveyors				
	The Nigerian Institute of Quantity Surveyors				
Norway	Norges Jordskiftekandidatforening (NJKF),				
	faglig gruppe af Tekna and GeoForum				
Palestinian Authority	Licensed Surveyors Association in Palestine				
Papua New Guinea	Association of Surveyors of Papua New				
	Guinea				
Philippines	Geodetic Engineers of the Philippines, Inc.				
Poland	Stowarzyszenie Geodetow Polskich				
Portugal	Ordem dos Engenheiros, Colégio de				
Duanta Dias 1104	Engenharia Geografica				
Puerto Rico, USA	Colegio de Ingenieros y Agrimensores de				
Romania	Puerto Rico Union of Romanian Geodesy				
Romania	Romanian Association of Private Surveyors				
Russia	Federal Service of Geodesy and Cartography				
Russia	of Russian Federation				
Serbia	Union of Surveying Engineers of Serbia				
Slovak Republic	Slovak Union of Surveyors and				
Siovak Nepublic	Cartographers				
	Chamber of Surveyors and Cartographers				
Slovenia	Association of Surveyors of Slovenia				
South Africa	South African Council for Professional and				
	Technical Surveyors				
Spain	Colegio Oficial de Ingenieros Técnicos en				
•	Topografía				
Sri Lanka	Surveyors' Institute of Sri Lanka				
Sweden	Association for Chartered Surveying, Prop-				
	erty Evaluation and Transactions – ASPECT				
Switzerland	geosuisse – Swiss society of geomatics and				
	land management				
Syria	Order of Syrian Engineers and Architects				
Tanzania	Institution of Surveyors of Tanzania				
Trinidad and Tobago	Institute of Surveyors of Trinidad and Tobago				
Tunisia	Association Nationale des Ingenieurs				
Tourism	Géomètres-Experts Tunisiens				
Turkey Ukraine	Chamber of Surveying Engineers of Turkey				
ukraine	Ukrainian Society of Geodesy and				
United Kingdom	Cartography The Royal Institution of Chartered Surveyors				
Ollitea Killgaolii	RICS				
	Institution of Civil Engineering Surveyors				
Uruguay	Asociacion de Agrimensores del Uruguay				
U.S.A.	American Congress on Surveying and				
	Mapping				
	The Appraisal Institute				
Vietnam	Association of Geodesy, Cartography and				
	Remote Sensing				
Zimbabwe	Survey Institute of Zimbabwe				
	<u> </u>				

Affiliate Members

Australia and New Zealand	ANZLIC – the Spatial Information Council					
Belgium	General Administration of the Patrimonial Documentation, Federal Public Service Finance					
Brunei Darussalam	Survey Department, Ministry of Development					
Cambodia	Ministry of Land Management, Urban Planning and Construction					
Chile	Servicio Hidrográfico y Oceanográfico de la Armada de Chile					
Colombia	Instituto Geográfico Agustin Codazzi					
Denmark	National Survey and Cadastre Denmark					
Finland	National Land Survey of Finland					
Hungary	Institute of Geodesy, Cartography and Remote Sensing (FÖMI)					
Iceland	The Land Registry of Iceland					
Republic of Iraq	General Directorate for Surveying, Ministry of Water Resources					
Jordan	Department of Lands & Survey, Ministry of Finance					
Lao PDR	National Geographic Department					
Macedonia (FYROM)	State Authority for Geodetic Works					
Mexico	National Institute of Statistics, Geography and Informatics (INEGI)					
Mongolia	Administration of Land Affairs, Geodesy & Cartography					
Namibia	Office of the Surveyor General, Ministry of Lands, Resettlement and Rehabilitation					
Nepal	Survey Department, Government of Nepal					
Netherlands	Cadastre, Land Registry and Mapping Agency					
Norway	Statens kartverk, Norwegian Mapping and Cadastre Authority					
Romania	National Agency for Cadastre and Land Administration					
Russian Federation	Siberian State Academy of Geodesy					
Rwanda	Ministry of Lands, Resettlement and Environment					
Saudi Arabia, Kingdom of	Ministry of Municipal and Rural Affairs					
Sweden	Lantmäteriet					
Tajikistan	Agency for Land Management, Geodesy and Cartography under the Government of Tajikistan					
United Arab Emirates	Surveying Department, Dubai					
USA	United States Department of Commerce, National Oceanic and Atmospheric Administration NOAA					

Academic Members

Australia	The University of Melbourne, Department of Geomatics
	RMIT University, Department of Geospatial Science
	University of New South Wales, School of Surveying
	and Spatial Information Systems
	University of Southern Queensland, Department of
	Surveying and Land Information
	University of Technology Sydney, School of
	Construction Property & Project Management
Austria	University of Agricultural Sciences Vienna, Institute of Surveying, Remote Sensing and Land Information
Bahrain	Arabian Gulf University, College of Graduate Studies
Belgium	ECAM – Haute Ecole Leonard de Vinci, Déparement
	Construction
	University of Applied Sciences Kaho Sint-Lieven,
	Department of Engineering in Construction and Land
	Surveying
Datawana	University of Liege, Unit of Geomatics
Botswana	University of Botswana, Department of Civil Engineering
Brazil	Universidade do Vale do Rio dos Sinos – UNISINOS,
	Centro de Ciências Exatas e Tecnológicas
Canada	University of Calgary, Department of Geomatics
	Engineering
	Université Laval, Department of Geomatics Sciences
	University of New Brunswick, Department of Geodesy and Geomatics Engineering
Chile	Universidad de Concepción, Unidad Académica Los Angeles, Departamento Geomensura
China,	School of Public Administration, Renmin University of
People's	China, Department of Land & Real Estate Manage-
Republic	ment
Colombia	Universidad Distrital Francisco José de Caldas, Facultad de Ingeniería
	Universidad Distrital Francisco José de Caldas, Facultad del Medio Ambiente y Recursos Naturales
Croatia	University of Zagreb, Faculty of Geodesy
Denmark	Aalborg University, Department of Development and Planning
Egypt	National Water Resource Center, Survey Research
	Institute
	National Research Institute of Astronomy & Geophysics
Ethiopia	Institute of Land Administration, Bahir Dar University
Finland	Helsinki University of Technology, Department of Surveying
	Espoo-Vantaa Institute of Technology (EVITech), Land Surveying
France	Ecole Supérieure des Géomètres et Topographes
	(ESGT)
Germany	Anhalt University of Applied Sciences, Faculty of Surveying Engineering
	Technische Universität München

Germany	Technische Universität Berlin, Geodäsie und				
(cont.)	Geoinformationstechnik				
	University of Applied Sciences Oldenburg/				
	Ostfriesland/Wilhemshaven, Department of Surveying Engineering				
Ghana	University of Mines and Technology, Department of				
dilalia	Geodetic Engineering				
Greece	National Technical University of Athens, School of				
	Rural and Surveying Engineering				
	Technological Educational Institute of Athens, Depart-				
	ment of Topography				
Guatemala	Universidad de San Carlos de Guatemala, Faculty of				
	Agronomy, Postgraduate Studies				
Hong Kong	The Hong Kong Polytechnic University, Department of				
SAR, China	Land Surveying & Geo-Informatics				
Hungary	The University of West Hungary, College of Surveying and Land Management				
Ireland	Dublin Institute of Technology, Department of Geomat-				
irciana	ics				
Israel	Technion – Israel Institute of Technology				
Jamaica	University of Technology Jamaica, Division of				
	Surveying and Geographic Information Sciences				
Kenya	University of Nairobi, Department of Surveying				
Latvia	Riga Technical University, Department of Geomatics				
Lithuania	Vilnius Gediminas Technical University				
	Lithuanian University of Agriculture, Water and Land				
	Management Faculty				
Malaysia	Universiti Teknologi Malaysia, Department of				
	Geomatics Engineering				
Mexico	Universidad Autónoma de Nuevo León				
Nepal	Land Management Training Centre, Ministry of Land				
Ni sale sul sus dis	Reform and Management				
Netherlands	ITC International Institute for Geo-Information Science and Earth Observation				
New Zealand	University of Otago, Department of Surveying				
Nigeria Nigeria	University of Lagos, Department of Surveying and				
Migeria	Geoinformatics				
	Nnandi Azikiwe University, Faculty of Environmental				
	Sciences				
Norway	Agricultural University of Norway, Department of Land				
	Use and Landscape Planning				
	Norwegian University of Life Sciences, Department of				
	Mathematical Sciences and Technology				
Oceania	University of the South Pacific, Land Management &				
Palestinian	Development Department Palestine Polytechnic University				
Authority	Falestine Polytechnic University				
Poland	Agricultural University of Cracow, Faculty of				
	Environmental Engineering & Land Surveying				
Puerto Rico,	University of Puerto Rico, Civil Engineering Department				
USA	Polytechnic University of Puerto Rico, Department of				
	Land Surveying and Mapping				

Romania	"Dunarea de Jos" University Galati, Cadastre,				
	Environment Management and Protection Department				
	-1				
	"1 Decembrie 1918" University of Alba Iulia, Department of Topography and Cadastre				
Russian	Moscow State University of Geodesy and				
Federation	Cartography, Economic and Land Manage-				
	ment				
	State University of Land Use Planning				
Serbia	University of Novi Sad, Faculty of Technical Sciences				
Singapore	National University of Singapore, School of Design and Environment				
Slovenia	University of Ljubljana, Faculty of Civil and				
Caralla Africa	Geodetic Engineering				
South Africa	University of Cape Town, Department of Geomatics				
Spain	Universidad Politécnica de Madrid, Escuela				
	Universitaria de Ingeniería Técnica Topográ- fica				
	Universidade de Santiago de Compostela,				
	Department of Agricultural and Forestry				
	Engineering				
	Institut de Geomàtica, Integrated Geodesy				
	and Navigation				
Sweden	Royal Institute of Technology, Real Estate Planning and Land Law				
	Department of Real Estate Science at Lund				
	University				
Switzerland	University of Applied Sciences Northwestern Switzerland				
Tanzania	Ardhi University				
Turkey	Istanbul Technical University, Department of				
	Geodesy and Photogrammetry				
United King-	Kingston University, School of Surveying				
dom	Newcastle University				
	Oxford Brookes University, School of Built Environment				
	Sheffield Hallam University, School of Environment and Development				
	University College London, Department of Geomatic Engineering				
	The University of Nottingham, Institute of				
	Engineering Surveying and Space Geodesy				
	University of the West of England, Faculty of the Built Environment				
USA	Ferris State University, Surveying Engineering				
	New Mexico State University, Surveying				
	Engineering				
	The Pennsylvania State University, Surveying Program				
	Texas A&M University – Corpus Christi,				
	Conrad Blucher Institute for Surveying and				
W4! "	Science				
West Indies	University of the West Indies, Department of Surveying and				
	Land Information				

Correspondents

Bahrain, Benin, Bhutan, Gabon, Guyana, India, Lesotho, Madagascar, Saint Lucia (WI), Senegal, Zanzíbar (Tanzania), Thailand, Tonga, Tunisia and Tuvalu.

Corporate Members

Integraph Mapping and Geospatial Solutions, www.integraph.com Integraph Mapping and Geospatial Solutions, www.integraph.com Leica Geosystems AG, www.leica.com Topcon Corporation, www.topcon.co.jp/eng/ Trimble Trimble Navigation Ltd, www.trimble.com Sokkin Sokkin Topcon Co., LTD., www.sokkia.co.jp SILVER LEVEL SOKKIN SOKKIN SOKKIN TOPCON CO., LTD., www.sokkia.co.jp SILVER LEVEL	Corporate I	viembers
Environmental Systems Research Institute, Inc. (ESRI), www.esri.com Intergraph Mapping and Geospatial Solutions, www.intergraph.com Leica Geosystems AG, www.leica.com Topcon Topcon Topcon Corporation, www.topcon.co.jp/eng/ Trimble GOLD LEVEL SOKKIA SOKKIA TOPCON CO., LTD., www.sokkia.co.jp SILVER LEVEL SOKKIA SOKKIA TOPCON CO., LTD., www.sokkia.co.jp Magellan Navigation Inttry/pro.magellangps.com AGD-SICAD Aktiengesellschaft, www.aed-sicad.com GIM International - Reed Business Information Geo, www.gim-international.com GIM France International, www.ignfi.fr Mason Land Surveys Limited, www.emararabia.com SCHONSTEDT	PLATINUM LEVEL	
Integraph Mapping and Geospatial Solutions, www.integraph.com Integraph Mapping and Geospatial Solutions, www.integraph.com Leica Geosystems AG, www.leica.com Topcon Corporation, www.topcon.co.jp/eng/ Trimble Sokkin Sokkin Sokkin Sokkin Topcon Co., LTD., www.sokkia.co.jp SILVER LEVEL SOKKIN TOPCON CO., LTD., www.sokkia.co.jp SILVER LEVEL SOKKIN SOKKIN SOKKIN SOKKIN SOKKIN SOKKIN SOKKIN TOPCON CO., LTD., www.sokkia.co.jp SILVER LEVEL SOKKIN SOKKIN SOKKIN TOPCON CO., LTD., www.sokkia.co.jp SILVER LEVEL SOKKIN SOKKIN TOPCON CO., LTD., www.sokkia.co.jp SILVER LEVEL SOKKIN TOPCON CO., LTD., www.sokkia.co.jp SILVER LEVEL AED SICAD Aktiengesellschaft, www.aed-sicad.com Eimar Arabia Real Estate Development Co. Ltd www.eimararabia.com GiM International - Reed Business Information Geo, www.gim-international.com GiM International - Reed Business Information Geo, www.gim-international.com SCHONSTEDT SEDIC Sudan Engineering and Digital Information Center SEDIC - Sudan Engineering and Digital Information Center SEDIC - Sudan Engineering & Consulting, www.derinsu.com GEOEXPERT, www.geoexpert.asso.fr GEOEXPERT, www.geoexpert.asso.fr GEOEXPERT, www.geoexpert.asso.fr GEOEXPERT, www.geoexpert.asso.fr GEOEXPERT, www.geoinformatics.com GIS Development Pvt. Ltd., www.gisdevelopment.net Hansa Luftbild Sensorik und Photogrammetrie GmbH, www.landsystems (ILS), inc., www.landsystems.com LKN Earth Research & Consulting, www.landsystems.com LKN Earth Research & Consulting, www.landsystems.com LKN Earth Research & Consulting, www.landsystems.com Consulting, www.lenconsultants.com Galileo Instruments, Inc., www.earthsurface.com GIS Galileo	Bentley	Bentley Systems, www.bentley.com
Www.intergraph.com	ESRI	Environmental Systems Research Institute, Inc. (ESRI), www.esri.com
Topcon Topcon Corporation, www.topcon.co.jp/eng/ Trimble SOKKIA SOKKIA SOKKIA TOPCON CO., LTD., www.sokkia.co.jp SILVER LEVEL BLOM ASA, www.blomasa.com COWI COWI A/S, www.cowi.dk Grontmij rv, www.grontmij.com MAGELLAN Magellan Navigation http://pro.magellangps.com BRONZE LEVEL AED BICAD AED SICAD Aktiengesellschaft, www.aedsicad.com GIM International – Reed Business Information Geo, www.gim-international.com GIN France International, www.ignfi.fr Mason Land Surveys Limited, www.mason.co.uk MENSI S. A., www.mensi.com Schonstedt instrument Company, www.schonstedt.com SEDIC – Sudan Engineering and Digital Information Center BASIC LEVEL Derinsu Underwater Engineering & Consulting, www.derinsu.com GEO:connexion GEO:connexion GEO:connexion Ltd., www.geoconnexion.com GEO:connexion Ltd., www.geoconnexion.com GEOEXPERT, www.geoexpert.asso.fr GEOInformatics GIS Development Pvt. Ltd., www.gisdevelopment.net Hansa Luftbild Sensorik und Photogrammetrie GmbH, www.hansaluftbild.de Institut Cartogràfic de Catalunya, www.icc.es ILS International Land Systems (ILS), inc., www.landsystems.com GIS Development Ltd., www.pypubs.com REGIONAL LEVEL Associated Surveyors (Pvt.) Ltd Cameroon Engineering S.A. Galileo Instruments, inc., www.earthsurface.com GITZ (German Agency for Technical Cooperation www.grz.de Orbits Engineering Firm www.orbitseng.com/ Reidin.com, www.reidin.com SEPRET (Société des Etudes de Projets et Réas ation des Travaux, S.A.R.L.), www.sepert.com OTHER SPONSORSHIP: Den danske Land- OTHER SPONSORSHIP: Den danske Land-	INTERGRAPH	Intergraph Mapping and Geospatial Solutions, www.intergraph.com
Trimble GOLD LEVEL SOKKIA SOKKIA TOPCON CO., LTD., www.sokkia.co.jp BLOM ASA, www.blomasa.com COWI COWI A/S, www.cowi.dk Grontmij MAGELLAN Magellan Navigation http://pro.magellangps.com BRONZE LEVEL AED SICAD AED		Leica Geosystems AG, www.leica.com
SOLKIA SOKKIA SOLVEL BLOM SELVEL Grontmij MAGELLAN Magellan Navigation http://pro.magellangps.com BRONZE LEVEL AED-SICAD Aktiengesellschaft, www.ed-sicad.com Eimar Arabia Real Estate Development Co. Ltd www.eimararabia.com Glim International – Reed Business Information Geo, www.gim-international.com IGN France International, www.ignfi.fr Mason Land Surveys Limited, www.mason.co.uk MENSI S. A., www.mensi.com Schonstedt Instrument Company, www.schonstedt.com SEDIC – Sudan Engineering and Digital Information Center BASIC LEVEL Derinsu Underwater Engineering & Consulting, www.derinsu.com GEO:connexion GEO:connexion Ltd, www.geoconnexion.com GEO:connexion Ltd, www.geoconnexion.com GEO:connexion Ltd, www.geoexpert.asso.fr GEO:mformatics GEO:connexion Ltd, www.geoexpert.asso.fr GEO:connexion Ltd, www.geoexpert.asso.fr GEO:connexion Ltd, www.geoexpert.asso.fr GEO:connexion Ltd, www.geoinformatics.com GIS Development.net Hansa Luftbild Sensorik und Photogrammetrie GmbH, www.hansaluftbild.de Institut Cartogràfic de Catalunya, www.icc.es International Land Systems (ILS), Inc., www.landsystems.com LKN Earth Research & Consulting, www.landsystems.com LKN Earth Research & Consulting, www.lknconsultants.com P.V. Publications Ltd., www.pvpubs.com REGIONAL LEVEL Associated Surveyors (Pvt.) Ltd Cameroon Engineering S.A. Galileo Instruments, Inc., www.earthsurdace.com GTZ (German Agency for Technical Cooperation www.earthsurdace.com/ Redin.com, Redin.com	# TOPCON	Topcon Corporation, www.topcon.co.jp/eng/
SOKKIA SOKKIA TOPCON CO., LTD., www.sokkia.co.jp BLOM ASA, www.blomasa.com COWI Grontmij mv, www.grontmij.com Magellan Navigation http://pro.magellangps.com BRONZE LEVEL AED SICAD AED.SICAD Aktiengesellschaft, www.aed-sicad.com GIM International – Reed Business Information Geo, www.gim-international.com IGN France International, www.ignfi.fr Mason Land Surveys Limited, www.mason.co.uk MENSI S. A., www.mensi.com Schonstedt.com Schonstedt.com SEDIC – Sudan Engineering and Digital Information Center BASIC LEVEL Jerinsu Underwater Engineering & Consulting, www.derinsu.com GEO:connexion GEO:connexion Ltd, www.geoconnexion.com GEOEXPERT, www.geoexpert.asso.fr GEOEXPERT, www.geoexpert.asso.fr GEOInformatics GIS Development Pvt. Ltd., www.gisdevelopment.net Hansa Luftbild Sensorik und Photogrammetrie GmbH, www.hansaluftbild.de International Land Systems (ILS), Inc., www.landsystems.com LKN Earth Research & Consulting, www.lknconsultants.com P.V. Publications Ltd., www.pvpubs.com REGIONAL LEVEL ASsociated Surveyors (Pvt.) Ltd Cameroon Engineering S.A. Galileo Instruments, Inc., www.earthsurface.com GTZ (German Agency for Technical Cooperation www.gtz.de Orbits Engineering Firm www.orbitseng.com/ Reidin.com, Reidin.com, Reidin.com, Reidin.com, Reidin.com, Reidin.com, Reidin.com, Reidin.com REPRET (Société des Etudes de Projets et Réa sation des Travaux, S.A.R.L.), www.sepret.com OTHER SPONSORSHIP: Den danske Land-	Trimble:	Trimble Navigation Ltd, www.trimble.com
BLOM ASA, www.blomasa.com COWI COWI A/S, www.cowi.dk Grontmij nv, www.grontmij.com Magellan Navigation http://pro.magellangps.com BRONZE LEVEL AED-SICAD Aktiengesellschaft, www.aed-sicad.com Eimar Arabia Real Estate Development Co. Ltd www.eimararabia.com GIM International – Reed Business Information Geo, www.gim-international.com IGN France International, www.ignfi.fr Mason Land Surveys Limited, www.mason.co.uk MENSI S. A., www.mensi.com SCHONSTEDT SCHONSTEDT SCHONSTEDT SCHONSTEDT GEDIC BASIC LEVEL Derinsu Underwater Engineering and Digital Information Center BASIC LEVEL Derinsu Underwater Engineering & Consulting, www.derinsu.com GEO:connexion Ltd, www.geoconnexion.com GEO:connexion Ltd, www.geoconnexion.com GEO:connexion Ltd, www.geoinformatics.com GIS Development Pvt. Ltd., www.gisdevelopment.net Hansa Luftbild Sensorik und Photogrammetrie GIS Development Pvt. Ltd., www.gisdevelopment.net Hansa Luftbild Sensorik und Photogrammetrie GISH, www.hansaluftbild.de Institut Cartogràfic de Catalunya, www.icc.es International Land Systems (ILS), Inc., www.lknconsultants.com P.V. Publications Ltd., www.pvpubs.com REGIONAL LEVEL Cameroon Engineering S.A. Galileo Instruments, Inc., www.eridin.com GTZ (German Agency for Technical Cooperation www.gtz.de Orbits Engineering Firm www.orbitseng.com/ Reidin.com, www.reidin.com/ SEPRET (Société des Etudes de Projets et Réa sation des Travaux, S.A.R.L.), www.sepret.com OTHER SPONSORSHIP: Den danske Land-	SOKKIA	SOKKIA TOPCON CO., LTD., www.sokkia.co.jp
COWI A/S, www.cowi.dk Grontmij Grontmij nv, www.grontmij.com Magellan Navigation http://pro.magellangps.com BRONZE LEVEL AED-SICAD Aktiengesellschaft, www.aed-sicad.com Eimar Arabia Real Estate Development Co. Ltd www.eimararabia.com Geo, www.giminternational.com IGN France International, www.ignfi.fr Mason Land Surveys Limited, www.mason.co.uk MENSI S. A., www.mensi.com Schonstedt Instrument Company, www.schonstedt.com SEDIC Sudan Engineering and Digital Information Center BASIC LEVEL Derinsu Underwater Engineering & Consulting, www.derinsu.com GEO:connexion Ltd, www.geoconnexion.com GEO:connexion Ltd, www.geoconnexion.com GEOEXPERT, www.geoexpert.asso.fr GEOEXPERT, www.geoexpert.asso.fr GEOEVPOINTENTIES GEOENFORMETIES GEOENFORMETIES International Land Systems (ILS), Inc., www.landsystems.com LKN Earth Research & Consulting, www.lknconsultants.com P.V. Publications Ltd., www.pvpubs.com REGIONAL LEVEL ASSociated Surveyors (Pvt.) Ltd Cameroon Engineering S.A. Galileo Instruments, Inc., www.earthsurface.com GTZ (German Agency for Technical Cooperation www.gtz.de Orbits Engineering Firm www.orbitseng.com/ Reidin.com, www.reidin.com SEPRET (Société des Etudes de Projets et Réa safton des Travaux, S.A.R.L.), www.sepret.com OTHER SPONSORSHIP: Den danske Land-		BLOM ASA, www.blomasa.com
Grontmij N., www.grontmij.com Magellan Navigation http://pro.magellangps.com BRONZE LEVEL AED SICAD AED S		
Magellan Navigation http://pro.magellangps.com BRONZE LEVEL AED SICAD AED SICAD Aktiengesellschaft, www.aed-sicad.com Eimar Arabia Real Estate Development Co. Ltd www.eimararabia.com GlM International – Reed Business Information Geo, www.gim-international.com IGN France International, www.ignfi.fr Mason Land Surveys Limited, www.mason.co.uk MENSI S. A., www.mensi.com Schonstedt Instrument Company, www.schonstedt.com Schorstedt Information Center Derinsu Underwater Engineering and Digital Information Center Derinsu Underwater Engineering & Consulting, www.derinsu.com GEO:connexion Ltd, www.geoconnexion.com GEO:connexion Ltd, www.geoconnexion.com GEO:connexion Ltd, www.geoconnexion.com GEO:connexion Ltd, www.geoinformatics.com GEOEXPERT, www.geoinformatics.com Gils Development Pvt. Ltd., www.gisdevelopment.net Hansa Luftbild Sensorik und Photogrammetrie GmbH, www.hansaluftbild.de Institut Cartogràfic de Catalunya, www.icc.es International Land Systems (ILS), Inc., www.landsystems.com P.V. Publications Ltd., www.pvpubs.com P.V. Publications Ltd., www.pvpubs.com P.V. Publications Ltd., www.pvpubs.com P.V. Publications Ltd., www.pvpubs.com GTZ (German Agency for Technical Cooperation GTZ (German Agency for Technical Cooperati		
AED-SICAD Aktiengesellschaft, www.aed-sicad.com Eimar Arabia Real Estate Development Co. Ltd www.eimararabia.com GIM International – Reed Business Information-Geo, www.gim-international.com IGN France International, www.ignfi.fr Mason Land Surveys Limited, www.mason.co.uk MENSI S. A., www.mensi.com Schonstedt Instrument Company, www.schonstedt.com SEDIC – Sudan Engineering and Digital Information Center BASIC LEVEL Derinsu Underwater Engineering & Consulting, www.derinsu.com GEO:connexion Ltd, www.geoconnexion.com GEOEXPERT, www.geoexpert.asso.fr GEOEXPERT, www.geoexpert.asso.fr GEOINformatics, www.geoinformatics.com GIS Development Pvt. Ltd., www.gisdevelopment.net Hansa Luttbad Institut Cartogràfic de Catalunya, www.icc.es International Land Systems (ILS), Inc., www.landsystems.com LKN Earth Research & Consulting, www.landsystems.com LKN Earth Research & Consulting, www.lknconsultants.com P.V. Publications Ltd., www.pvpubs.com REGIONAL LEVEL Associated Surveyors (Pvt.) Ltd Cameroon Engineering S.A. Galileo Instruments, Inc., www.earthsurface.com GTZ (German Agency for Technical Cooperation www.gtz.de Orbits Engineering Firm www.orbitseng.com/ Reidin.com, www.reidin.com SEPRET (Société des Etudes de Projets et Réa sation des Travaux, S.A.R.L.), www.sepret.com OTHER SPONSORSHIP: Den danske Land-		Magellan Navigation
Www.aed-sicad.com Eimar Arabia Real Estate Development Co. Ltd www.eimararabia.com GiM International – Reed Business Information Geo, www.gim-international.com IGN France International, www.ignfi.fr Mason Land Surveys Limited, www.mason.co.uk MENSI S. A., www.mensi.com Schonstedt Instrument Company, www.schonstedt.com SEDIC – Sudan Engineering and Digital Information Center Derinsu Underwater Engineering & Consulting, www.derinsu.com GEO:connexion	BRONZE LEVEL	
GIM International – Reed Business Information Geo, www.gim-international.com IGN France International, www.ignfi.fr Mason Land Surveys Limited, www.mason.co.uk MENSI S. A., www.mensi.com Schonstedt Instrument Company, www.schonstedt.com Schonstedt Instrument Company, www.schonstedt.com Schonstedt Instrument Company, www.schonstedt.com Schonstedt Instrument Company, www.schonstedt.com GEO: Sudan Engineering and Digital Information Center BASIC LEVEL Derinsu Underwater Engineering & Consulting, www.derinsu.com GEO:connexion Ltd, www.geoconnexion.com GEOEXPERT, www.geoexpert.asso.fr GEOInformatics Geolnformatics, www.geoinformatics.com GIS Development Pvt. Ltd., www.gisdevelopment.net Hansa Luftbild Sensorik und Photogrammetrie GmbH, www.hansaluftbild.de Institut Cartogràfic de Catalunya, www.icc.es International Land Systems (ILS), Inc., www.landsystems.com LKN Earth Research & Consulting, www.landsystems.com P.V. Publications Ltd., www.pvpubs.com REGIONAL LEVEL Associated Surveyors (Pvt.) Ltd Cameroon Engineering S.A. Galileo Instruments, Inc., www.earthsurface.com GTZ (German Agency for Technical Cooperation www.gtz.de Orbits Engineering Firm www.orbitseng.com/ Reidin.com, www.reidin.com SEPRET (Société des Etudes de Projets et Réa sation des Travaux, S.A.R.L.), www.sepret.com OTHER SPONSORSHIP: Den danske Land-	AED SICAD	www.aed-sicad.com
Geo, www.gim-international.com IGN France International, www.ignfi.fr Mason Land Surveys Limited, www.mason.co.uk MENSI S. A., www.mensi.com Schonstedt Instrument Company, www.schonstedt.com SEDIC - Sudan Engineering and Digital Information Center BASIC LEVEL Derinsu Underwater Engineering & Consulting, www.derinsu.com GEO:connexion GEO:connexion Ltd, www.geoconnexion.com GEOEXPERT, www.geoexpert.asso.fr GEOInformatics GIS Development Pvt. Ltd., www.gisdevelopment.net Hansa Luftbild Sensorik und Photogrammetrie GmbH, www.hansaluftbild.de Institut Cartogràfic de Catalunya, www.icc.es International Land Systems (ILS), Inc., www.landsystems.com LKN Earth Research & Consulting, www.lknconsultants.com Geomatics Voyalian Struments (ILS), www.pypubs.com REGIONAL LEVEL SECONOL LEVEL GEONAL LEVEL GEONAL LEVEL GEORGIA Associated Surveyors (Pvt.) Ltd Cameroon Engineering S.A. Galileo Instruments, Inc., www.earthsurface.com GTZ (German Agency for Technical Cooperation www.gtz.de Orbits Engineering Firm www.orbitseng.com/ Reidin.com, www.reidin.com SEPRET (Société des Etudes de Projets et Réa sation des Travaux, S.A.R.L.), www.sepret.com OTHER SPONSORSHIP: Den danske Land-	EIMAR	
Mason Land Surveys Limited, www.mason.co.uk MENSI S. A., www.mensi.com Schonstedt Instrument Company, www.schonstedt.com SEDIC — Sudan Engineering and Digital Information Center BASIC LEVEL Derinsu Underwater Engineering & Consulting, www.derinsu.com GEO:connexion GEO:connexion Ltd, www.geoconnexion.com GEOEXPERT, www.geoexpert.asso.fr GEOInformatics GeoInformatics, www.geoinformatics.com GIS Development Pvt. Ltd., www.gisdevelopment.net Hansa Luftbild Sensorik und Photogrammetrie GmbH, www.hansaluftbild.de Institut Cartogràfic de Catalunya, www.icc.es International Land Systems (ILS), Inc., www.landsystems.com LKN Earth Research & Consulting, www.lknconsultants.com P.V. Publications Ltd., www.pvpubs.com REGIONAL LEVEL Cameroon Engineering S.A. Galileo Instruments, Inc., www.earthsurface.com GTZ (German Agency for Technical Cooperation www.gtz.de Orbits Engineering Firm www.orbitseng.com/ Reidin.com, www.reidin.com SEPRET (Société des Etudes de Projets et Réa sation des Travaux, S.A.R.L.), www.sepret.com OTHER SPONSORSHIP: Den danske Land-	Company to the company of the compan	
Www.mason.co.uk MENSI S. A., www.mensi.com Schonstedt Instrument Company, www.schonstedt.com SEDIC – Sudan Engineering and Digital Information Center BASIC LEVEL Derinsu Underwater Engineering & Consulting, www.derinsu.com GEO:connexion GEO:connexion Ltd, www.geoconnexion.com GEOEXPERT, www.geoexpert.asso.fr GEOInformatics GIS Development Pvt. Ltd., www.gisdevelopment.net Hansa Luftbild Sensorik und Photogrammetrie GmbH, www.hansaluftbild.de Institut Cartogràfic de Catalunya, www.icc.es International Land Systems (ILS), Inc., www.landsystems.com LKN Earth Research & Consulting, www.lknconsultants.com Geomatics Work Price Company Www.lknconsultants.com P.V. Publications Ltd., www.pvpubs.com REGIONAL LEVEL SCHOOL Cameroon Engineering S.A. Galileo Instruments, Inc., www.earthsurface.com GTZ (German Agency for Technical Cooperation www.gtz.de Orbits Engineering Firm www.orbitseng.com/ Reidin.com, www.eridin.com SEPRET (Société des Etudes de Projets et Réa sation des Travaux, S.A.R.L.), www.sepret.com OTHER SPONSORSHIP: Den danske Land-	(GN)	· •
Schonstedt Instrument Company, www.schonstedt.com SEDIC — Sudan Engineering and Digital Information Center BASIC LEVEL Derinsu Underwater Engineering & Consulting, www.derinsu.com GEO:connexion GEO:connexion Ltd, www.geoconnexion.com GEOEXPERT, www.geoexpert.asso.fr GeoInformatics GeoInformatics, www.geoinformatics.com GIS Development Pvt. Ltd., www.gisdevelopment.net Hansa Luftbild Sensorik und Photogrammetrie GmbH, www.hansaluftbild.de Institut Cartogràfic de Catalunya, www.icc.es International Land Systems (ILS), Inc., www.landsystems.com LKN Earth Research & Consulting, www.lknconsultants.com P.V. Publications Ltd., www.pvpubs.com REGIONAL LEVEL SENERO SECUTION Associated Surveyors (Pvt.) Ltd Cameroon Engineering S.A. Galileo Instruments, Inc., www.earthsurface.com GTZ (German Agency for Technical Cooperation www.gtz.de Orbits Engineering Firm www.orbitseng.com/ Reidin.com SEPRET (Société des Etudes de Projets et Réastion des Travaux, S.A.R.L.), www.sepret.com OTHER SPONSORSHIP: Den danske Land-	Maren	
www.schonstedt.com SEDIC — Sudan Engineering and Digital Information Center BASIC LEVEL Derinsu Underwater Engineering & Consulting, www.derinsu.com GEO:connexion GEO:connexion Ltd, www.geoconnexion.com GEOEXPERT, www.geoexpert.asso.fr Geolnformatics, www.geoinformatics.com GIS Development Pvt. Ltd., www.gisdevelopment.net Hansa Luftbild Sensorik und Photogrammetrie GmbH, www.hansaluftbild.de Institut Cartogràfic de Catalunya, www.icc.es International Land Systems (ILS), Inc., www.landsystems.com LKN Earth Research & Consulting, www.lknconsultants.com P.V. Publications Ltd., www.pvpubs.com REGIONAL LEVEL SINCE OF SECURITY SECURI	(en si	
Information Center	SCHONSTEDT NINSTRUMENT COMPANY	www.schonstedt.com
Derinsu Underwater Engineering & Consulting, www.derinsu.com GEO:connexion GEO:connexion GEO:connexion Ltd, www.geoconnexion.com Indicate Ltd, www.geoconnexion.com Indicate Ltd, www.geoconnexion.com GEO:connexion Ltd, www.geoconnexion.com Indicate Ltd, www.gisdevelopment Pvt. Ltd, www.pvpubs.com International Land Systems (ILS), Inc., www.landsystems.com LKN Earth Research & Consulting, www.lknconsultants.com F.V. Publications Ltd., www.pvpubs.com REGIONAL LEVEL SUPPLIED A Sasociated Surveyors (Pvt.) Ltd Cameroon Engineering S.A. Galileo Instruments, Inc., www.earthsurface.com GTZ (German Agency for Technical Cooperation www.gtz.de Orbits Engineering Firm www.orbitseng.com/ Reidin.com, www.reidin.com SEPRET (Société des Etudes de Projets et Réa sation des Travaux, S.A.R.L.), www.sepret.com OTHER SPONSORSHIP: Den danske Land-	∮ SEDIC	
www.derinsu.com GEO:connexion Ltd, www.geoconnexion.com GEOEXPERT, www.geoexpert.asso.fr GEOInformatics GeoInformatics, www.geoinformatics.com GIS Development Pvt. Ltd., www.gisdevelopment.net Hansa Luftbild Sensorik und Photogrammetrie GmbH, www.hansaluftbild.de Institut Cartogràfic de Catalunya, www.icc.es International Land Systems (ILS), Inc., www.landsystems.com LKN Earth Research & Consulting, www.lknconsultants.com P.V. Publications Ltd., www.pvpubs.com REGIONAL LEVEL SEVENTIAL ASSOCIATED ASSOCIATED SA. Gailieo Instruments, Inc., www.earthsurface.com GTZ (German Agency for Technical Cooperation www.gtz.de Orbits Engineering Firm www.orbitseng.com/ REIDIN Reidin.com, www.reidin.com SEPRET (Société des Etudes de Projets et Réa sation des Travaux, S.A.R.L.), www.sepret.com OTHER SPONSORSHIP: Den danske Land-	BASIC LEVEL	
GEOEXPERT, www.geoexpert.asso.fr GeoInformatics, GeoInformatics, www.geoinformatics.com GIS Development Pvt. Ltd., www.gisdevelopment.net Hansa Luttbild Washer Group Hansa Luttbild Sensorik und Photogrammetrie GmbH, www.hansaluftbild.de Institut Cartogràfic de Catalunya, www.icc.es International Land Systems (ILS), Inc., www.landsystems.com LKN Earth Research & Consulting, www.lknconsultants.com P.V. Publications Ltd., www.pvpubs.com REGIONAL LEVEL Associated Surveyors (Pvt.) Ltd Cameroon Engineering S.A. Galileo Instruments, Inc., www.earthsurface.com GTZ (German Agency for Technical Cooperation www.gtz.de Orbits Engineering Firm www.orbitseng.com/ Reidin.com, www.reidin.com SEPRET (Société des Etudes de Projets et Réasation des Travaux, S.A.R.L.), www.sepret.com OTHER SPONSORSHIP: Den danske Land-		www.derinsu.com
GeoInformatics, www.geoinformatics.com GIS Development Pvt. Ltd., www.gisdevelopment.net Hansa Luftbild Williams Luftbild Sensorik und Photogrammetrie GmbH, www.hansaluftbild.de Institut Cartogràfic de Catalunya, www.icc.es International Land Systems (ILS), Inc., www.landsystems.com LKN Earth Research & Consulting, www.lknconsultants.com P.V. Publications Ltd., www.pvpubs.com REGIONAL LEVEL Associated Surveyors (Pvt.) Ltd Cameroon Engineering S.A. Galileo Instruments, Inc., www.earthsurface.com GTZ (German Agency for Technical Cooperation www.gtz.de Orbits Engineering Firm www.orbitseng.com/ Reidin.com, www.reidin.com SEPRET (Société des Etudes de Projets et Réa sation des Travaux, S.A.R.L.), www.sepret.com OTHER SPONSORSHIP: Den danske Land-	GEO:connexion	
GIS Development Pvt. Ltd., www.gisdevelopment.net Hansa Luftbild Sensorik und Photogrammetrie GmbH, www.hansaluftbild.de Institut Cartogràfic de Catalunya, www.icc.es International Land Systems (ILS), Inc., www.landsystems.com LKN Earth Research & Consulting, www.lknconsultants.com P.V. Publications Ltd., www.pvpubs.com REGIONAL LEVEL Associated Surveyors (Pvt.) Ltd Cameroon Engineering S.A. Galileo Instruments, Inc., www.earthsurface.com GTZ (German Agency for Technical Cooperation www.gtz.de Orbits Engineering Firm www.orbitseng.com/ Reidin.com, www.reidin.com SEPRET (Société des Etudes de Projets et Réa sation des Travaux, S.A.R.L.), www.sepret.com OTHER SPONSORSHIP: Den danske Land-		
www.gisdevelopment.net Hansa Luftbild Sensorik und Photogrammetrie GmbH, www.hansaluftbild.de Institut Cartogràfic de Catalunya, www.icc.es International Land Systems (ILS), Inc., www.landsystems.com LKN Earth Research & Consulting, www.lknconsultants.com P.V. Publications Ltd., www.pvpubs.com REGIONAL LEVEL SERVEYORS PULLED Associated Surveyors (Pvt.) Ltd Cameroon Engineering S.A. Galileo Instruments, Inc., www.earthsurface.com GTZ (German Agency for Technical Cooperation www.gtz.de Orbits Engineering Firm www.orbitseng.com/ Reidin.com, www.reidin.com SEPRET (Société des Etudes de Projets et Réa sation des Travaux, S.A.R.L.), www.sepret.com OTHER SPONSORSHIP: Den danske Land-	Magazine for Surreying, Mapping & GS Professionals	·
GmbH, www.hansaluftbild.de Institut Cartogràfic de Catalunya, www.icc.es International Land Systems (ILS), Inc., www.landsystems.com LKN Earth Research & Consulting, www.lknconsultants.com P.V. Publications Ltd., www.pvpubs.com REGIONAL LEVEL Associated Surveyors (Pvt.) Ltd Cameroon Engineering S.A. Galileo Instruments, Inc., www.earthsurface.com GTZ (German Agency for Technical Cooperation www.gtz.de Orbits Engineering Firm www.orbitseng.com/ Reidin.com, www.reidin.com SEPRET (Société des Etudes de Projets et Réa sation des Travaux, S.A.R.L.), www.sepret.com OTHER SPONSORSHIP: Den danske Land-	BREAMEN	www.gisdevelopment.net
International Land Systems (ILS), Inc., www.landsystems.com LKN Earth Research & Consulting, www.lknconsultants.com P.V. Publications Ltd., www.pvpubs.com REGIONAL LEVEL SERVEYORS [PVT] TO Associated Surveyors (Pvt.) Ltd Cameroon Engineering S.A. Galileo Instruments, Inc., www.earthsurface.com GTZ (German Agency for Technical Cooperation www.gtz.de Orbits Engineering Firm www.orbitseng.com/ Reidin.com, www.reidin.com SEPRET (Société des Etudes de Projets et Réa sation des Travaux, S.A.R.L.), www.sepret.com OTHER SPONSORSHIP: Den danske Land-	Hansa Luftbild German Ar Surveys	
www.landsystems.com LKN Earth Research & Consulting, www.lknconsultants.com P.V. Publications Ltd., www.pvpubs.com REGIONAL LEVEL Associated Surveyors (Pvt.) Ltd Cameroon Engineering S.A. Galileo Instruments, Inc., www.earthsurface.com GTZ (German Agency for Technical Cooperation www.gtz.de Orbits Engineering Firm www.orbitseng.com/ Reidin.com, www.reidin.com SEPRET (Société des Etudes de Projets et Réa sation des Travaux, S.A.R.L.), www.sepret.com OTHER SPONSORSHIP: Den danske Land-		7 .
www.lknconsultants.com P.V. Publications Ltd., www.pvpubs.com REGIONAL LEVEL Associated Surveyors (Pvt.) Ltd Cameroon Engineering S.A. Galileo Instruments, Inc., www.earthsurface.com GTZ (German Agency for Technical Cooperation www.gtz.de Orbits Engineering Firm www.orbitseng.com/ Reidin.com, www.reidin.com SEPRET (Société des Etudes de Projets et Réa sation des Travaux, S.A.R.L.), www.sepret.com OTHER SPONSORSHIP: Den danske Land-	<u> </u>	www.landsystems.com
P.V. Publications Ltd., www.pvpubs.com REGIONAL LEVEL Associated Surveyors (Pvt.) Ltd Cameroon Engineering S.A. Galileo Instruments, Inc., www.earthsurface.com GTZ (German Agency for Technical Cooperation www.gtz.de Orbits Engineering Firm www.orbitseng.com/ Reidin.com, www.reidin.com SEPRET (Société des Etudes de Projets et Réa sation des Travaux, S.A.R.L.), www.sepret.com OTHER SPONSORSHIP: Den danske Land-	EARTH RESEARCH & CONSULTING	
Associated Surveyors (Pvt.) Ltd Cameroon Engineering S.A. Galileo Instruments, Inc., www.earthsurface.com GTZ (German Agency for Technical Cooperation www.gtz.de Orbits Engineering Firm www.orbitseng.com/ Reidin.com, www.reidin.com SEPRET (Société des Etudes de Projets et Réa sation des Travaux, S.A.R.L.), www.sepret.com OTHER SPONSORSHIP: Den danske Land-	Geomatics World published by	P.V. Publications Ltd., www.pvpubs.com
Cameroon Engineering S.A. Galileo Instruments, Inc., www.earthsurface.com GTZ (German Agency for Technical Cooperation www.gtz.de Orbits Engineering Firm www.orbitseng.com/ Reidin.com, www.reidin.com SEPRET (Société des Etudes de Projets et Réa sation des Travaux, S.A.R.L.), www.sepret.com OTHER SPONSORSHIP: Den danske Land-		
Galileo Instruments, Inc., www.earthsurface.com GTZ (German Agency for Technical Cooperation www.gtz.de Orbits Engineering Firm www.orbitseng.com/ Reidin.com, www.reidin.com SEPRET (Société des Etudes de Projets et Réa sation des Travaux, S.A.R.L.), www.sepret.com OTHER SPONSORSHIP: Den danske Land-	SURVEYORS IPVT LTD.	·
www.earthsurface.com GTZ (German Agency for Technical Cooperation www.gtz.de Orbits Engineering Firm www.orbitseng.com/ Reidin.com, www.reidin.com SEPRET (Société des Etudes de Projets et Réa sation des Travaux, S.A.R.L.), www.sepret.com OTHER SPONSORSHIP: Den danske Land-	2.12	
www.gtz.de Orbits Engineering Firm www.orbitseng.com/ Reidin.com, www.reidin.com SEPRET (Société des Etudes de Projets et Réa sation des Travaux, S.A.R.L.), www.sepret.com OTHER SPONSORSHIP: Den danske Land-	unstruments	www.earthsurface.com
www.orbitseng.com/ Reidin.com, www.reidin.com SEPRET (Société des Etudes de Projets et Réa sation des Travaux, S.A.R.L.), www.sepret.com OTHER SPONSORSHIP: Den danske Land-	9 (2)	www.gtz.de
www.reidin.com SEPRET (Société des Etudes de Projets et Réa sation des Travaux, S.A.R.L.), www.sepret.com OTHER SPONSORSHIP: Den danske Land-	CELTS AND	www.orbitseng.com/
sation des Travaux, S.A.R.L.), www.sepret.com OTHER SPONSORSHIP: Den danske Land-	REIDIN	www.reidin.com
	I THEN THE	SEPRET (Société des Etudes de Projets et Réalisation des Travaux, S.A.R.L.), www.sepret.com
		OTHER SPONSORSHIP: Den danske Landinspektørforening (DdL), http://ida.dk/sites/ddl/

President

Prof. Stig Enemark **Aalborg University** Department of Development and Planning Fibigerstraede 11 DK-9220 Aalborg DENMARK Tel. + 45 99 40 83 44

Fax + 45 98 15 65 41 E-mail: enemark@land.aau.dk



Members of FIG Council 2009-2010 at the first Council meeting in the FIG Office in February 2009: Vice President Teo CheeHai (Malaysia, left), ACCO Representative Dr. Chryssy Potsiou (Greece). President Prof. Stig Enemark (Denmark), Vice President lain Greenway (United Kingdom) and Vice President Matt Higgins (Australia). Vice President Dr. Dalal S. Alnaggar (Egypt) was not able to attend this meeting.

Vice Presidents

Dr. Dalal S. Alnaggar Chairman Regional Center for Training and Water Studies (RCTWS) 6 October City St. No. 1, Fourth Industrial Zone P.O. Box 58 Zip code 12566 **EGYPT**

E-mail: dalnagar@trainingcenter-eg.com

Mr. Iain Greenway 26 Ballycrochan Avenue Bangor BT19 7LA UNITED KINGDOM Tel. + 44 28 9025 2253 Fax + 44 28 9025 2113 E-mail iain.greenway@btinternet.com Mr. Matt Higgins Manager Geodesy and Positioning Department of Environment and Resource Management Locked Bag 40 Coorparoo DC Qld 4151 **AUSTRALIA** Tel. + 61 7 3896 3754 Fax + 61 7 3896 3697

E-mail: matt.higgins@nrw.qld.gov.au

Mr. Teo CheeHai Association of Authorised Land Surveyors National Technical University Campus c/o Geometra Surveys Sdn Bhd 7 (Ground Floor) Jalan Industri PBP 3 Taman Industri Pusat Bandar Puchong 47100 Puchong, Selangor Darul Ehsan

MALAYSIA Tel. + 60 3 8068 6188 Fax + 60 3 8068 6199 E-mail: chteo.surveyor@gmail.com

ACCO Representative

Dr Chryssy A Potsiou Lecturer School for Rural and Surveying Engineering National Technical University of Athens 9 Iroon Polytechniou st. 15780 Zografos GRFFCF Tel. + 30 210 7722688

Fax + 30 210 7722677 E-mail: chryssyp@survey.ntua.gr



FIG Office

International Federation of Surveyors Kalvebod Brygge 31-33 DK-1780 Copenhagen V DENMARK

Tel. +45 3886 1081 Fax +45 3886 0252 E-mail: fig@fig.net Web site: www.fig.net Mr. John Neel, General Manager E-mail: john.neel@fig.net Tel. + 45 3318 5504 (direct)

Mr. Markku Villikka, FIG Director, E-mail: markku.villikka@fig.net, Tel. + 358 44 357 0911 (direct)



Yaacoub Saade (Comm. 1, on the left), Belá Markus (Comm. 2), Chryssy Potsiou (Comm. 3), Andrew Leyzack (Comm. 4), Rudolf Staiger (Comm. 5), Alojz Kopacik (Comm. 6), András Osskó (Comm. 7), Simon Adcock (Comm. 8 – 2006–2007), Kauko Viitanen (Comm. 9) and Andrew Morley (Comm. 10) at the FIG Congress in Munich, October 2006. Diane Dumashie has been appointed to chair Commission 8 after the picture has been taken.

Commission 1 - Professional Practice

Chair: Mr. Yaacoub Saade (Lebanon)
Perception of surveying profession; professional practice, legal aspects and organisational structures; standards and certification; code of ethics and applications; under-represented groups in surveying; students and young surveyors; information technology management and professional practice; project management, quality and best practice.

Commission 2 - Professional Education

Chair: Professor **Bela Markus** (Hungary)
Curriculum development; learning and teaching methods and technologies; educational management and marketing; continuing professional development; networking in education and training.

Commission 3 – Spatial Information Management

Chair: Dr. Chryssy Potsiou (Greece)
Management of spatial information about land, property and marine data; spatial data infrastructure – data collection, analysis, visualisation, standardisation, dissemination, and support of good governance; knowledge management for SIM; business models, public-private-partnerships, professional practice and administration.

Commission 4 – HydrographyChair: Mr. **Andrew Leyzack** (Canada)

Hydrographic surveying; hydrographic education, training and CPD; marine environment and coastal zone management; data processing and

management; nautical charting and bathymetric maps – analogue and digital, including electronic navigational charts.

Commission 5 – Positioning and Measurement

Chair: Professor **Rudolf Staiger** (Germany)
The science of measurement including instrumentation, methodology and guidelines; the acquisition of accurate and reliable survey data related to the position, size and shape of natural and artificial features of the earth and its environment and including variation with time.

Commission 6 – Engineering Surveys

Chair: Professor **Alojz Kopacik** (Slovakia) Acquisition, processing and management of topometric data; quality control and validation for civil engineering constructions and manufacturing of large objects; modern concepts for setting-out and machine guidance; deformation monitoring systems; automatic measuring systems, multi-sensor measuring systems; terrestrial laser systems.

Commission 7 – Cadastre and Land Management

Chair: Mr. András Osskó (Hungary)

Cadastre, land administration and land management; development of pro poor land management and land administration; development of sustainable land administration as infrastructure for sustainable development to underpin economic growth; applications of innovative and advanced technology in cadastre and land

administration; promoting the role of surveyors in land administration matters to the public and stakeholders.

Commission 8 – Spatial Planning and Development

Chair: Dr. **Diane Dumashie** (United Kingdom) Regional and local structure planning; urban and rural land use planning and implementation; planning policies and environmental management for sustainable development; re-engineering of mega cities; public-private partnerships; informal settlement issues in spatial development, planning and governance.

Commission 9 – Valuation and the Management of Real Estate

Chair: Professor **Kauko Viitanen** (Finland) Valuation; investment in real estate and investment planning; real estate investment vehicles; real estate, development finance and land use feasibility planning; real estate economics and markets and market analyses; management of property and property systems; management of public sector property.

Commission 10 – Construction Economics and Management

Chair: Mr. Andrew Morley (United Kingdom)
Construction economics, including quantity surveying, building surveying, cost engineering and management, estimating and tendering; commercial management including procurement, risk management and contracts; project and programme management including planning and scheduling.

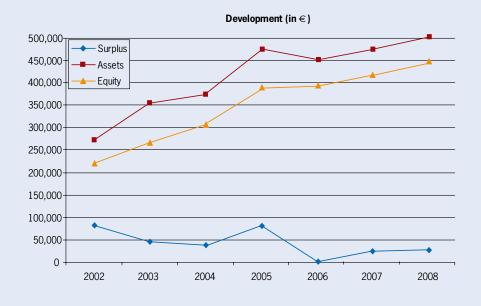
Income and Expenditure Account 2004–2008

INCOME	Result 2008 *) Euro	Result 2007 Euro	Result 2006 Euro	Result 2005 Euro	Result 2004 Euro		
Subscriptions	Subscriptions						
Member associations	275,757	251,432	251,432	230,779	218,683		
Affiliates	15,385	12,097	8,646	5,981	4,683		
Corporate members	108,794	104,312	89,713	81,156	74,799		
Academic members	17,463	17,408	16,152	15,086	12,979		
Total	417,399	391,342	365,943	333,002	311,144		
Other income							
Sale of publications	1,643	0	143	50	35		
Financial income	13,442	15,458	8,911	8,944	8,038		
Projects	70,139	39,961	52,181	83,062	47,733		
Various	151	0	14	798	7,622		
Total Income	502,774	446,759	427,192	425,856	374,572		

EXPENDITURE					
Administration, FIG Office and Council	166,133	119,540	111,946	95,740	98,309
Council meetings	32,092	44,425	60,232	31,262	23,270
FIG meetings	43,081	48,758	53,609	43,326	56,639
Member support	49,087	61,062	51,585	55,799	32,469
Commission activities	52,787	64,759	64,306	35,535	43,238
Promotion	66,299	35,421	36,315	30,666	28,483
Projects	65,265	46,750	44,344	50,117	53,107
Total expenditure	474,745	420,714	422,337	342,445	335,515
Surplus of the year	28,029	26,045	4,855	83,411	39,057

^{*)} The accounts for 2008 will be finally adopted by the General Assembly in May 2009.

FIG balances 2002–2008



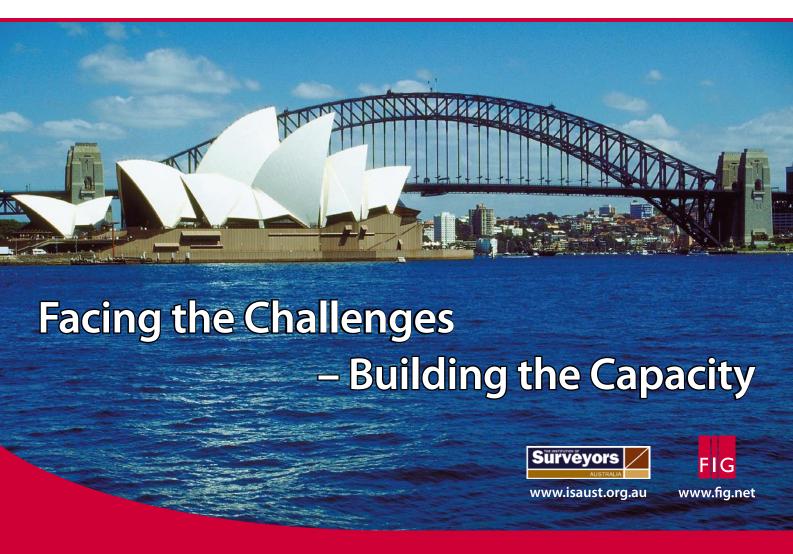


lain Greenway, Vice President in charge of finances.

The XXIV FIG International Congress 2010



11-16 April 2010 Sydney Convention & Exhibition Centre Sydney, Australia



Register your interest now at www.fig2010.com

FIG Annual Review 2008 • ISSN 1018-6522 ISBN-97887-90907-74-7 • Published by the International Federation of Surveyors FIG Office, Kalvebod Brygge 31–33, DK-1780 Copenhagen V, DENMARK, tel. +45 3886 1081, fax +45 3886 0252, email fig@fig.net, www.fig.net

FIG PLATINUM CORPORATE MEMBERS









